

Bryant Planning Commission Meeting

Monday, September 10th, 2018 6:00 p.m. Boswell Municipal Complex-City Hall Courtroom

Agenda

CALL TO ORDER

- · Chairman to call the meeting to order.
- Secretary calls roll

APPROVAL OF MINUTES

Minutes

Approval of Minutes from August 13, 2018 Meeting

Documents:

Bryant Planning Commission Meeting 8-13-18.pdf

ANNOUNCEMENTS

DRC REPORT

Time Square

Hope - Requesting Site Plan Approval - Approved

Documents:

18-0222 Times Square Parking Lot Exhibit-JS_R3-C-1.0 SITE PLAN.pdf

Parkway Elementary Sign

Ace Signs of Arkansas - Requesting Sign Permit Application Approval - Approved

Documents:

0084-APP-001.pdf

. Comfort Inn And Suites

Requesting Sign Permit Application Approval - Approved

Documents:

0082-APP-001.pdf

. Pikewood Subdivision Lot 56 And 57

Jeff Porter - Requesting Conditional Use Permits for Duplex - Recommending

Approval

DIRECTOR'S REPORT

Truett Smith - Director of Planning and Community Development

PUBLIC HEARING

Pikewood Subdivision Lot 56 And 57

Jeff Porter - Requesting Conditional Use Permits for Duplex

Documents:

0080-PLN-01.pdf 0081-PLN-01.pdf

NEW BUSINESS

Bryant Parks Administration And Maintenance Building

Requesting Approval For Non-Standard Building

ADJOURNMENT



Bryant Planning Commission Meeting

Monday, September 10th, 2018 6:00 p.m. Boswell Municipal Complex-City Hall Courtroom

UNAPPROVED MINUTES FOR 8/13/18 MEETING 3 Pages

CALL TO ORDER:

- Chairman calls meeting to order
- Commissioners Present: Brunt, Burgess, Erwin, Johnson, Mayfield, Penfield, Poe and Statton

APPROVAL OF MINUTES:

Approval of the July 9th, 2018 Planning Commission Minutes.

Action taken: Motion made to approve minutes by Commissioner Penfield and seconded by Commissioner Burgess. Voice vote: 8 yeas and 0 nays.

DRC REPORT

6004 Meridian Drive - Kensington Place

Requesting a Variance - **Recommend Approval**

2625 Springhill Road

Requesting Rezone from C-1 and R-M to C-1 - Recommend Approval

Bryant School District

Requesting Approval of Site Plan Change of Intersection of Hill Farm Road and Mustang Trail - Additional Plans to Come - Approved

Bryant School District

Requesting Approval of Temporary Parking Lot - Approved

Creekside Addition Phase 1

Requesting Approval of Revised Preliminary and Final Plat - **Recommend Approval**

Bishop Park Parking Lot

Vernon Williams - Requesting Site Plan Approval - Approved

7817 Highway 5 North

Laithe Massey/Eric Richardson – Requesting Recommendation for Rezoning from C-1/R-E to C-2 - **Recommend Approval**

Walmart Pick-Up Addition

Requesting approval of site plan - Approved

Greenstone Estates

Requesting Final Plat Approval - Recommend Approval

Bank of The Ozarks Sign Application

Bank of the Ozarks Sign Application - Approved

DIRECTOR'S REPORT

Truett Smith - Director of Planning and Community Development

PUBLIC HEARING

601 North Reynolds Road

Requesting Rezoning from R-E to C-2

Chairman Erwin calls for a roll call vote. 8 yeas and 0 nay.

7817 Highway 5 North

Requesting Recommendation for Rezoning from C-1/R-E to C-2

Chairman Erwin calls for roll call vote. 7 yeas and 0 nay. Commissioner Penfield recused.

Pikewood Subdivision Lots 6, 7, And 8

Requesting rezoning from R-M to C-2

Residences spoke on their fear of additional traffic on Lora Drive.

Chairman Erwin calls for a roll call vote. 8 yeas and 0 nay.

NEW BUSINESS

Creekside Addition Phase 1

Requesting Approval of Revised Preliminary and Final Plat

Chairman Erwin calls for a roll call vote. 8 yeas and 0 nay.

Greenstone Estates

Requesting Final Plat Approval

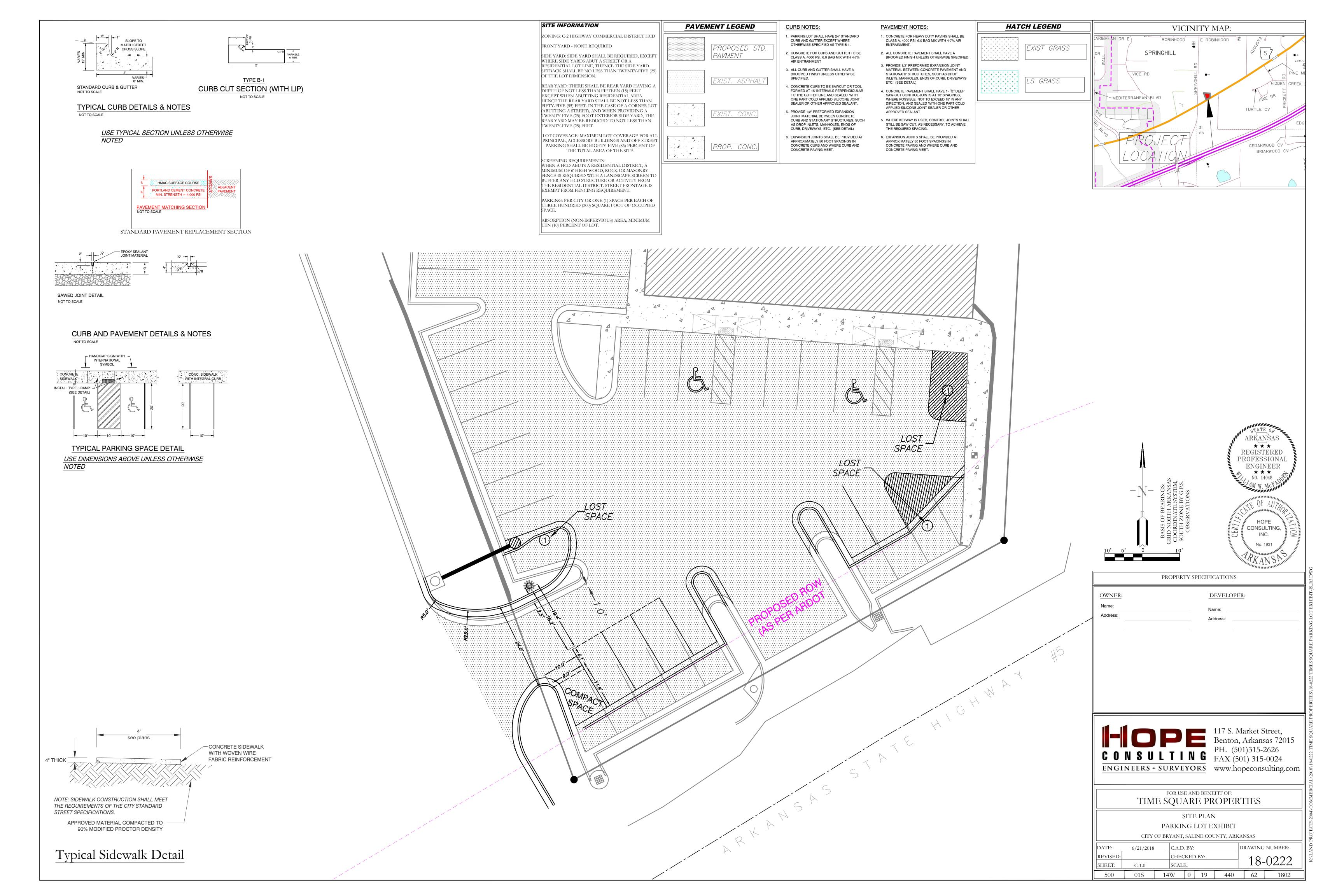
Chairman Erwin calls for a roll call vote. 8 yeas and 0 nay.

ADJOURNMENT

Motion made to adjourn by Commissioner Penfield, and seconded by Commissioner Poe.

Approval for the minutes of the August 13th, 2018 Bryant Planning Commission meeting was approved on September 10th, 2018.

	Date:	2018
Chairman Jim Erwin		
	Date:	2018
Secretary Truett Smith		




312 Roya Lane Bryant, Ar 72022 501-847-6031

SIGN PERMIT APPLICATION

Applicants are advised to read the sign ordinance prior to completing and signing this form. The Sign Ordinance is available at www.cityofbryant.org.

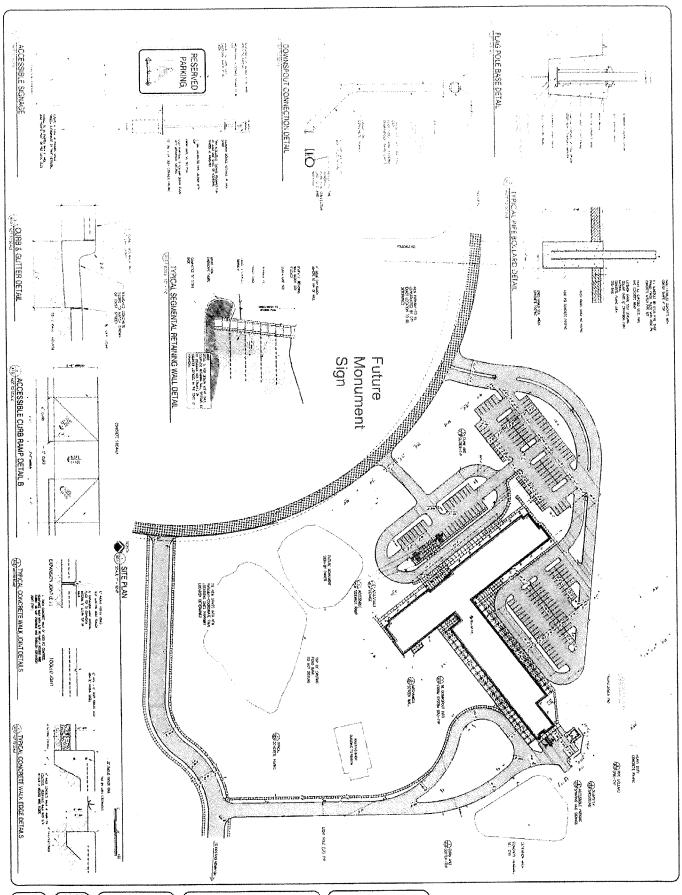
Date: 08. 24. 18	Note: Electrical permits may be
and the second s	Required, Please contact the
	Permits Office at 847-6031 for
	more information.
SIGN CO. OR	more internation.
SIGN OWNER	PROPERTY OWNER
Name ACE SIGMS OF Arkansas	PROPERTY OWNER Name PUY HUAY ELEMENTERY
Address 11935 1-30	Address 5200 Bryant Parkway
City, State, Zip LR, AR, 72209	City, State, Zip Allxander, AR, 7200
Phone 501.562.0900	Phone 501, 453, 5128
Alternate Phone <u>501</u> , H92.82.6 <i>t</i>	Alternate Phone
GENERAL DETAILS PAY TWAY FUM Name of Business FAU BYWAT F Address/Location of sign 5200 BYWAT F	SIGN TYPE Monument Pole Monument
Address/Location of sign_5200 5YNUN+f	MINNAU AK. 72002 Wall
Sign dimensions (height, length, width) 🖁 🗴 💪	Other (type) Total sq. ft. 5550. ++
Zoning Classification	Aggregate Surface Area (total all signs)
Height of sign from lot surface: Bottom $\underline{\mathcal{H}'X}$	3' 12 50. Top 5.4' X8' 43 54. FT
READ CAREFULLY BEFORE SIGNING	
fully comply with all terms of the Sign Ordinance regardless owner of the property and that I am authorized by the proper	thy certify that all information contained within this application is true and ice supersede the Sign Administrator's approval and that all signs must of approval. I fluther certify that the proposed sign is authorized by the try owner to make this application. I understand that no sign may be amply with all Building and Electrical Codes and that it is my
Brandy Elexa 08	.24.18
Applicant's Signature(/) Date	Sign Administrator or Designee, Approval Date



CUSTOMER: Parkway Elementary www.acesigncompany.com

CUSTOMER APPROVAL & DATE:

ARTWORK NOT TO SCALE. All reassurements are approximate and not intended for production purposes. Site Survey may be required before production.









NEW ELEMENTARY SCHOOL BRYANT PUBLIC SCHOOLS Bryant, Arkansas







ELLIOTT * MCMORRAN * VADEN RAGBOALE * WOODWARD * INCORPORATED



PROJECT NUMBER:

DATE:

8/10/2018

PREPARED BY:

SALES REP: Jason Offutt

PROPERTY BRAND/EXTENSION: COMFORT INN & SUITES

PROPERTY CODE: AR090

PROPERY LOCATION: 209 W. Commerce St Bryant, AR 72022

Phone: (800) 224-1366 choice@acesigncompany.com

NEW CONSTRUCTION/EXISTING SIGNAGE


PROPOSED SIGNS:

- CHANNEL LETTERS
- ∅ HI-RISE
- MONUMENT
- DIRECTIONAL

EXISTING SIGNS:

- CHANNEL LETTERS
- HI-RISE
- MID-RISE
- DIRECTIONAL





PROJECT NUMBER:

DATE:

8/10/2018

PREPARED BY:

PROPERTY BRAND/EXTENSION: COMFORT INN & SUITES

On Property Contact & E-Mail Address:

PROPERTY CODE: AR090

Tejas Rohant

gm.AR090@choicehotels.com

PROPERY LOCATION: 209 W. Commerce St

Bryant, AR 72022

Phone: (800) 224-1366 choice@acesigncompany.com

Morument

312 Roya Lane Bryant, Ar 72022 501-847-6031

SIGN PERMIT APPLICATION

Applicants are advised to read the sign ordinance prior to completing and signing this form. The Sign Ordinance is available at www.cityofbryant.org.

Wall Other (type) Total sq. ft. 57/ 54/4 Surface Area (total all signs) Top t all information contained within this application the Sign Administrator's approval and that all sign I further certify that the proposed sign is authorize take this application. I understand that no sign may Building and Electrical Codes and that a is my	is true and is must d by the cibe
Other (type) Total sq. ft. 57 splf Surface Area (total all signs) Top t all information contained within this application the Sign Administrator's approval and that all sign I further certify that the proposed sign is authorize take this application. I understand that no sign may Building and Electrical Codes and that is my	is true and is must d by the cibe
Other (type) Total sq. ft. 54 sq. ff. Surface Area (total all signs) Top tall information contained within this application the Sign Administrator's approval and that all sign I further certify that the proposed sign is authorize take this application. Linderstand that no sign managers are the proposed sign is authorize take this application. Linderstand that no sign managers are the proposed sign is authorized that the sign sign managers.	is true and
Other (type) Fotal sq. ft. 37/5/14 Surface Area (total all signs) Top t all information contained within this application the Sign Administrator's approval and that all sign I further certify that the proposed sign is sufficient.	is true and
Other (type) Fotal sq. ft. 37/ 54/24 Surface Area (total all signs) Top	
Other (type) Total sq. ft. 54 sylf Surface Area (total all signs) Top	
Other (type) Fotal sq. ft. 57/5924 Surface Area (total all signs)	and the state of t
Other (type) Fotal sq. ft. 57/5924 Surface Area (total all signs)	and the state of t
Other (type) Fotal sq. ft. 57/5924 Surface Area (total all signs)	and the state of t
Other (type) Fotal sq. ft. 57/5/p.Lf	
Wall Other (type) Fotal sq. ft. 57/5/plf	and the second s
Wall Other (type)	and the second s
Wall	
Pole X Monum	ient
SIGN TYPE Pole Monum	
	·
Alternate Phone	
Phone	
City, State, Zip	
Address	
BBODEBTY/ OWSER	
more information.	
Note: Electrical permits ma	y be
	PROPERTY OWNER Name Address City, State, Zip



STANDING SIGNAGE

SURVEY INFORMATION

Overall Height: 12'	(total height	of cabinet and struct	ure from grade)		
Pole Circumference: 9"	Wall thickness:	1/4"(Bc	ottom Stage)-provide heigh	nt of each stage	
Pole Circumference	Wall thickness:	(Se	cond Stage if applicable)-	provide height of e	each stage
Pole Circumference	Wall thickness:	(Th	ird Stage if applicable)-pro	ovide height of eac	ch stage
Condition of Pole (Good/Fair/Bad/U	Jnsafe):FAIR	E>	disting Electrical Service	at Pole(yes/no):_	YES
Center to Center:		(If more than 1;	oole)		
Pole Cover: Height: 104 1/2"	Width:5'	Depth	24"	(If Applicable)	
Pole Cover Surface: Color: BLA	ACK Mater	ial: ALUMINUM	Service Access:_		(If Applicable)
Comments on structure condition	: FAIR-EXISTING	RUST			
Foundation Information if available	e DIRECT BURIA	AL			
Cabinet Size: 37 1/2" H	9' v	V 26 1/2"	Depth (Cabinets a	nd Wall Signs)	
Flevation(North/South/Fast/West)	NORTH EAST M	atch Plate Size:	Anchor	Bolt Size	





PROPOSED SIGNAGE

BEFORE PICTURE

RECOMMENDATION COMMENTS:

- Descriptive difference between current and proposed signage.(Example: Number of signs, location, etc.)

REPLACE WITH BRAND APPROVED MONUMENT

- Why is the proposed signs being added and/or removed.
- Describe why a proposed sign is contrary to brand guidelines.(What is the solution & why must it be done?).
- List all CODE RESTRICTIONS.

6'5 1/2"X5'4 7/8"



PROJECT NUMBER:

DATE:

8/10/2018

PREPARED BY:

PROPERTY CODE: AR090

PROPERTY BRAND/EXTENSION:

COMFORT INN & SUITES

Tejas Rohant gm.AR090@choicehotels.com

PROPERY LOCATION:

209 W. Commerce St

Bryant, AR 72022

9' OAH



Phone: (800) 224-1366 choice@acesigncompany.com

SALES REP: Jason Offutt

On Property Contact & E-Mail Address:

312 Roya Lane Bryant, Ar 72022 501-847-6031

SIGN PERMIT APPLICATION

Hi Rise Cabiut using Existing Pul

Applicants are advised to read the sign ordinance prior to completing and signing this form. The Sign Ordinance is available at www.cityofbryant.org.

	•	•	V (3
Date: 8/16/18			Note: Electrical permits may be
	With the State of Sta		Required, Please contact the
			Permits Office at 847-6031 for
SIGN CO. OR			more information.
SIGN OWNER		PROF	PERTY OWNER
Name ace Sigk Compos		Name	
Address // 935 I 30		Addre	\$S
City, State, Zip <u>C'++1R</u> Reck,	AK		State, Zip
Phone 501-562-0100	NOTE IN COMMISSION OF THE PROPERTY.	Phone	
Alternate Phone SD/-492-825	2		ate Phone
GENERAL DETAILS, Name of Business Comfort.	France 3 Sc	u ks	SIGN TYPE X PoleMonument
Address I postion of sing 200 /			Wall
Sign dimensions (height, length, width)	15 15 1X	121 11"	Total sq. ft. 195 532+
Zoning Classification			• • •
deight of sign from lot surface: Bottom _		in to come and syllighter on the first from	Тор
READ CAREFULLY BEFORE SIGNI			
orrect I full y underswind that the terms of the Signally comply with all terms of the Sign Ordinance re	, do hereby certif. Ordmance super-	ly that all informa sede the Sign Adi	ition contained within this application is true and
ally comply with all terms of the Sign Ordinance re- wner of the property and that I am authorized by the			
raced in any public right of way. I understand that I asponsibility to obtain all necessary permiss.	must comply wi	th all Suiding ar	nd Electrical Codes and that it is my
Mandy Roent'	8/10/10	Ó	
opticant i Signature	Date Date	Sign Admini	stratorror Designee, Approval Date



S ANDING SIGNAGE

SURVEY INFORMATION

Overall Height: 99'	(total height of	f cabinet and stru	ucture from grade)	
Pole Circumference: 33"	Wall thickness:	1/2" ((Bottom Stage)-provide height of each stage2	2' 6"
Pole Circumference: 30"	Wall thickness:	1/2" ((Second Stage if applicable)-provide height of ea	ch stage 35'10"
Pole Circumference. 22"	Wall thickness:	1/2" ((Third Stage if applicable)-provide height of each	stage 31'6"
Condition of Pole (Good/Fair/Bad/Un	safe)FAIR		Existing Electrical Service at Pole(yes/no): Y	ES
Center to Center:		(If more than	1 pole)	
Pole Cover: Height:	Width:	Depth:	: (If Applicable)	
			(17.15510)	
Pole Cover Surface: Color:	***************************************	al:		(If Applicable)
Pole Cover Surface: Color:Comments on structure condition:	Materia	ol:		(If Applicable)
-	Materia FAIR-EXISTING R	ol:		(If Applicable)
Comments on structure condition:	Materia FAIR-EXISTING R DIRECT BURIAL	al:RUST		(If Applicable)



BEFORE PICTURE

RECOMMENDATION COMMENTS:

- Descriptive difference between current and proposed signage.(Example: Number of signs, location, etc.)

REPLACE WITH BRAND APPROVED CABINET

- Why is the proposed signs being added and/or removed.

Describe why a proposed sign is contrary to brand guidelines.(What is the solution & why must it be done?)

- List all CODE RESTRICTIONS.



PROPOSED SIGNAGE

15'5 5/8"X12'11 1/2"



PROJECT NUMBER:

DATE:

8/10/2018

PREPARED BY:

PROPERTY CODE: AR090

PROPERTY BRAND/EXTENSION:

COMFORT INN & SUITES

209 W. Commerce St

Bryant, AR 72022

PROPERY LOCATION:



Phone: (800) 224-1366 choice@acesigncompany.com

SALES REP: Jason Offutt

On Property Contact Tejas Rohant & E-Mail Address:

gm.AR090@choicehotels.com

312 Roya Lane Bryant, Ar 72022 501-847-6031

Channel letters

SIGN PERMIT APPLICATION

Applicants are advised to read the sign ordinance prior to completing and signing this form. The Sign Ordinance is available at www.citvofbryant.org.

SIGN CO. OR SIGN OWNER Name / Le Sign Compo Address //935 I 30 City, State, Zip Little Rock		Note: Electrical permits m Required, Please contact t Permits Office at 847-603 more information. PROPERTY OWNER Name Comfact Fun Address 209 W. Comme	he I for
Phone 501-562-0400		Phone	
Alternate Phone 501-492-825	72	Alternate Phone	
GENERAL DETAILS, Name of Business Comfact In	13 Suits		
Address/Location of sign 209 W. Ca	enmence		
Sign dimensions (height, length, width) 7	11 "x 8'6	Oak and the control	36 Ft
Zoning Classification	Aggregate Sc		
Height of sign from lot surface: Bottom			
READ CAREFULLY BEFORE SIGNIN			
correct fittly understand that the terms of the Sign Or fittly comply with all terms of the Sign Ordinance regulation of the property and that I am authorized by the placed in any public right of way I understand that I are responsibility to obtain all necessary permits.	rdless of approval 11	urther certify that the proposed sign is authorities this application. Limiters and that no circums	gas musi
Applicant; Signatury Reval	8/110/18 No	20 Administratorfor Designes , Agortical	de comme management of the particles
F			C215055



SURVEY INFORMATION

Wall Measurements: 11 1/2' (Please measure entire architectural ele	H 18 evation to determin	8' 7" W e available space for replacement	signage)
Letter Height: 30 1/2"	Н 26 1/2"	w 5"	DEPTH
Elevation(North/South/East/West):	EAST		
Building Fascia Type: STUCCO	Wall Co	lor Match_SW.6128 BLONDE	
Building provides adequate access bel	nind wall for electric	cal install?YES	
Mounting Requirements (Wireway, Dire	ct Building Mount,	etc.) DIRECT MOUNT	
Will the building require repairs due to	sign removal or ne	w install? PATCH & PAINT	



BEFORE PICTURE

RECOMMENDATION COMMENTS:

- Descriptive difference between current and proposed signage.(Example. Number of signs, location, etc.)

REPLACE WITH BRAND APPROVED CHANNEL LETTER SET

- Why is the proposed signs being added and/or removed
- Describe why a proposed sign is contrary to brand guidelines. (What is the solution & why must it be done?)
- List all CODE RESTRICTIONS



PROPOSED SIGNAGE

20" CHANNEL LETTER SET



PROJECT NUMBER:

DATE:

8/10/2018

PREPARED BY:

COMFORT INN & SUITES

& E-Mail Address:

PROPERTY BRAND/EXTENSION:

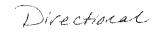
PROPERTY CODE: AR090

PROPERY LOCATION: 209 W. Commerce St Bryant, AR 72022

On Property Contact Tejas Rohant gm.AR090@choicehotels.com

Phone: (800) 224-1366 choice@acesigncompany.com

312 Roya Lane Bryant, Ar 72022 501-847-6031



SIGN PERMIT APPLICATION

Applicants are advised to read the sign ordinance prior to completing and signing this form. The Sign Ordinance is available at www.cityofbryant.org.

Date: _ \$/14/18		Note: Electrical permi Required, Please contr Permits Office at 847- more information.	act the
SIGN CO. OR SIGN OWNER Name LCE SIGN CONYOURY		ERTY OWNER	
Address 11935 I-30		S	
City, State, Zip Little ROCK, AR		tate, Zip	
Phone 501-562-0800			
Alternate Phone 501- 492- \$252		ate Phone	
GENERAL DETAILS Name of Business Comfact In		SIGN TYPE Pole M	
Address/Location of sign 209 W. Co			
Sign dimensions (height, length, width) <u>4' X</u>	1811	Wall Other (type) Total sq. ft. & Sg#	Directional Ex
Zoning Classification	Aggregate Surface Ar		
Height of sign from lot surface: Bottom	ele samua, aa samua, aa ka samua ka samua sa	Тор	Pro-Constitution and Constitution and Co
READ CAREFULLY BEFORE SIGNING Ado her porrect I fully understand that the terms of the Sign Ordinarially comply with all terms of the Sign Ordinance regardles owner of the property and that I am authorized by the proper placed in any public right of way I understand that I must be exponsibility to obtain all necessary permits.	nce supersede the Sign Adn s of approval I further cert city owner to make this appl comply with all Building an	ninistrator's approval and that ify that the proposed sign is as lication. I understand that no s	all signs must ithorized by the ign may be
Applicant's Signature Date	16/18 Sign Adminis	strator(or Designee) Approval	Date



STANDING SIGNAGE

SURVEY INFORMATION

Overall Height: 75 1/2"	(total heigh	ght of cabinet a	ind structure from	grade)		
Pole Circumference: 3" x 3"	_ Wall thickne	ss:1/4"	(Bottom Sta	age)-provide heig	ght of each stage	
Pole Circumference:	Wall thickne	ss:	(Second Sta	age if applicable)-provide height of e	ach stage
Pole Circumference:	_ Wall thickne		(Third Stage	e if applicable)-p	rovide height of each	n stage
Condition of Pole (Good/Fair/Bad/Uns	safe):Fair		Existing E	lectrical Servic	e at Pole(yes/no)	YES
Center to Center.		(If mor	e than 1 pole)			
Pole Cover: Height: 43" \	N idth: 20"	V 432 - 41 - 41 - 41 - 41 - 41 - 41 - 41 - 4	Depth: <u>7 1/4"</u>		_(If Applicable)	
Pole Cover Surface: Color: BLAG	CK Ma	aterial. ALU	MUNUM S	Service Access		(If Applicable)
Comments on structure condition:		NCE OF WEA	R			
Foundation Information if available	DIRECT BU	RIAL				••
Cabinet Size: 32 3/4" H 3	30"	w12"_	D	epth (Cabinets)	and Wall Signs)	
Elevation(North/South/East/West):	NORTH WEST	Match Plate	Size:	Anchor	· Bolt Size	



PROPOSED SIGNAGE

BEFORE PICTURE

RECOMMENDATION COMMENTS:

- Descriptive difference between current and proposed signage.(Example. Number of signs, location, etc.)


REPLACE WITH BRAND APPROVED DIRECTIONAL

Why is the proposed signs being added and/or removed.

- Describe why a proposed sign is contrary to brand guidelines.(What is the solution & why must it be done?)

List all CODE RESTRICTIONS

1'8" x 1'8"



PROJECT NUMBER:

DATE:

8/10/2018

PREPARED BY:

PROPERTY BRAND/EXTENSION: COMFORT INN & SUITES

PROPERTY CODE: AR090

gm.AR090@choicehotels.com

PROPERY LOCATION:

209 W. Commerce St Bryant, AR 72022



Phone: (800) 224-1366 choice@acesigncompany.com

SALES REP: Jason Offutt

On Property Contact Tejas Rohant & E-Mail Address:

