

UTILITY PLAN LEGEND WATER METER WATER VALVE  $\bowtie$ FIRE HYDRANT SANITARY SEWER LINE WATER LINE SEWER MANHOLE SANITARY SEWER CLEANOUT

> BUILDING SETBACKS: FRONT - 25' OR AS SHOWN REAR - 25' OR AS SHOWN SIDE - 15' OR AS SHOWN

EASEMENTS: UTILITY & DRAINAGE (D.E. & U.E.) FRONT - 15' OR AS SHOWN REAR - 10' OR AS SHOWN SIDE - 5' OR AS SHOWN LOT CORNERS: SET 1/2" REBAR WITH CAP



129 North Main Street, Benton, Arkansas 72015 PH. (501)315-2626 FAX (501) 315-0024 www.hopeconsulting.com

FOR USE AND BENEFIT OF:

#### SHANNON NUCKOLS

### SITE PLAN CORNERSTONE

CITY OF BRYANT, SALINE COUNTY, ARKANSAS

DATE:	DATE: 12/21/2022			C.A.D. BY: B.JOHNSON					DRAWING NUMBER:			
REVISED:			CHECKED BY:					20-0673				
SHEET:	HEET:				SCALE: 1"= 100'					20-0073		
500	500 01S			14W	0	16	400	)	62	1762		

S89°26'33"E, A DISTANCE OF 353.66 FEET TO A FOUND IRON PIN AT THE SOUTHEAST CORNER OF LAND DESCRIBED IN INSTRUMENT #2017-006510 FILED IN SALINE COUNTY, ARKANSAS; THENCE ALONG THE SOUTH PROPERTY LINE OF LAND DESCRIBED IN INSTRUMENT #2009-57630 FILED IN SALINE COUNTY, ARKANSAS, S89°23'57"E, A DISTANCE OF 967.93 FEET TO A %" FOUND IRON PIN WITH CAP #128 ON THE WEST PROPERTY LINE OF LANDS OWNED BY RONNY BROADWAY DESCRIBED INSTRUMENT #2020-017777 FILED IN SALINE COUNTY, ARKANSAS; THENCE LEAVING SAID SOUTH LINE ALONG THE WEST LINE OF BROADWAY, S03°06'57"W, A DISTANCE OF 494.53 FEET TO A 5/8" REBAR AND THE NORTH LINE OF LANDS DESCRIBED IN SALINE COUNTY DOCUMENT #2012-36651; THENCE N89°23'43"W, A DISTANCE OF 1313.94 FEET ALONG THE NORTH LINE OF LANDS OWNED BY BALISTERRI, WOOTEN AND VAUGH; THENCE N02°15'55"E, A DISTANCE OF 493.91 FEET TO THE POINT OF BEGINNING, CONTAINING 14.71 ACRES, MORE OR LESS.

A PORTION OF THE PROPERTY DESCRIBED HEREON LIES WITHIN THE 100 YEAR FLOODPLAIN, ACCORDING TO THE FLOOD INSURANCE RATE MAP, PANEL #05125C0225E, DATED: 6/5/2020.

# SITE PLAN.

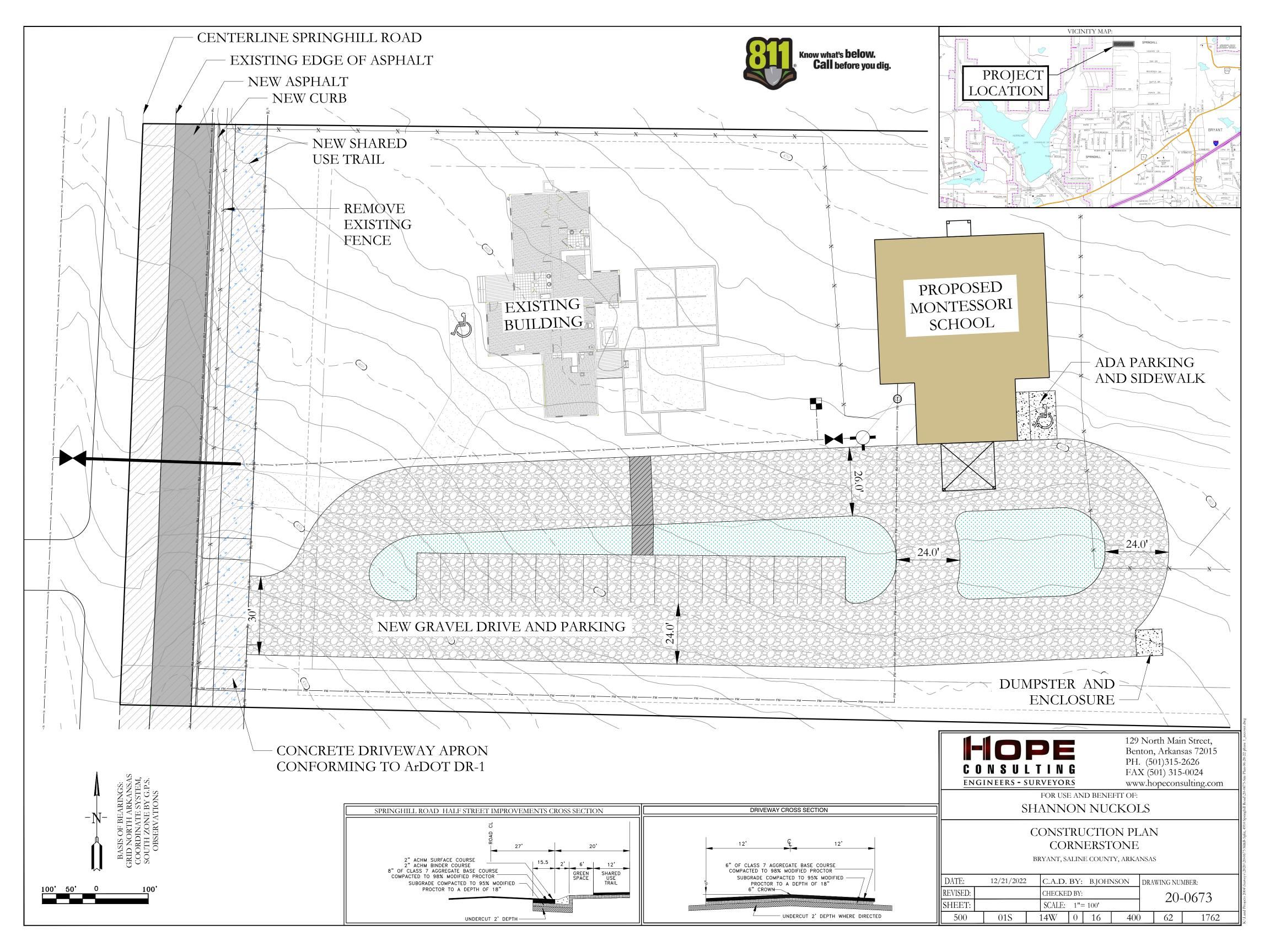
A SUBDIVISION, IN THE CITY OF BRYANT, SALINE COUNTY, ARKANSAS

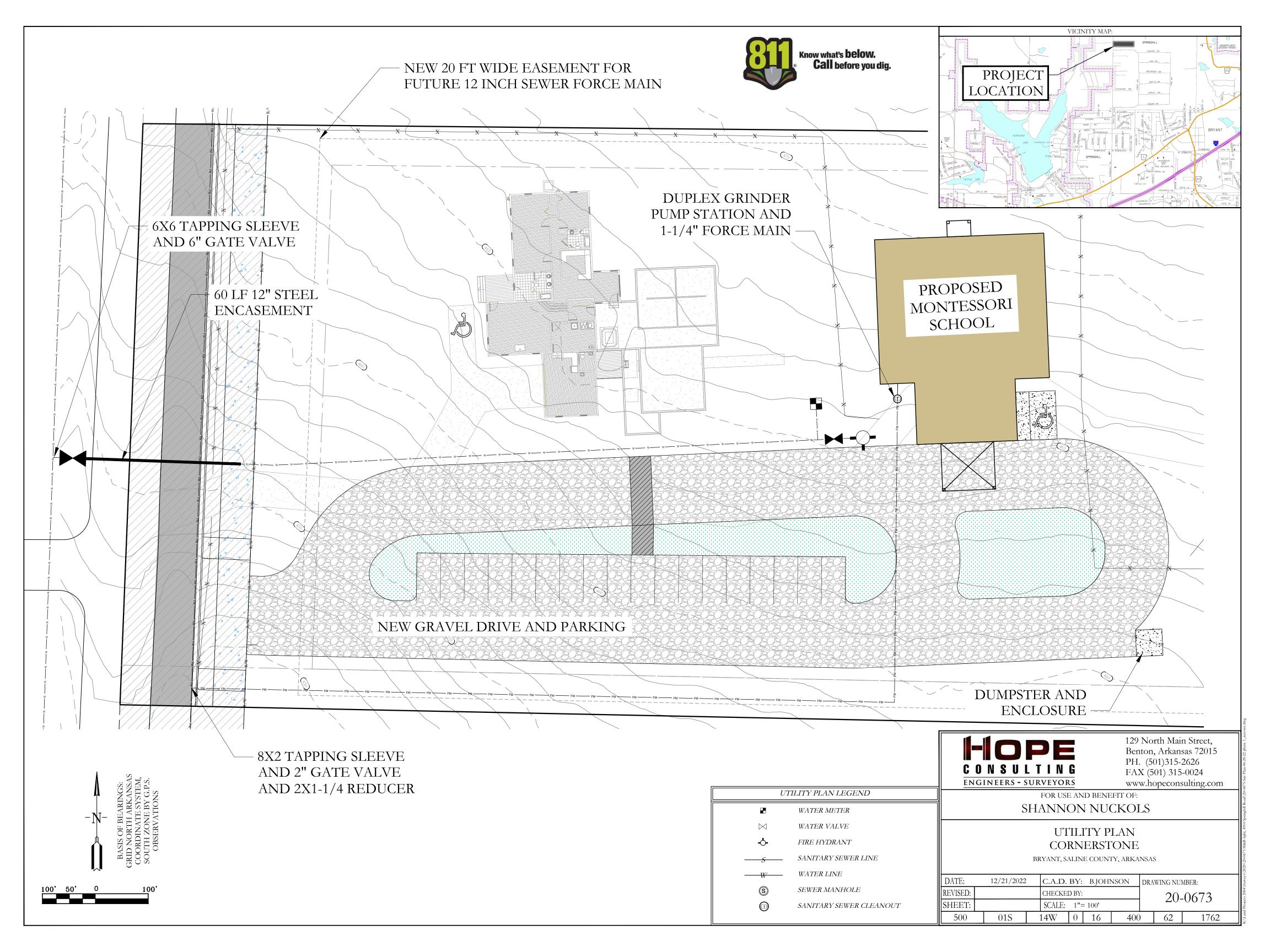


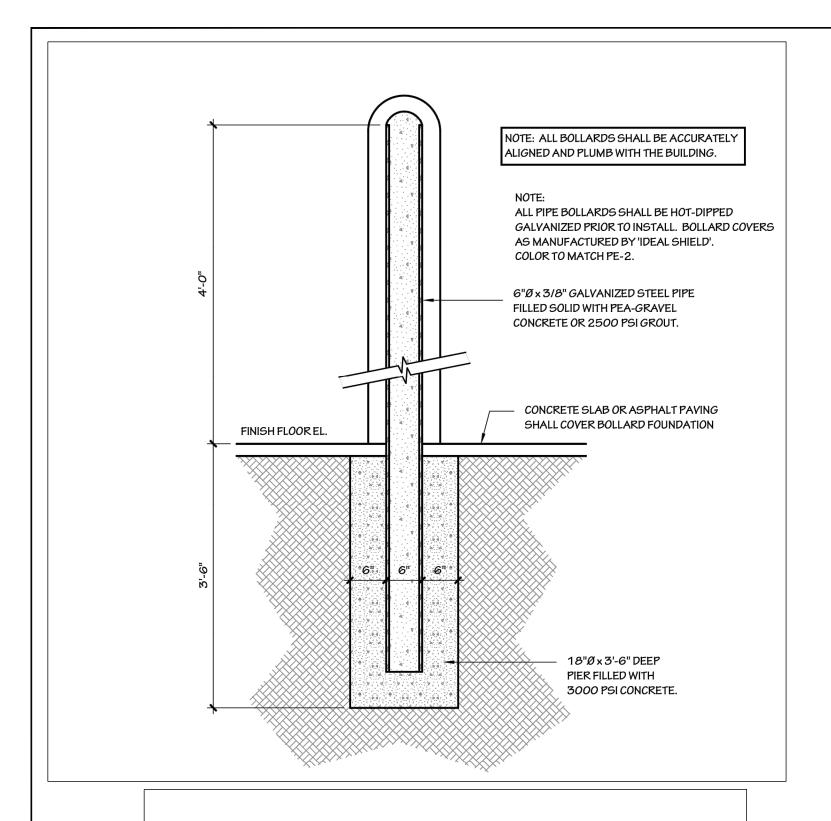
#### LEGEND

- Found Aliquot Corner
- - Found monument
- Set ½" Rebar
- ▲ Computed point (M)- Measured
- (P) Plat/Deed – - Fence

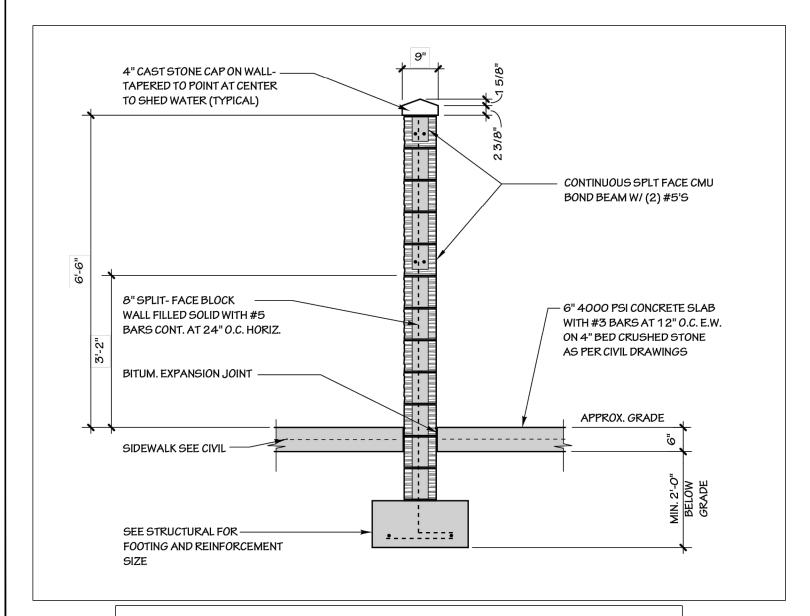
NUCKOLS ESTATES





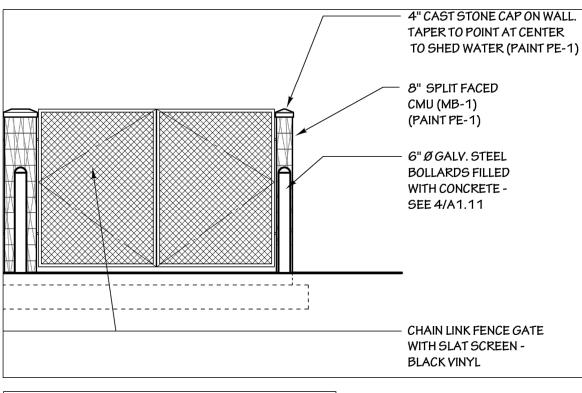


### SECTION DETAILS AT PIPE BOLLARD Scale: 1 1/2" = 1'-0"

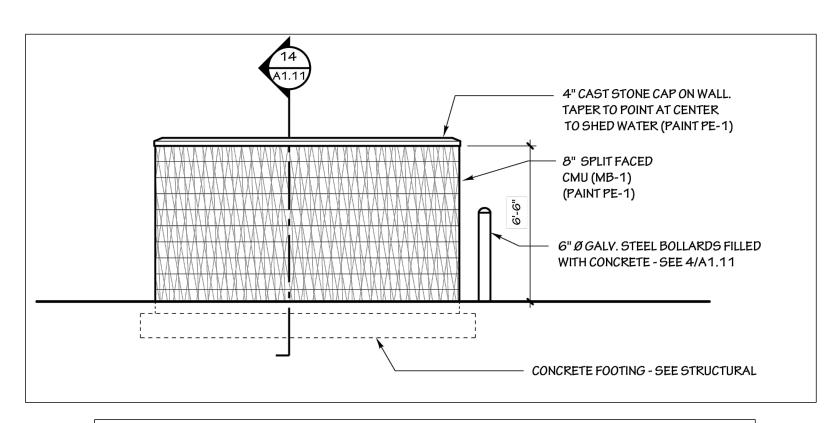


# TRASH ENCLOSURE WALL DETAIL Scale: 1/2" = 1'-0"





### **FRONT ELEVATION** Scale: 1/4" = 1'-0"



# SIDE ELEVATION Scale: 1/4" = 1'-0"



129 North Main Street, Benton, Arkansas 72015 PH. (501)315-2626 FAX (501) 315-0024 www.hopeconsulting.com

FOR USE AND BENEFIT OF:

VICINITY MAP:

**PROJECT** 

LOCATION

## SHANNON NUCKOLS

### DUMPSTER ENCLOSURE DETAILS CORNERSTONE

BRYANT, SALINE COUNTY, ARKANSAS

DATE:	12/21/2022	12/21/2022			B.JOH1	NSON	DRAWING NUMBER:			
REVISED:			CHECKED BY:					20-0673		
SHEET:			SCALE: 1"= 100'					20-0073		
500	01S	1	14W	0	16	400	)	62	1762	

