

Bryant Development and Review Committee Meeting

Boswell Municipal Complex - City Hall Conference Room 210 SW 3rd Street

Date: May 16, 2024 - Time: 9:00 AM

Call to Order

Old Business

New Business

1. A-1 Fireworks - 25612 I-30 - Temporary Business Liscense

Joan Rey - Requesting Approval for TBL for Firework Stand

• 0846-APP-01.pdf

2. 25631 I-30 - Fencing

McDonald Fence - Requesting Approval for New Fencing on Site

• 0866-PLN-01.jpg

3. 2312 Bishop Road - Site Plan Addition

Giron Builders - Requesting Approval for New Building Addition

- · 0861-PLN-02.pdf
- <u>0861-PLN-01.pdf</u>

4. 3927 Springhill Road - Rezoning

Tim Lemons - Requesting Recommendation for Rezoning from R-2 to R-1.S

- <u>0868-APP-01.pdf</u>
- 0868-SRVY-01.pdf
- <u>0868-LTR-01.pdf</u>
- 0868-LGL-01.docx
- 0868-LTR-02.pdf

5. 307 SW 4th Street - Condtional Use Permit

Bill Gray - Requesting Recommendation for Approval of CUP for Additional Square footage of Accessory Structure

· 0865-APP-01.pdf

6. Marketplace II Subdivision Phase 3 - Replat Lots 17-22

GarNat Engineering - Requesting Approval for Replat of Lots 17-22

- 0869-APP-01.pdf
- <u>0869-RPLT-01.pdf</u>
- 0869-LTR-01.pdf

7. Span Office Suites - 2612 Span Way - Site Plan

Hope Consulting - Requesting Site Plan Approval

- 0870-PLN-01.pdf
- <u>0870-LTR-01.pdf</u>

8. Springhill Retail - Commercial Center - Springhill and Highway 5

Phillip Lewis Engineering - Requesting Recommendation for Approval of Site Plan and Commercial Subdivision Plat

- 0871-PLN-01.pdf
- 0871-LTR-01.pdf

Staff Approved

9. Practical Wellness Clinic - 205 Progress Way Ste 100 - Sign Permit

L Graphics - Requesting Sign Permit Approval - Staff Approved

• 92303-SGNAPP-05032024112017.pdf

10. Evie Brooks - 3507 Market Place Ste 100 - Sign Permit

L Graphics - Requesting Sign Permit Approval - Staff Approved

• 092301-SGNAPP-01.pdf

11. Splash Carwash - 107 Bryant Ave - Sign Permit

Arkansas Sign and Neon - Requesting Sign Permit Approval - Staff Approved

• 92304-SGNAPP-01.pdf

12. Empire Vape and Tobacco - 319 Bryant Ave - Sign Permit

Doug Blanford - Requesting Sign Permit Approval - Staff Approved

• EMPIRE VAPE-05032024111613.pdf

Permit Report

Adjournments



SIGN PERMIT APPLICATION

Applicants are advised to read the Sign Ordinance prior to completing and signing this form. The Sign Ordinance is available at www.cityofbryant.com under the Planning and Community Development tab.

Date: 3/12/24	Note: Electrical Permits may be Required, Please contact the Community Development Office for more information.			
Sign Co. or Sign Owner	Property Owner			
Name BRYANT AUTO REPAIR Address 22755 I-30, SUITE B City, State, Zip BRYANT, AR 72022 Phone 501-847-9232 Email Address any contrectionet	Name BRYANT AUTO REPAIR Address 22755 I-30, SUITEB City, State, Zip BRYANT, AR 72022 Phone 501-847-9232 Email Address amy c mttech net			
GENERAL INFORMATION				
Name of Business BRYANT AUTO REPAIR				
Address/Location of sign 22755 I-30, SUITE B, BRYANT, AR 72022				
Zoning Classification				
Diago use following mage to provide details on the				

Please use following page to provide details on the signs requesting approval. Along with information provided on this application, a Site Plan showing placement of sign(s) and any existing sign(s) on the property is required to be submitted. Renderings of the sign(s) showing the correct dimensions is also required to be submitted with the application. A thirty-five dollar (\$35) per sign payment will be collected at the time of permit issuance. According to the Sign Ordinance a fee for and sign variance or special sign permit request shall be one hundred dollars (\$100). Additional documentation may be required by Sign Administrator.

READ CAREFULLY BEFORE SIGNING

I do hereby certify that all information contained within this application is true and correct. I fully understand that the terms of the Sign Ordinance supersede the Sign Administrator's approval and that all signs must fully comply with all terms of the Sign Ordinance regardless of approval. I further certify that the proposed sign is authorized by the owner of the property and that I am authorized by the property owner to make this application. I understand

that no sign may be placed in public right of way. I understand that I must comply with all Building and Electrical Codes and that it is my responsibility to obtain all necessary permits.


Use table below to enter information regarding each sign for approval. Please use each letter to reference each sign rendering.

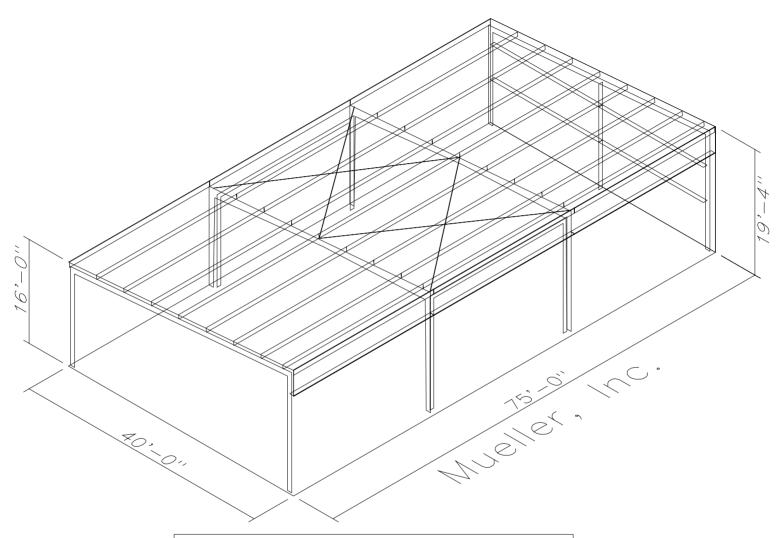
SIGN	Type (Façade, Pole, Monument, other)	Dimensions (Height, Length, Width)	Sqft (Measured in whole as rectangle)	Height of Sign (Measured from lot surface)		Column for Admin Certifying Approval
	FACADE	4'x6'	24'	Top of Sign	Bottom of Sign	
А						*
В					and a distribution of the second	
С					ali de la companya d	
E						
F					and the second s	
G						



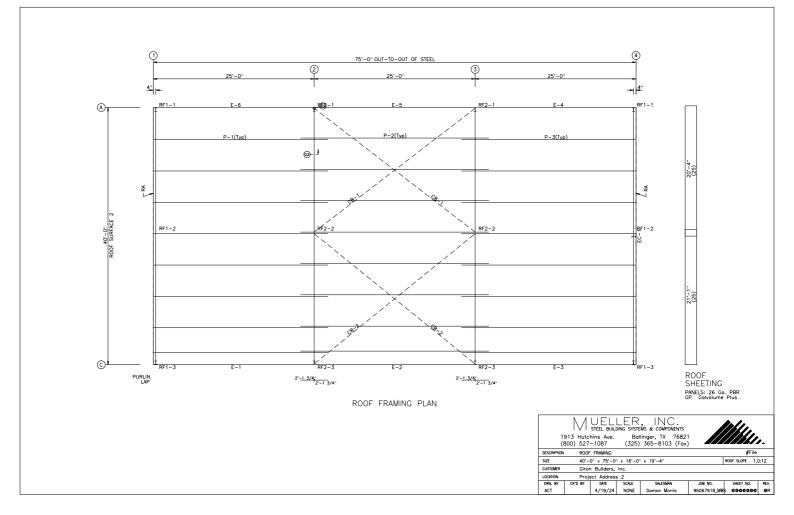
Bryant, AR 72022 22755 I-30 S

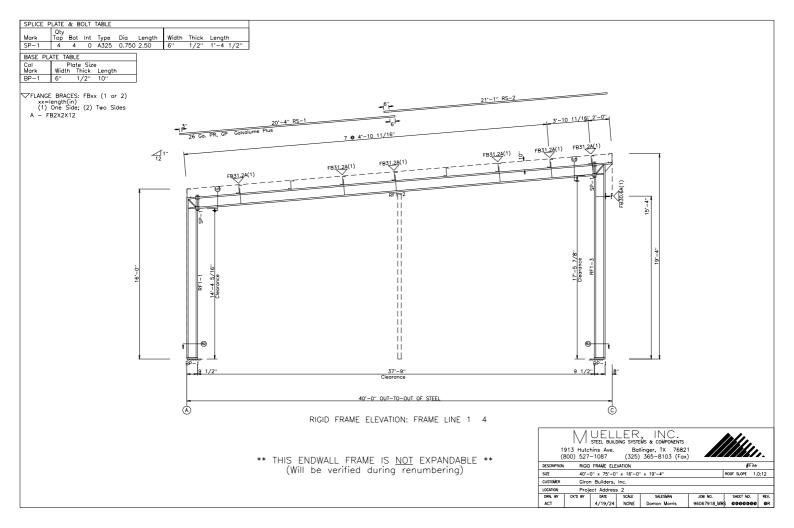
501-847-9232

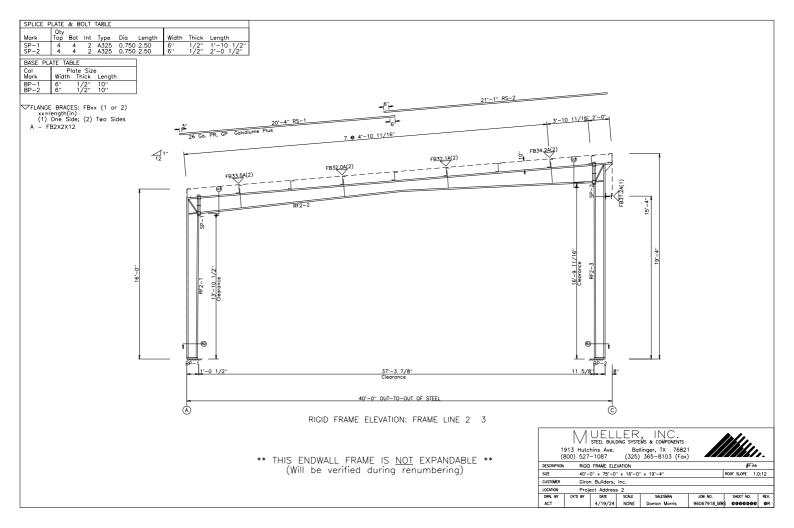


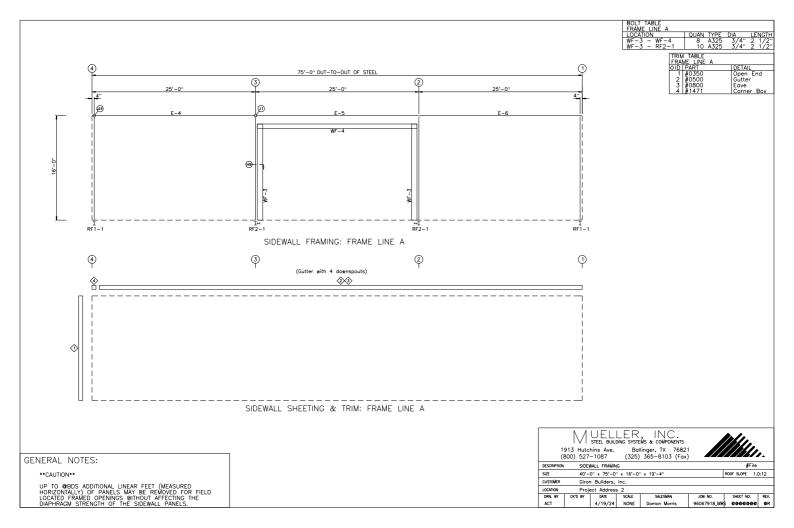


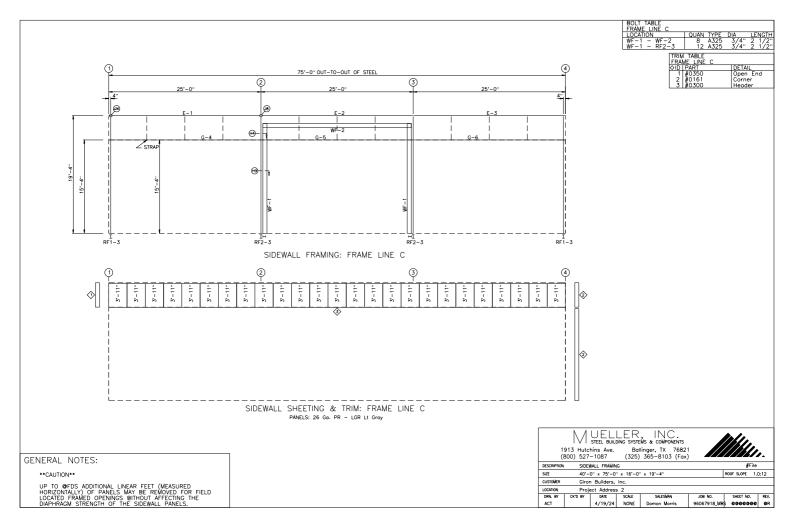
Unless noted, drawings are for conceptual purposes only. Please review for building dimensions and framed openings accuracy. All other aspects such as wall girt and roof purlin spacing, wind bracing locations, etc. may change during engineered design unless noted in the "Special Requirements" section of the contract.



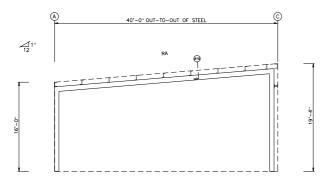




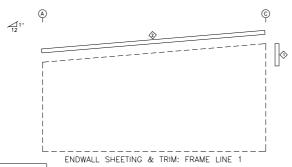




TRIM TABLE FRAME LINE 1	
♦ID PART	DETAIL
1 #0350	Open End
2 #1440	Rake



ENDWALL FRAMING: FRAME LINE 1



GENERAL NOTES:

ROOF SLOPES GREATER THAN 1:12 REQUIRE ENDWALL PANELS BE FIELD CUT TO MATCH ROOF SLOPE.

CAUTION

UP TO @LDS ADDITIONAL LINEAR FEET (MEASURED HORIZONTALLY) OF PANELS MAY BE REMOVED FOR FIELD LOCATED FRAMED OPENINGS WITHOUT AFFECTING THE DIAPHRAGM STRENGTH OF THE ENDWALL PANELS.

ALL ENDWALL COLUMNS AND JAMBS ARE DESIGNED AS "POSTS" AS DEFINED BY OSHA AND ARE NOT INTENDED TO BE CLIMBED ON UNTIL FULLY BRACED.

M UELLER, INC.

1913 Hutchins Ave. Ballinger, TX 76821 (800) 527-1087 (325) 365-8103 (Fax) DESCRIPTION

ENDWALL FRAMING #File 40'-0" x 75'-0" x 16'-0" x 19'-4" ROOF SLOPE 1.0:12

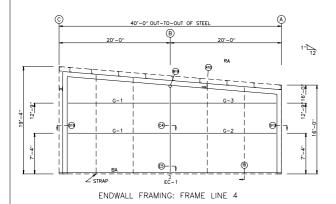
SHEET NO.

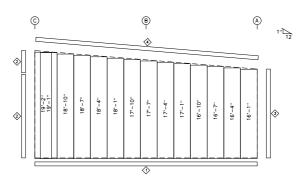
CUSTOMER Giron Builders, Inc. LOCATION Project Address 2 DRN. BY

SIZE

DATE SALESWAN 4/19/24 96067918 MBS @@@@@@@

BOLT TABLE FRAME LINE 4					
LOCATION		DIA LENGTH			
Columns/Raf	2 A325	5/8" 2"			
TRIM TABLE FRAME LINE 4 ◇ID PART DETAIL					
1 2 3 4	#0330 #0161 #0350 #1440	Base Corner Open End Rake			





ENDWALL SHEETING & TRIM: FRAME LINE 4
PANELS: 26 Go. PR - LGR Lt Groy

GENERAL NOTES:

ROOF SLOPES GREATER THAN 1:12 REQUIRE ENDWALL PANELS BE FIELD CUT TO MATCH ROOF SLOPE.

CAUTION

UP TO @RDS ADDITIONAL LINEAR FEET (MEASURED HORIZONTALLY) OF PANELS MAY BE REMOVED FOR FIELD LOCATED FRAMED OPENINGS WITHOUT AFFECTING THE DIAPHRAGM STRENGTH OF THE ENDWALL PANELS.

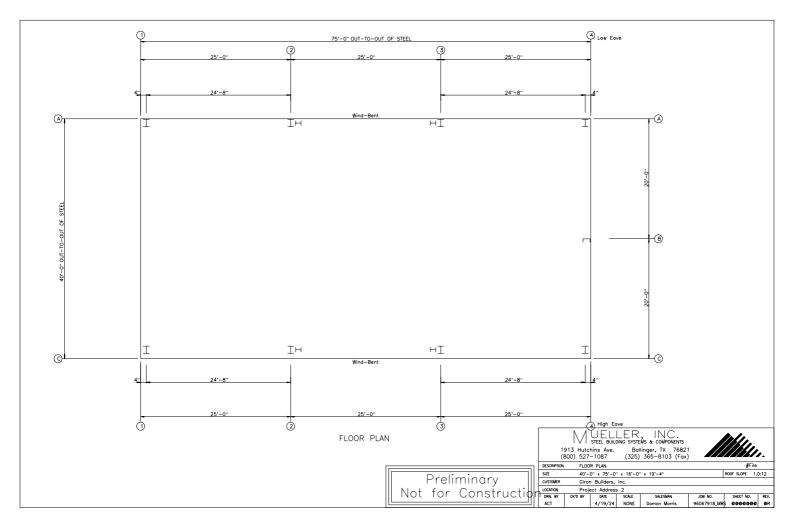
ALL ENDWALL COLUMNS AND JAMBS ARE DESIGNED AS "POSTS" AS DEFINED BY OSHA AND ARE NOT INTENDED TO BE CLIMBED ON UNTIL FULLY BRACED.

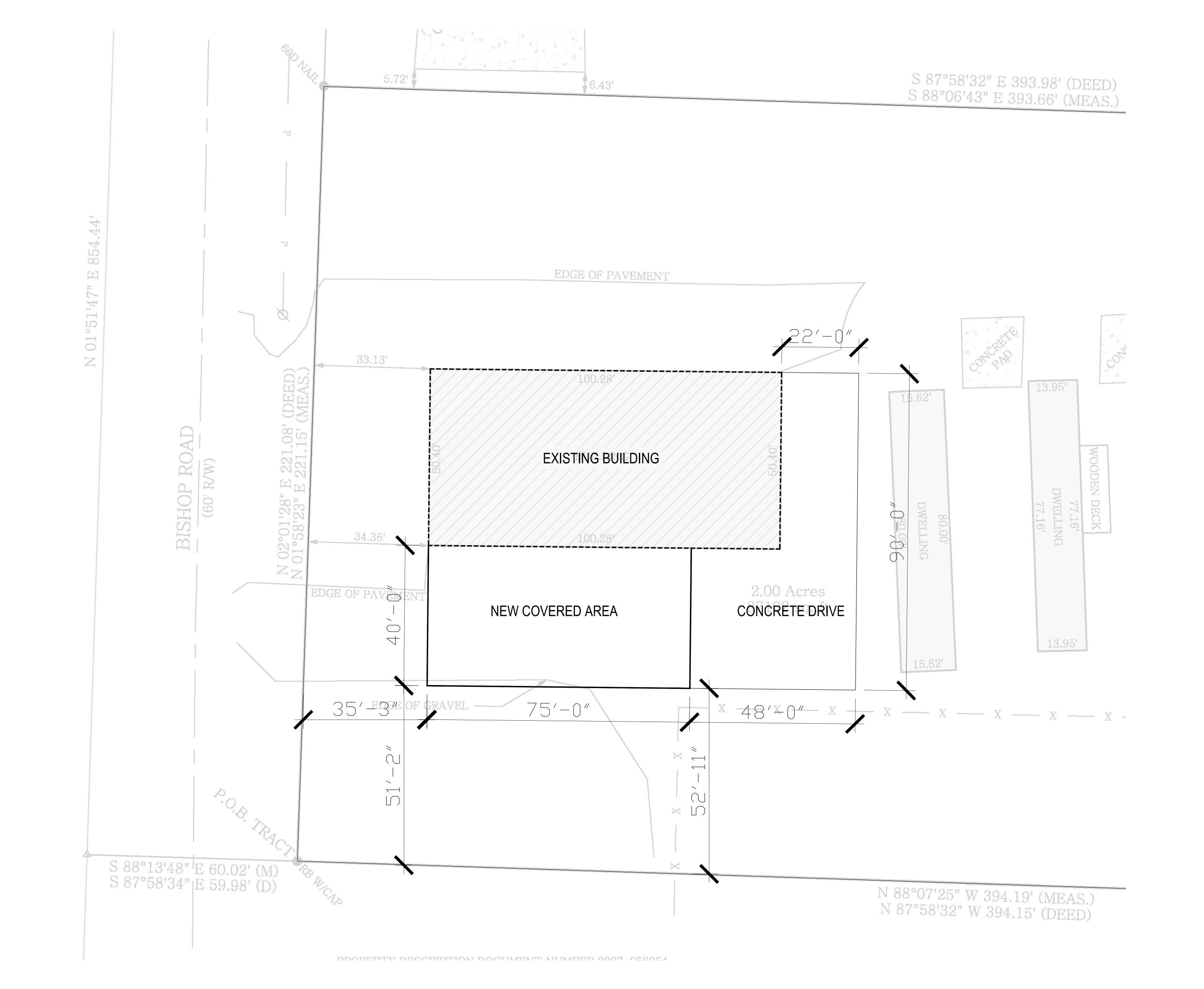




DESCRIPTION	ENDWALL FRAMING	#File
SIZE	40'-0" x 75'-0" x 16'-0" x 19'-4"	ROOF SLOPE 1.0:12
CUSTOMER	Giron Builders, Inc.	

LOCATION	Proje	ect Addres:	s 2				
DRN. BY		DATE	SCALE	SALESMAN	JOB NO.	SHEET NO.	REV.
ACT	1	4/19/24	NONE	Damon Morris	96067918_MB	0000000	@R





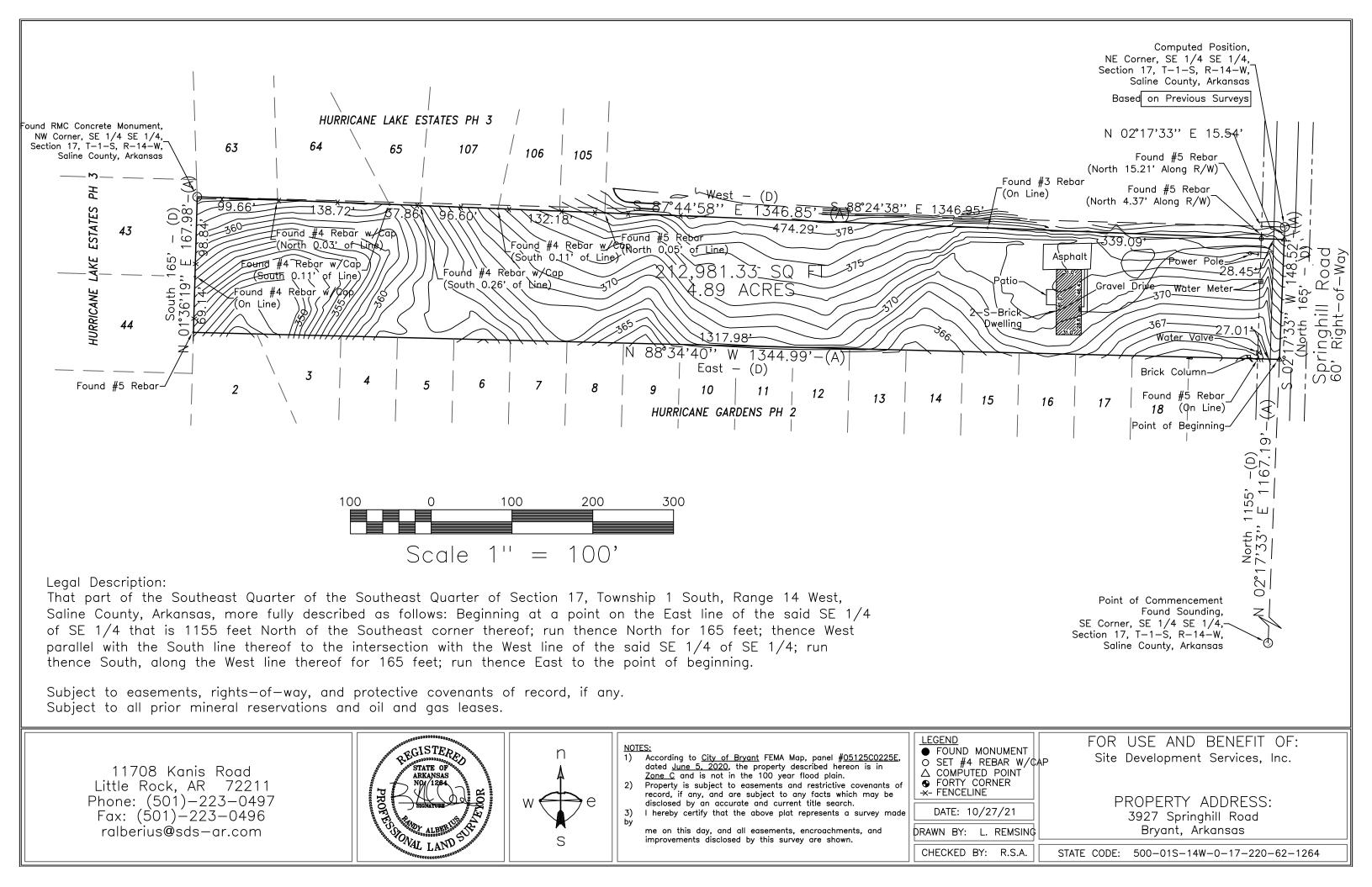


Rezoning Application

Applicants are advised to read the Amendments section of Bryant Zoning Code prior to completing and signing this form. The Zoning Code is available at www.cityofbryant.com under the Planning and Community Development tab.

Date: 5/8/2024	
Applicant or Designee: Tim Lemons, PE Name Lemons Engr. Address Hone (Soi) Gos-7565 Phone (Soi) Gos-7565 P	
Sce attached Application Submission Checklist:	
Letter stating request of zoning change from (Current Zoning) to (Requested Zoning) and to be placed on the Planning Commission Agenda Completed Rezoning Application	
Rezoning Application Fee (\$40 fee for lot and black descriptions or \$125 for acreage or metes and bound descriptions) If someone, other than the owner, will be handling the zoning process, we will require a	

	letter from the owner of said property, giving him or her authority to do so.
	Recent surveyed plat of the property including vicinity map
<u>Additi</u>	onal Requirements:
	below must be completed before the public hearing can occur . Failure to provide notices in the llowing manners shall require delay of the public hearing until notice has been properly made.
	Publication: Public Notice shall be published by the applicant at least one (1) time fifteen (15) days prior to the public hearing at which the rezoning application will be heard. Once published please provide a proof of publication to the Community Development office. (Sample notice attached below)
	Posting of Property: The city shall provide signs to post on the property involved for the fifteen (15) consecutive days leading up to Public hearing. One (1) sign is required for every two hundred (200) feet of street frontage.
	Notification of adjacent landowners: Applicant shall attempt to inform by certified letter, return receipt requested, all owners of land within three hundred (300) feet of any boundary of the subject property of the public hearing. (Sample letter attached below)
	Certified list of property owners, all return receipts, and a copy of the notice shall be provided to the Community Development Department at least five (5) days prior to the public hearing.
Note	that this is not an exhaustive guideline regarding the Conditional Use Permit Process. Additional information is available in the Bryant Zoning Ordinance.
READ	CAREFULLY BEFORE SIGNING
	, do hereby certify that all information contained within this application is correct. I further certify that the owner of the property authorizes this proposed application. I understand that I must with all City Codes that pertain to this project and that it is my responsibility to obtain all necessary permits as needed.





Lemons Engineering Consultants, Inc. 204 West Cherry Street Cabot, Arkansas 72023 (501) 605-7565 arstrep43@gmail.com

May 8, 2024

City of Bryant, Arkansas Community Development 210 SW 3rd Street Bryant, Arkansas 72022

Re: Rezone Request – From R-2 to R-1-S

3927 Springhill Road, Bryant, AR

Parcel #840-11855-000

To Whom It May Concern:

Please accept this letter as a formal request for a Rezone on the subject property located at 3927 Springhill Road, Bryant, AR. We ask that this request be included on the agenda of the June 10, 2024, City of Bryant Planning Commission meeting.

Attached you will find the Rezone Application, Authority Letter from the Owner establishing the Designee, and a recent survey of the property. From inspecting the survey you will find that the shape of the lot is relatively strange. Whereas the parcel contains 4.89 acres, the width of the tract is only 148.52 feet. This unusual shape will cause us to only have one row of lots along a planned road. Due to this limitation, we feel the rezone is justified.

We have included a word document version of the legal description to assist in creating all documents necessary for this rezone to be heard. Please review the enclosed and contact me if additional information is needed.

Sincerely,

Tim Lemons, PE

Springhill HWY 5 Development, LLC 816 E. Oak Street Conway, Arkansas 72032

May 8, 2024

City of Bryant, Arkansas Community Development 210 SW 3rd Street Bryant, Arkansas 72022

Re:

Designee Authority – Proposed Rezone 3927 Springhill Road, Bryant, AR Parcel # 840-11855-000

To Whom It May Concern:

Please accept this letter as the authority to designate Tim Lemons, PE, Lemons Engineering Consultants, Inc., 204 West Cherry Street, Cabot, AR 72023, as our representative for this project with respect to the proposed rezone, and presentation of the civil design plans.

Contact our office if you have any questions.

Sincerely,

Ankur Patel, Owner

William (Bill) Gray 307 SW 4th Steet Bryant, AR 72022

Letter Stating Request of Conditional Use Permit and Reason for Request To Whom it May Concern,

I am requesting approval of my Conditional Use Permit to allow me to get a building permit and to build a lean-too to my shop. I have a 30' x 55' shop in my back yard that I keep and work on my old cars. I built the shop 10 years ago and added another bay on last year and just recently bought another car. I thought I would add another 15' X 44' lean to onto the existing shop. I am retired and am doing the work myself. I have attached sketches of my shop and the new lean-too.

I have talked to my neighbor on the west side, Joe Casey, and he has no problem with my lean-too. Him and I are very good friends and he comes over or I go over to his place. I have a privacy fence that hides most of the shop and backyard. I keep the yard well maintained and looking good.

Thank You,

William Gray



Conditional Use Permit Application

Applicants are advised to read the Conditional Use Permit section of Bryant Zoning Code prior to completing and signing this form. The Zoning Code is available at www.cityofbryant.com under the Planning and Community Development tab.

Applicant or Designee:	Project Location:
Name William Gray (Bill)	Property Address 307 SW. 4 M Street
Name Milliam Gray (Bill) Address 1300 N. Richardson Pl.)	Parcel Number 840-15969-0000
Phone 501-425-8975	Parcel Number 840 - 15969-0000
Email Address: bill 579 eg mail.Com	
Property Owner (If different from Applic	
Name	_
Phone	
Address	
Email Address	_
Additional Information:	
Legal Description (Attach description if nece	essary)
Description of Conditional Use Request (Att	
Kequest Approval to bu	ild a lean-top to existing shop.

NOTICE OF PUBLIC HEARING

A public hearing will be held on Monday,					
at the Bryant City Office Complex, 210 Southwest 3 Street, City of Bryant, Saline					
County, for the purpose of public comment on a conditional use request at the site of					
307 SW 4th St., Bryant, AR 72022 (address).					
A legal description of this property can be obtained by contacting the Bryant Department					
of Community Development.					

Rick Johnson Chairman Board of Zoning Adjustment City of Bryant

This notice is to be run in the legal notices section of the Saline Courier no less than 15 days prior to the public hearing.

Application Checklist

Requirements for Submission

Letter stating request of Conditional Use and reasoning for request
Completed Conditional Use Permit Application
Submit Conditional Use Permit Application Fee (\$125)
Submit Copy of completed Public Notice
Publication: Public Notice shall be published at least one (1) time fifteen (15) days prior to the public hearing at which the variance will be heard. Once published please provide a proof of publication to the Community Development office.
Posting of Property: The city shall provide a sign to post on the property involved for the fifteen (15) consecutive days leading up to Public hearing. One (1) sign is required for every two hundred (200) feet of street frontage.
Submit eight (8) Copies of the Development Plan (Site Plan) showing: • Location, size, and use of buildings/signs/land or improvements • Location, size, and arrangement of driveways and parking. Ingress/Egress • Existing topography and proposed grading • Proposed and existing lighting • Proposed landscaping and screening • Use of adjacent properties • Scale, North Arrow, Vicinity Map • Additional information that may be requested by the administrative official due
to unique conditions of the site.

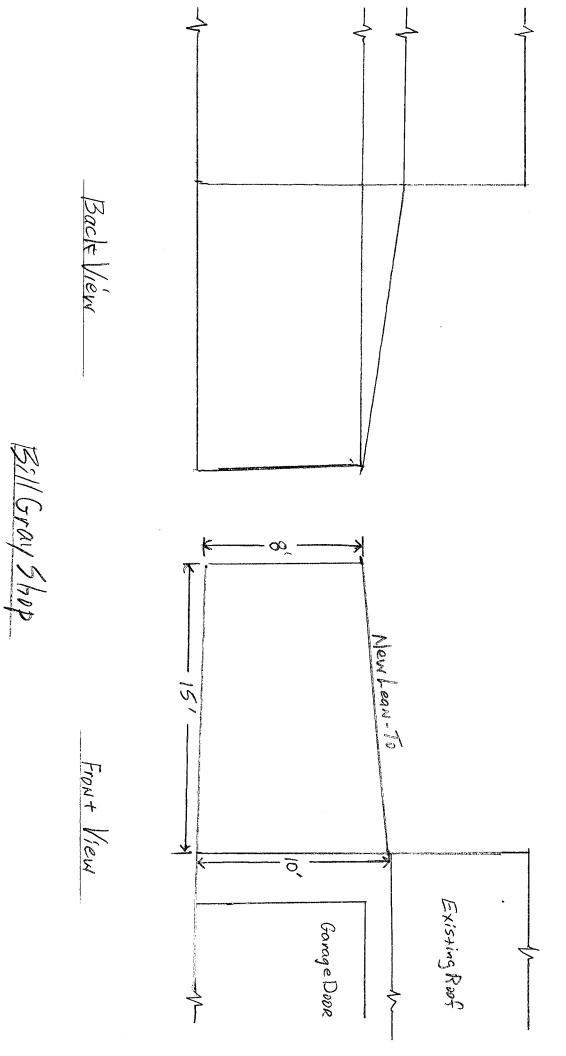
Once the application is received, the material will be reviewed to make sure all the required information is provided. The applicant will be notified if additional information is required. The application will then go before the Development and Review Committee (DRC) for a recommendation to the Planning Commission. A public hearing will be held at this meeting for comments on the Conditional Use. After the public hearing, the Planning Commission will make a decision on the use.

Note: that this is not an exhaustive guideline regarding the Conditional Use Permit Proce Additional information is available in the Bryant Zoning Ordinance.	ess.
READ CAREFULLY BEFORE SIGNING I William I do hereby certify that all information contained within this application true and correct. I further certify that the owner of the property authorizes this proposed application. I understand that I comply with all City Codes and that it is my responsibility to obtain all necessary permits required.	

Existing Shop

1511 Gray Shop 307 SWH th Gtreet Bryant fix

•



P05+ Post New Leav-To Roof Existing Shop Exid 10'

END VIEW Bill Gray Thop



Subdivision Checklist

MARKET PLACE II PHASE 3 - REPLAT

Approved by Bryant Planning Commission 07/14/2003 Revised 6/18/2007

Instructions

The attached checklist must be completed by the owner and subdivision engineer and must be submitted along with the Preliminary Plat Plan and other specified documentation for review and approval by the Planning Commission. The owner may not begin developing the subdivision until the review of the Preliminary Plat plan is approved.

No changes or alterations can be made to the approved Preliminary Plat Plan without Planning Commission approval.

When all lots have been surveyed, the utilities and drainage measures are in place, and roads have been constructed, the owner and engineer will submit a Final Plat Plan for approval by the Commission. This Final Plat Plan will incorporate all approved changes and will be verified by the City Engineer. No lots will be sold or rights-of-way and easements conveyed until the Final Plat has been submitted and approved.

Fees due to City of Bryant upon submission of Preliminary Plat application

- \$300.00 + \$3.00 per lot for Subdivision preliminary plat review
- \$250.00 or \$25.00 per lot (whichever is greater) Stormwater Detention and Drainage Plan Engineering Fee
- A Surety Bond or Cashier's check in the amount of 10% of the estimated development cost must be furnished within 10 days after Preliminary Plat approval.

Fees due to Bryant Water and Sewer Department upon submission of Final Plat application

- \$100 per lot Water/Sewer Impact Fee
- \$100 per Subdivision Phase Water/Sewer Flushing Fee

Fees due to City of Bryant upon submission of Final Plat application

\$25.00 + \$1.00 per lot - for Subdivision Final Plat review

City of Bryant Subdivision Checklist

MARKET PLACE I SUBDIVISION, PHASE 3
Subdivision/Project Name REPLAT LOTS 17 THROUGH 2Z
Contact Person VERNON WILLIAMS Phone (SOI) 408-4650
Mailing Address 3825 MT CARMEL ROAD, BRYANT, AR
72022

I. BASIC INFORMATION NEEDED ON THE PLAT

- ▲ 1. Name of Subdivision/Project
- ▲ 2. Current zoning C-Z
- A 3. Name and Address of owner of Record
- ▲ 4. Illustrate Source of Title giving deed record book and page number
- ▲ 5. Name & address of the sub-divider
- ▲ 6. Date of Survey
- ▲ 7. Vicinity map locating streets, highways, section lines, railroad, schools, & parks within ½ mile
- Legal description of the property with exact boundary lines
- 9. Acreage of property
- ▲ 10. Number of Lots
- ▲ 11. Lot area in square feet
- 12. Lot lines with appropriate dimensions
- 13. Building setback lines
- 14. Preliminary Engineering certificate seal and signature on each page
- ▲ 15. Certificate of Engineering Accuracy
- 16. Certificate of Owner
- ▲ 17. Certificate of Final Plat Approval
- ▲ 18. Certificate of Recording
- ▲ 19. Show scale (not less than 1" = 100')
- 20. North Arrow
- 21. Show Title block
- 22. Show adjoining property owners
- ▲ 23. Layout of all proposed streets including traffic control devices (stop signs, speed limit, etc.)
 - 24. Layout of all subdivision entrance street upgrades
- 25. Layout of all proposed alleys
- 26. Layout of all proposed sidewalk systems
- 27. Layout identifies any FEMA flood plain and flood way property within the 100-year flood elevation. (Provide Corp of Engineers 404 Permit if required)
- ▲ 28. Drainage easements for stormwater run-off and detention giving dimensions, locations, and purpose
- ▲ 29. Layout accommodates Master Street Plan segments within the boundaries
- 30. Street layout ties to existing adjoining subdivision stub-out streets and provides stub-out streets for future adjoining subdivisions.
- ▲ 31. Street width and right-of-way properly shown for each functional classification
- ▲ 32. Street centerlines showing angles of deflection, intersection, radii, length oftangents and arcs, and degree of curvature with basis of curve data
- 33. Typical cross section of streets
- ▲ 34. Location and name of existing streets
- ▲ 35. New street names that are not similar to existing street names
- ▲ 36. Show street lights
- ▲ 37. Show Fire Hydrant placement

- ▲ 38. Show and label all permanent & proposed easements
- ▲ 39. Any proposed open space must be shown
- ▲ 40. Show the direction and flow of all water courses entering the tract
- ▲ 41. Show the direction and flow of all water courses leaving the tract
- ▲ 42. The drainage area of all water courses above the points of entry.
- ▲ 43. The downstream drainage channel and drainage structures substantially impacted by the subdivision/project.
- ▲ 44. Show source of water supply
- ▲ 45. Show location of waste water connection to municipal main & sanitary sewer layout
- 46. A phasing plan outlining the boundaries for each phase

II. ADDITIONAL INFORMATION NEEDED, BUT NOT NECESSARILY ON THE PLAT

- ▲ 47. Natural features within the proposed subdivision including drainage channels, bodies of water, wooded areas, and other significant features
- 48. Existing streets, buildings, water courses, railroads. Culverts, utilities and easement on and adjacent to the tract.
- 49. Where method of disposal of wastewater is other than connection to a public waste water system, detailed information shall accompany the plat.
- ▲ 50. Calculations and field notes, including drainage calculations along with support drawing
 - 51. Stormwater detention plan approval from City Engineer (attach copy of approval)
- ▲ 52. The Certificate of Preliminary Engineering Accuracy on each set of street and drainage plans.
- ▲ 53. ADA Accessibility Standard Form completed (and attached)
- ▲ 54. A Bill of Assurance has been prepared for this subdivision (and attached)
- ▲ 55. All lots comply with minimum square footage area and minimum lot width at the front building line
- ▲ 56. Street pavement design will be as specified by City or AHTD design procedures, approved by the City Engineer.
- ▲ 57. Made the "One Call" prior to site clearance or other excavation activity

III. PRELIMINARY PLAT ATTACHMENTS

(APPLICATION WILL NOT BE ACCEPTED UNTIL ALL ATTACHMENT REQUIREMENTS ARE MET)

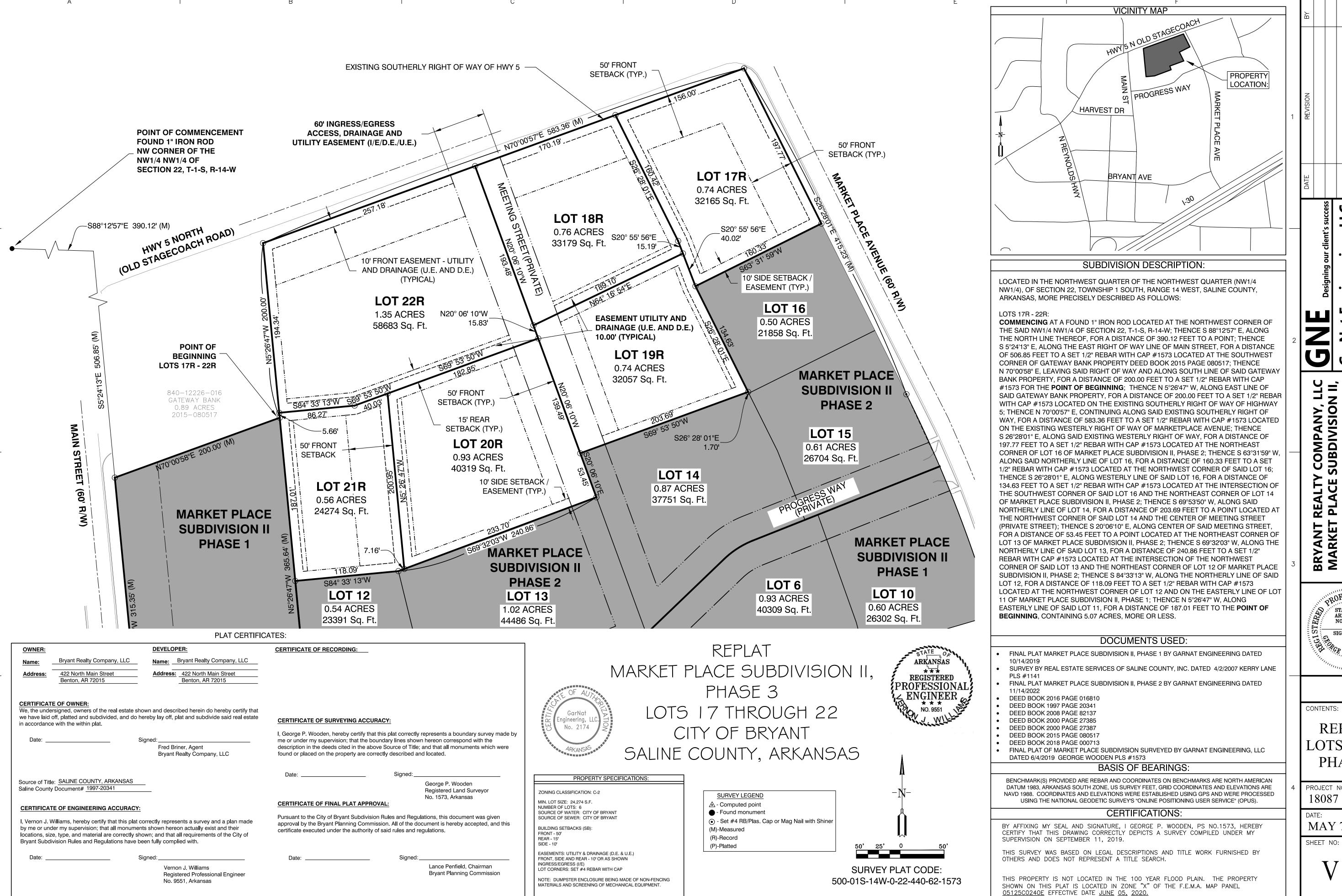
- ▲ 58. Letter to Planning Commission stating your request
- ▲ 59. Completed Checklist
- ▲ 60. Completed agreement to provide performance assurance
- ▲ 61. Subdivider Performance Bond or Cashier's Check for infrastructure installation
- ▲ 62. Landscaping plan of any proposed common open space
- ▲ 63. Draft of Bill of Assurance proposed for the subdivision (if applicable)
- 64. 20 copies of Preliminary Plat Plan (folded) that includes vicinity map (minimum size 17" X 34" paper)
- 65. Two (2) IBM compatible diskettes or CDR's with pertinent data and Plat in CAD compatible .DXF electronic file format
- ▲ 66. Copy of Stormwater Detention approval
- ▲ 67. 2 copies Plan and profile of all streets
- ▲ 68. Receipt for \$300.00 + \$3.00 per lot for preliminary Subdivision fee
- ▲ 69. Receipt for \$250.00 or \$25.00 per lot (whichever is greater) for Stormwater Detention and Drainage Plan review
- ▲ 70. Copy of ADEQ Stormwater Pollution Prevention Plan for property parcel containing one acre or larger.

III. FINAL PLAT ATTACHMENTS

(APPLICATION WILL NOT BE ACCEPTED UNTIL ALL ATTACHMENT REQUIREMENTS ARE MET)


- ▲ 71. Letter to Planning Commission stating your request
- ▲ 73. 20 copies of Final Plat Plan (folded) that includes vicinity map (minimum size 17" X 34" paper)
- ▲ 74. Two (2) IBM compatible diskettes or CDR's with pertinent data and Plat in CAD compatible .DXF electronic file format
- ▲ 75. Bill of Assurance including provisions set out in Title 15 Subdivision Regulations 15.16.01
- ▲ 76. Copy of Water & Sewer Commission approval or....
- 77. State Health Department approval of any new water supply and/or sewage system.
- ▲ 78. Letter submitted by a Registered Professional Engineer, certifying that all infrastructure improvements and installations have been installed in accordance with the submitted construction plans and drawings and the standards established by the City of Bryant and are functioning properly.

 79. Infrastructure Maintenance Bond or Cashier's check. 80. Check for \$25.00 + \$1.00 per lot for final Subdivision fee 81. Check for Water Sewer impact fees (\$100.00 Flushing Fee and \$100.00 impact fee per lot)
MARKET PLACE II PHASE 3 Name of Subdivision Surveyor
HAVE COMPLIED WITH THE REQUIREMENTS LISTED ABOVE AND HAVE CHECKED ALL OF THE BOXES ON THE CHECKLIST WHICH APPLY TO THIS PROJECT SUBMITTAL. Owner Signature Engineer Signature
<u>CITY USE</u>
Preliminary Plat Approved
Planning Commission Date
Final Plat Approved
Planning Commission Date
Proof of Recording - County County Clerk Date
County Clerk Date



ering,

COMPANY, LLC SUBDIVISION II,



CONTENTS:

REPLAT LOTS 17 - 22 PHASE 3

PROJECT NO: 18087

DATE: MAY 7, 2024



3825 Mt Carmel Rd. Bryant, AR 72022

GarNat Engineering, LLC

P.O. Box 116 Benton, AR 72018

May 7, 2024

Mr. Colton Leonard
Bryant Planning Coordinator/Planning Commission Secretary
210 SW 3rd Street
Bryant, AR 72022

Re: Replat – Market Place II Subdivision Phase 3 Lots 17 through 22

Dear Mr. Leonard:

Please allow this letter and following list of enclosures to serve as my application for approval of the referenced replat. It is my desire that this matter be included on the agenda for your June 10, 2024 City of Bryant Planning Commission meeting. The developer for the project is Bryant Realty Company, LLC, 422 North Main Street, Benton, Arkansas 72015 bferg620@gmail.com (501) 840-2282.

List of Enclosures

- Replat
- Bryant Subdivision Checklist

If you have questions or need any additional information, please do not hesitate to contact me.

Sincerely,

GarNat Engineering, LLC

Vernon J. Williams, P.E., President

SALINE COUNTY INSTRUMENT PLAT 2023-009924 THAT PORTION OF LOT ONE OF THE SULLIVAN PLACE, PHASE I AND THAT PORTION OF LOT 4 OF THE SULLIVAN PLACE, PHASE DOCUMENT NUMBER 2002 77604, DESCRIBE AS FOLLOWS THENCE SOUTN 88°50'44"EAST A DISTANCE OF 25 FEET THENC 88°50'44" WEST, A DISTANCE OF 123.29 FEET, THENCE NORTH 03° 55 46" EAST, A DISTANCE OF 124.97 FEET, THENCE SOUTH 88° 32' 57 EAST, A DISTANCE OF 97.62 FEET TO THE POINT OF BEGINNING. CONTAINING 0.3524 ACRES, MORE OR LESS

OWNER OF RECORD: BRYANT HOTEL INVESTMENTS LLC PHYSICAL ADDRESS: 2612 SPAN WAY COUNTY PARCEL TAX ID: 840-09704-002

ALL DIMENSIONS LISTED ARE AS MEASURED BY THIS SURVEYOR UNLESS OTHERWISE NOTED. FOR RECORD DIMENSIONS SEE

OWNERSHIP INFORMATION, IF SHOWN, IS LISTED AS PUBLISHED BY THE LOCAL COUNTY TAX ASSESSOR AND IS LISTED FOR REFERENCE ONLY. NO STATEMENTS OF OWNERSHIP, RIGHTS, OR

SITE DATA		
TOTAL SITE AREA	0.35 ACRES	
TOTAL DEVELOPMENT AREA	0.35 ACRES	
GROSS BUILDING AREA	TOTAL BUILDING AREA 6591 SF	
ZONING	C-2	
BUILDING SETBACKS	FRONT SETBACK LINE: 15' REAR SETBACK LINE: 25' SIDE SETBACK LINE: 15' SIDE SETBACK LINE: 15'	
BUILDING HEIGHTS	20'	
BUILDING COVERAGE PERCENTAGE	6591/15246=0.432=43.2%	
PROPOSED LANDSCAPE AREA	5377 SF >5% OF 15246 SF	
BUSINESS TYPE	OFFICE BUILDING	

ZONING INFORMATION		
CURRENT ZONING	C-2	
MINIMUM LOT AREA (SF)	0.35 ACRES	
MINIMUM LOT WIDTH (FT)	N/A	
FRONT SETBACK (FT)	15'	
REAR SET BACK (FT)	25'	
SIDE YARD SETBACK (FT)	15'	
SIDE YARD SETBACK (FT)	15'	
MAXIMUM HEIGHT (FT)	20'	
MAXIMUM BUILDING COVERA	GE 43.2%	
BUILDING USAGE	OFFICE BUILDING	

PROPOSED OFFICE BUILDING

COMMERCIAL DEVELOPMENT PLANS

2612 SPANWAY, BRYANT, ARKANSAS, 72022

PREPARED BY:



CIVIL ENGINEER

HOPE CONSULTING INC

129 N. MAIN STREET

BENTON, AR 72015

CONTACT: KAZI ISLAM

PHONE: 504-315-2626

EMAIL: kazi@hopeconsulting.com

ARCHITECT

Sid Parekh LEED AP BD + C Parekh Architect PLLC P: 832 878 1262

PH. (501)315-2626 FAX (501) 315-0024

www.hopeconsulting.com

FLOODPLAIN CERTIFICATION By affixing my seal and signature, I ,Corbitt R, Shoffner, PLS No. 1664, hereby certify that this drawing correctly depicts a survey compiled under my supervision. NOTE: This survey was based on legal descriptions and title work furnished by others and does not represent a According the the Federal Emergency Management Agency (FEMA) Flood Insurance Rate Map (FIRM) for

Saline County, City of Bryant areas, panel # 05125C0360E dated 06/05/2020, NO portion of the property

described hereon lies within the 100 year flood hazard boundary.

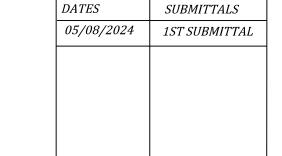
DRAWING INDEX

SHEET NO.	TITLE
	BOUNDARY & TOPO SURVEY
C-1.0	SITE PLAN
C-2.0	UTILITY PLAN
C-3.0	GRADING PLAN
C-4.0	DEMO
C-5.0	DRAINAGE PLAN
C-6.0	EROSION CONTROL PLAN

VICINITY MAP:

OWNER: DEVELOPER: Name: SPAN HOLDING SPAN HOLDING Address: 11524 Fairview Rd 11524 Fairview Rd Little Rock AR 72212 Little Rock AR 72212 Email/Phone: andypatel@spanhospitality.com 501 952 6574 andypatel@spanhospitality.com Email/Phone: 501 952 6574

REVISION DATES:



CONSULTING PH. (501)315-2626 ENGINEERS + SURVEYORS FAX (501) 315-0024 www.hopeconsulting.com

129 N. Main Street,

FOR USE AND BENEFIT OF: SPAN HOLDING

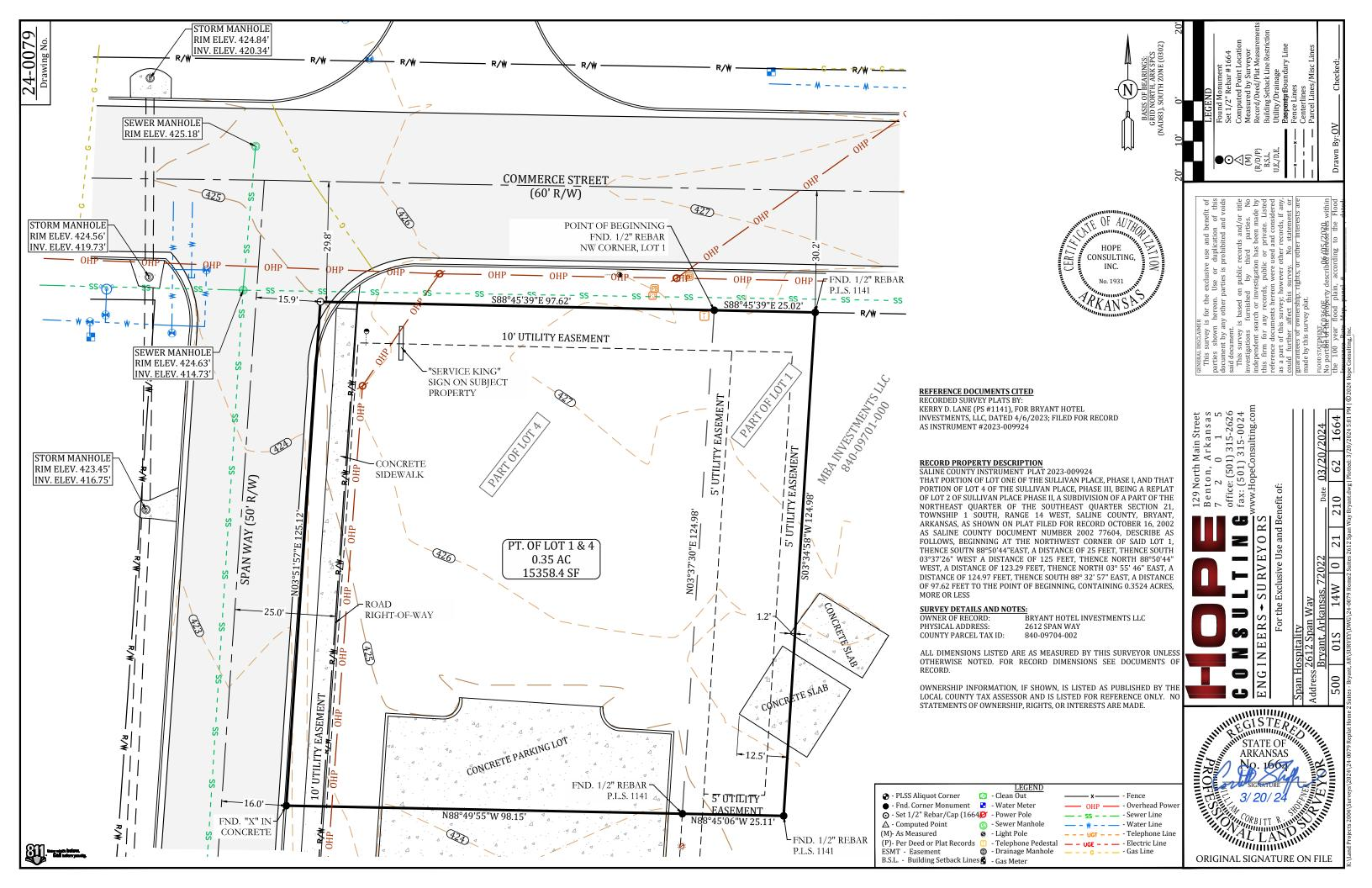
PROPOSED OFFICE BUILDING

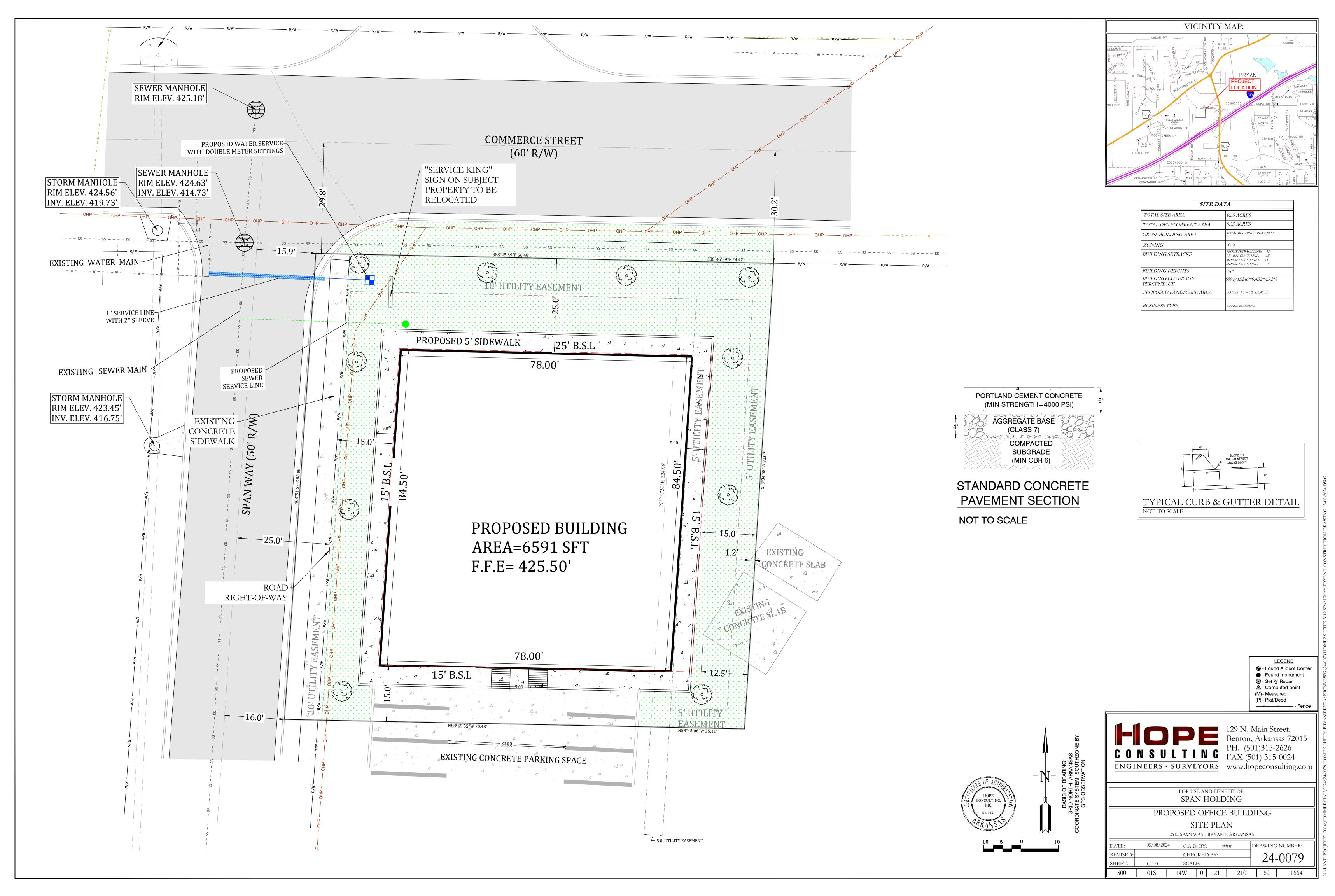
2612 SPANWAY, BRYANT, SALINE COUNTY, ARKANSAS

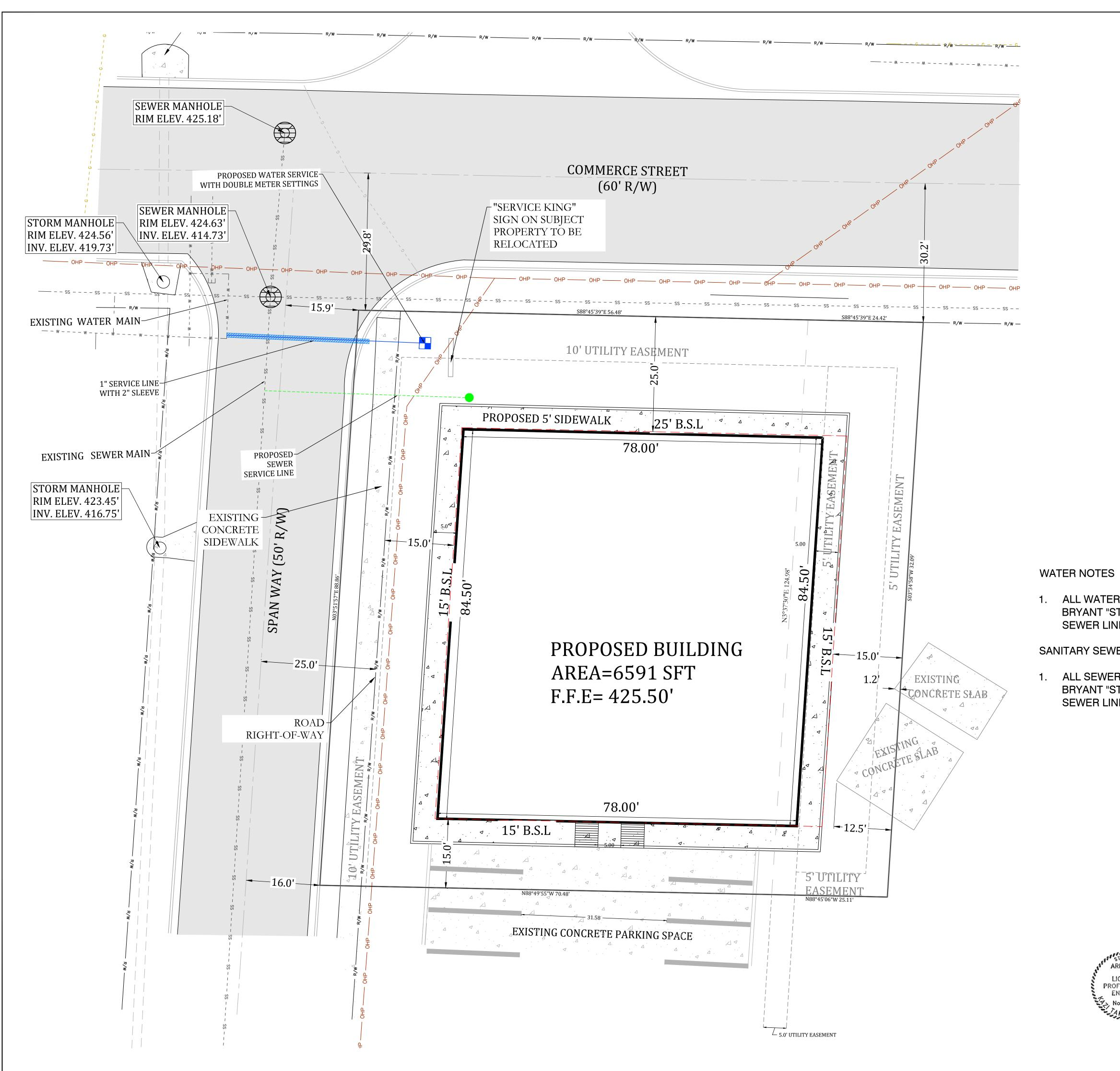
DRAWING NUMBER: C.A.D. BY: 24-0079 CHECKED BY: 14W 0 21 210 01S

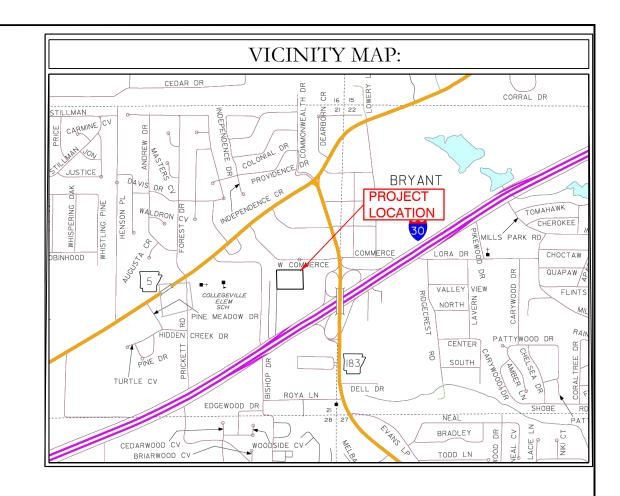
CITY APPROVAL STAMP

CONSULTING INC.









SEWER LEGEND



SANITARY SEWER MANHOLE EXIST.


PROPOSED SEWER SERVICE LINE

1. ALL WATER INFRASTRUCTURE SHALL BE CONSTRUCTED IN ACCORDANCE WITH THE CITY OF BRYANT "STANDARD SPECIFICATIONS FOR DESIGN AND CONSTRUCTION OF WATER LINES AND SEWER LINES, 2015 EDITION".

SANITARY SEWER NOTES

1. ALL SEWER INFRASTRUCTURE SHALL BE CONSTRUCTED IN ACCORDANCE WITH THE CITY OF BRYANT "STANDARD SPECIFICATIONS FOR DESIGN AND CONSTRUCTION OF WATER LINES AND SEWER LINES, 2015 EDITION".

> <u>LEGEND</u>
>
> - Found Aliquot Corner Found monument • Set ½" Rebar
> • Computed point (P) - Plat/Deed

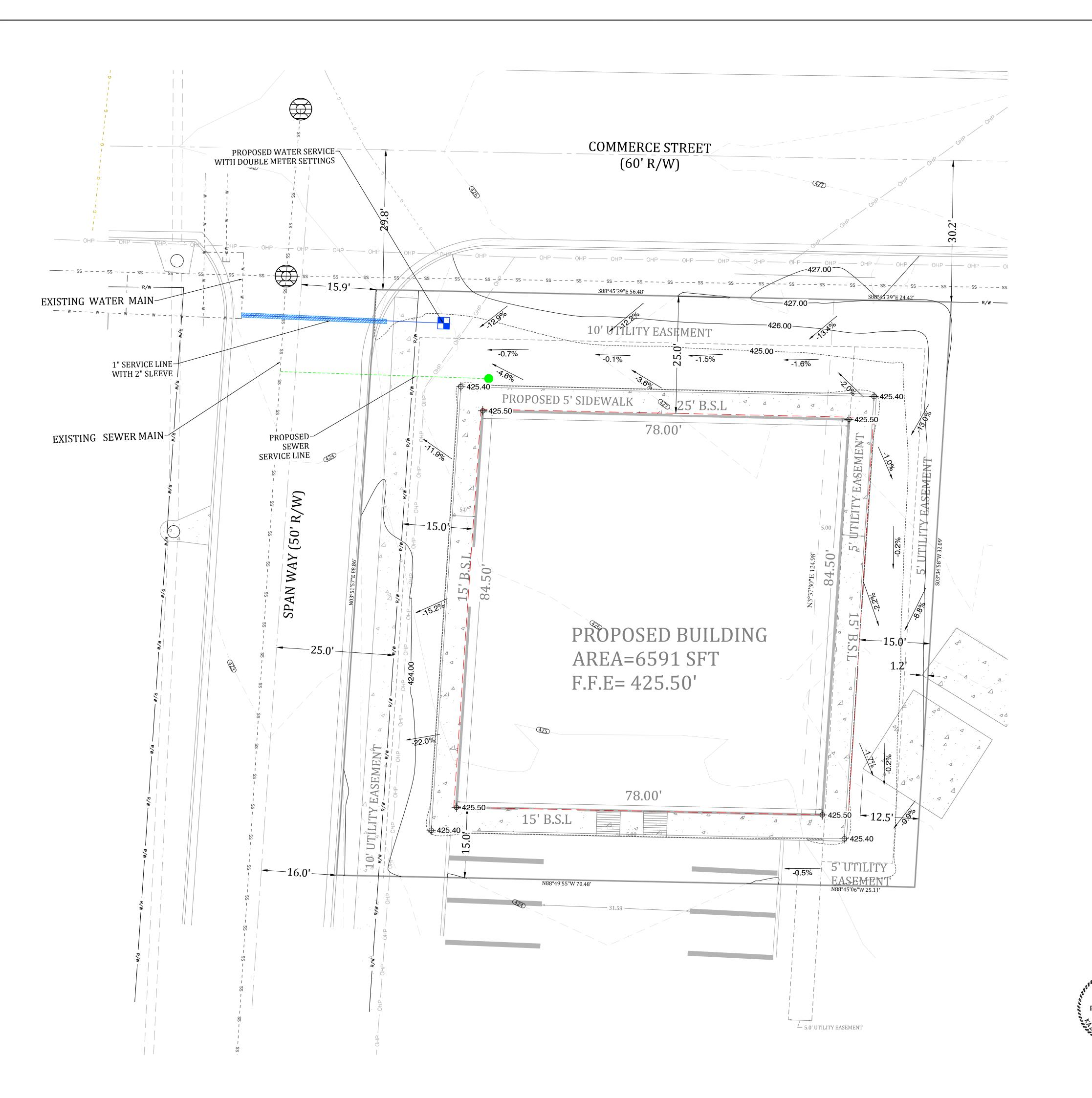


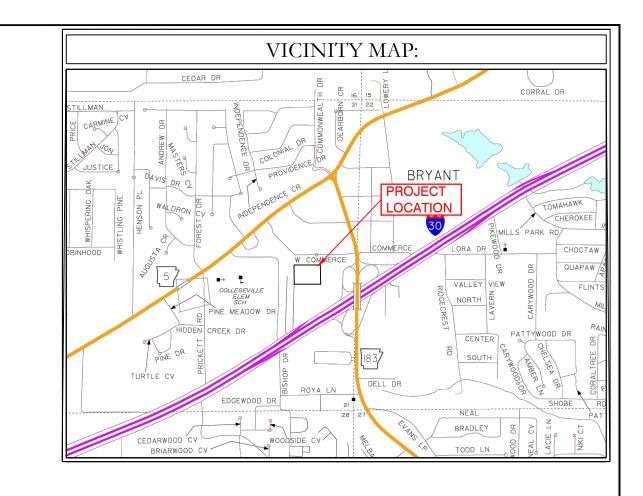


FOR USE AND BENEFIT OF: SPAN HOLDING

PROPOSED OFFICE BUILDIING UTILITY PLAN

2612 SPAN WAY , BRYANT, ARKANSAS C.A.D. BY: ### DRAWING NUMBER: CHECKED BY: 24-0079 14W 0 21 210 62 1664





GRADING PLAN NOTES

- 1. DESIGN CONTOURS SHOWN ARE FINISHED GRADE.
- 2. SPOT ELEVATIONS SHOWN ARE FINISHED ASPHALT, GROUND OR CONCRETE ELEVATIONS.
- 3. CLEAR AND GRUB AREAS OF THE SITE WHERE CUT OR FILL IS TO OCCUR.
- 4. MAXIMUM SLOPE IN ANY DIRECTION IN ADA PARKING AREA IS 2%. IF SLOPES IN THESE AREAS EXCEED 2%, NOTIFY THE DESIGNER IMMEDIATELY. THE MAXIMUM LONGITUDINAL SLOPE OF SIDEWALKS IS 5% WITH A 2% MAXIMUM CROSS SLOPE.
- 5. STORM DRAINAGE PIPES ARE TO BE HDPE.
- 6. FILL SHALL BE COMPACTED TO AT LEAST 98% OF THE MATERIAL'S MAXIMUM STANDARD PROCTOR DRY DENSITY.
- 7. THE MOISTURE CONTENT OF FILL MATERIAL SHALL BE WITHIN THE RANGE OF 1% BELOW TO 3% ABOVE THE OPTIMUM MOISTURE CONTENT.
- 8. SUBGRADES SHALL BE PROOF-ROLLED WITH A LOADED DUMP TRUCK TO DETECT ZONES OF UNSUITABLE AND/OR EXCESSIVELY WET SOILS. IF PUMPING BEGINS, COMPACTION SHALL BE STOPPED IMMEDIATELY AND RESUMED ONLY WHEN THE MATERIAL IS SUFFICIENTLY
- 9. ALL UNUSABLE SOILS SHALL BE USED ON SITE FOR FILL PURPOSES OUTSIDE THE AREAS OF BUILDING AND PAVEMENT CONSTRUCTION.

DRY THAT PUMPING DOES NOT OCCUR.

10. PROPER DRAINAGE SHALL BE MAINTAINED THROUGHOUT THE PROJECT SITE TO PREVENT THE INCREASE OF THE IN-SITU SOILS MOISTURE CONTENT.


> LEGEND
>
> - Found Aliquot Corner
>
> - Found monument
>
> - Set ½" Rebar
>
> - Computed point (M) - Measured (P) - Plat/Deed

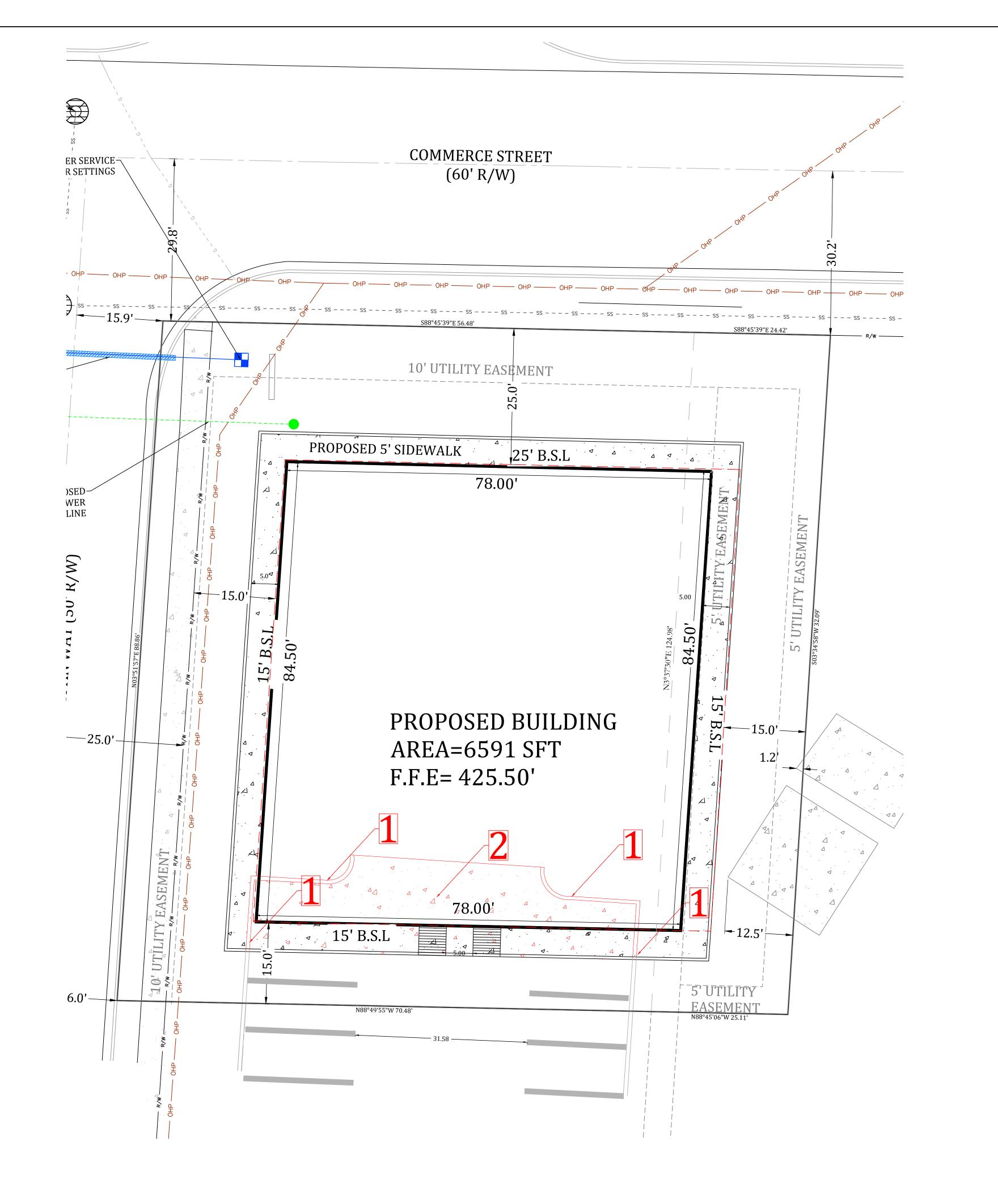


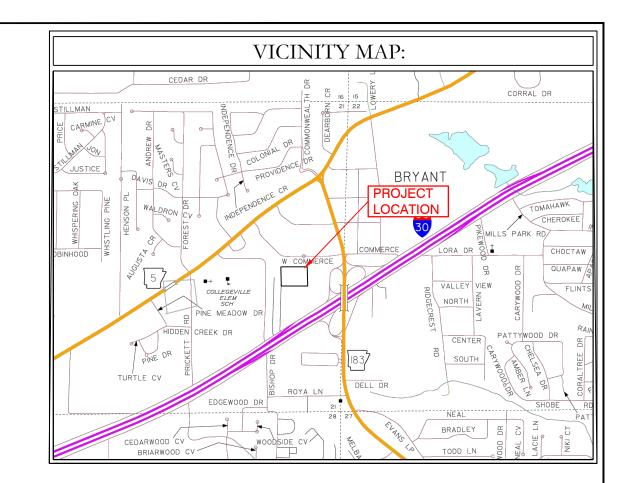
FOR USE AND BENEFIT OF: SPAN HOLDING

PROPOSED OFFICE BUILDIING GRADING PLAN

I	2612 SPAN WAY, BRYANT, ARKANSAS								
	DATE: 05/08/2024 C.A.D. BY: ### DRAWING NUMBER:						G NUMBER:		
I	REVISED:		CHEC	CHECKED BY:			24-0079		
	SHEET:	C-3.0	SCAL	SCALE:			<u> </u>	-0079	
I	500	01S	14W	0	21	210	62.	1664	







DEMOLITION PLAN

- DEMO EXISTING CURB AND GUTTER
- DEMO EXISTING CONCRETE SURFACE



LEGEND

- Found Aliquot Corner

- Found monument

- Set ½" Rebar

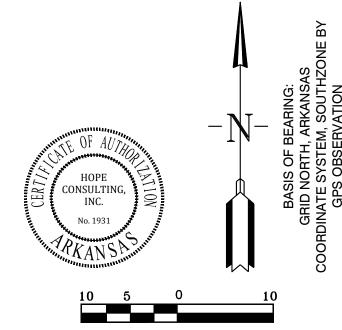
- Computed point (M) - Measured (P) - Plat/Deed

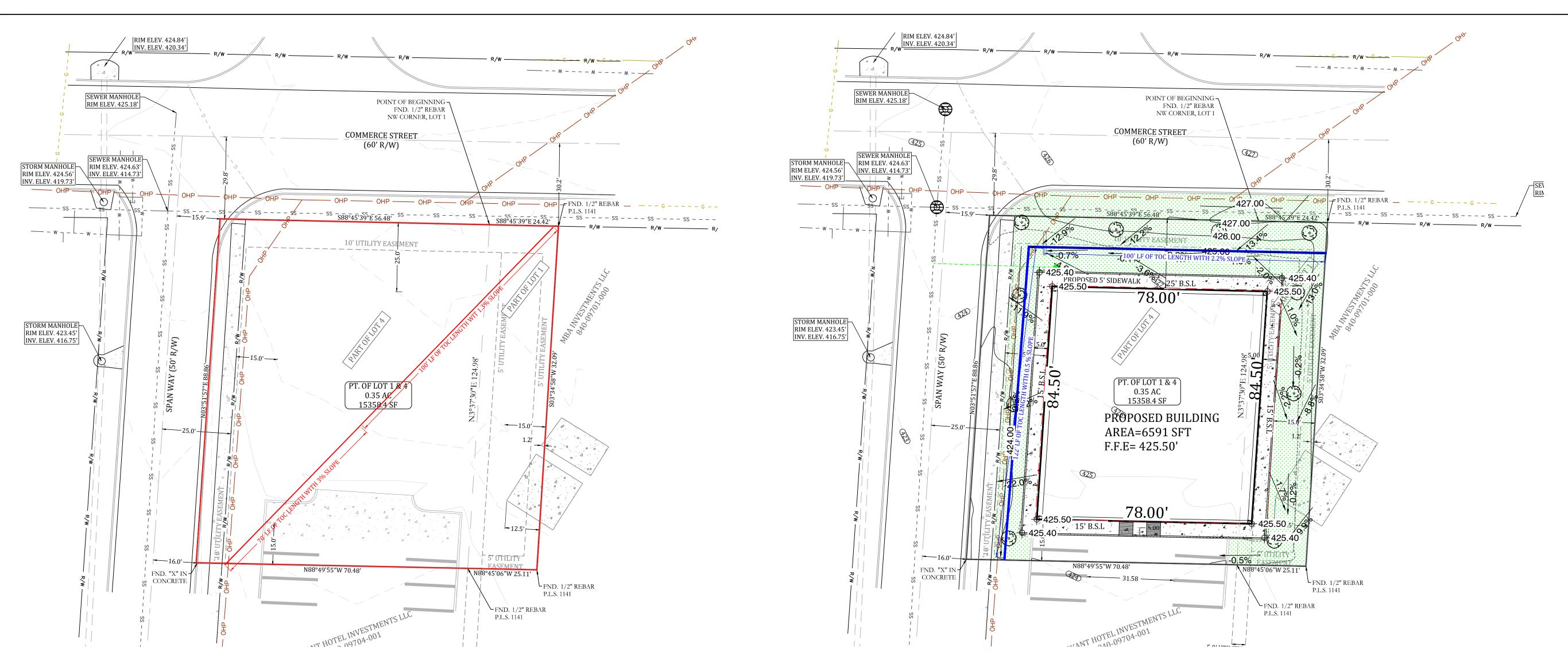


FOR USE AND BENEFIT OF: SPAN HOLDING

PROPOSED OFFICE BUILDIING DEMOLITION PLAN

	2612 SPAN WAY , BRYANT, ARKANSAS							
DATE:	24 C.A.D	C.A.D. BY: ###				DRAWING NUMBER:		
REVISED:	REVISED:			O BY:		24-0079		
SHEET:	C-4.0	SCAL	SCALE:			<u> </u>	-0079	
500	01S	14W	0	21	210	62	1664	





VICINITY MAP:

Drainage Calculations:

Pre Development

Pre Development Area, A= 0.35 ac

Runoff Coefficient, C=0.95

Rainfall Intensity, I= 7.8 in/hr

Discharge ,Q =C*I*A = 2.59 cfs

Post Development


Post Development Area, A= 0.35 ac

Runoff Coefficient, C=0.95

Rainfall Intensity, I= 8 in/hr

Discharge ,Q =C*I*A = 2.66 cfs

(M) - Measured (P) - Plat/Deed

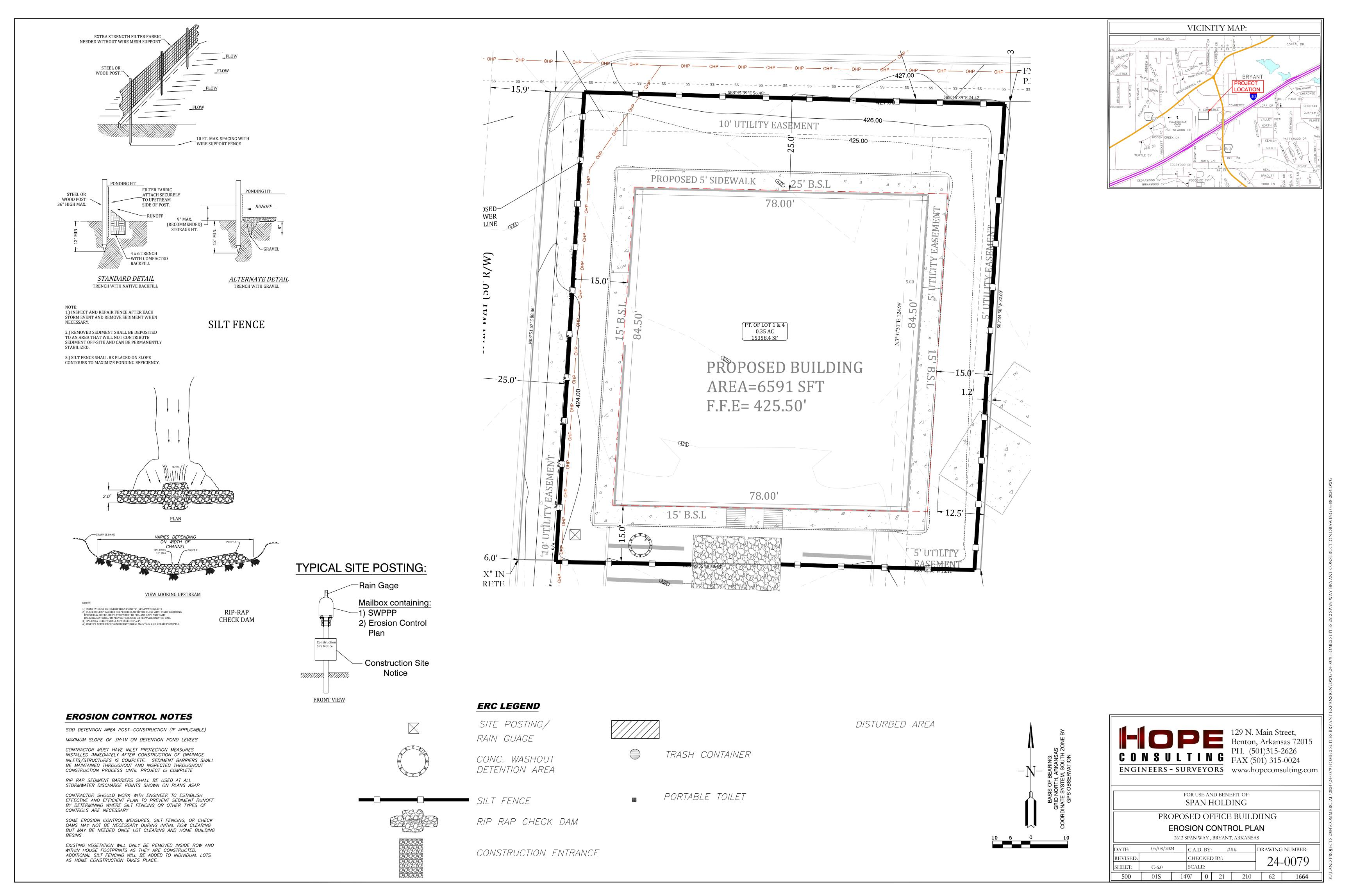




FOR USE AND BENEFIT OF: SPAN HOLDING

PROPOSED OFFICE BUILDIING DRAINAGE PLAN 2612 SPAN WAY , BRYANT, ARKANSAS

DATE: 05/08/2024		C.A.I	C.A.D. BY: ###			DRAWING NUMBER:		
REVISED:		СНЕ	CHECKED BY:			24 0079		
SHEET:	SHEET: C-5.0		SCALE:			∠ ' 1	-0079	
500	01S	14W	0	21	210	62	1664	





May 8, 2024

Colton Leonard City of Bryant 210 S.W. 3rd Street Bryant, Arkansas 72022

RE: Span Commercial Suites (Hope Job#24-0079)

Dear Mr. Leonard,

I am writing to propose Span Commercial Suites. This small parcel is owned by the adjacent property owner Home2 Suites(Bryant Hotel Investments).

Located on the corner of Span Way and W. Commerce this property is too small for most any stand alone business. However as an extension of the Home 2 Suites this is an opportunity to create more office space for Bryant in a very good location.

We are proposing a shared parking area that will be used in mostly off peak times for Home2 Suites. With the park times being late Friday through Sunday this parking area will be under utilized during normal business hours. WE are proposing an opportunity to create new store fronts in Bryant in a great location that would not be possible without this agreement.

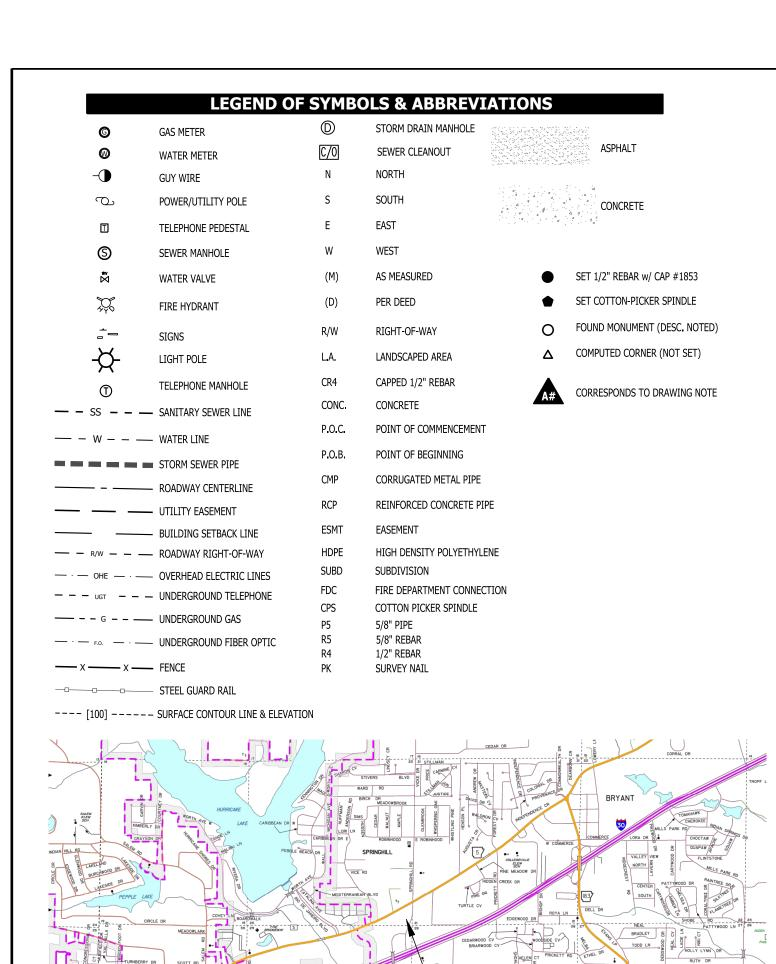
This property in Zoning District C-2, is correctly zoned for this proposed use. The proposed 6,591 square foot building has access to Bryant Water, Sewer, and Entergy for Electric. There are no trails or bike lanes shown on the Master Transportation Plan. This is a win win for all parities if approved.

Transportation Plan. Th	iis is a win win for all pariti	ies if approved.	

We look forward to discussing this project with you at DRC.

Sincerely,

Jonathan Hope



LAND DESCRIPTION:

A part of the Southeast Quarter of the Southeast Quarter of Section 20, Township 1 South, Range 14 West, Saline County, Arkansas, described as follows: Commencing at a #4 rebar marking the Southeast corner of Section 20, Township 1 South, Range 14 West; thence North 87 deg. 39 min. 39 sec. West (measured North 87 deg. 53 min. 51 sec. West) along the South line of said Section 20 a distance of 216.77 feet to a point on the Westerly right-of-way line of Springhill Road Crossover as established by AHTD Job #060711 said point being the point of beginning; thence continue North 87 deg. 40 min. 16 sec. West (measured North 87 deg. 53 min. 51 sec. West) along the South line of said Section 20 for 40.89 feet to a rebar with cap #568, said point also being the Southwest comer of land described in Document Number 2004-073448, records of Saline County, Arkansas; thence North 05 deg. 11 min. 29 sec. West (measured North 05 deg. 25 min. 41 sec. West) along the West line of land described in Document Number 2004-073448 for 467.18 feet; thence North 60 deg. 20 min. 26 sec. East 149.95 feet; thence South 53 deg. 05 min. 43 sec. East 53.18 feet; thence South 00 deg. 02 min. 31 sec. West 140.95 feet to a point on the Westerly right-of-way line of Springhill Road Crossover as established by AHTD Job #060711; thence along said Westerly right-of-way line of Springhill Road Crossover as established by AHTD Job #060711 the following courses: thence South 13 deg. 12 min. 03 sec. West (measured South 12 deg. 57 min. 52 sec. West) 158.40 feet; thence South 30 deg. 03 min. 32 sec. West (measured South 29 deg. 49 min. 21 sec. West) 122.38 feet; thence South 25 deg. 56 min. 09 sec. West (measured South 25 deg. 41 min. 57 sec. West) 171.72 feet to the point of beginning, containing 2.21 acres, more

VICINITY MAP

(NTS)

GENERAL NOTES

- BASIS OF BEARING FOR THIS SURVEY IS ARKANSAS STATE PLANE GRID SOUTH. DISTANCES SHOWN ARE GROUND DISTANCES.
- REFERENCES: A. SURVEY BY GARNAT ENGINEERING FOR MERCHANTS AND FARMERS BANK DATED
- B. SURVEY BY RASBURRY SURVEYING FOR MERCHANTS & FARMERS BANK DATED 3-9-16.

CERTIFICATION

BRYANT, AR

- SITE LOCATION

I HEREBY CERTIFY THAT THE ABOVE PLAT REPRESENTS A SURVEY MADE BY ME OR UNDER MY SUPERVISION ON THIS DAY AND THAT ALL CORNERS ARE SET AS SHOWN. NO INDEPENDENT SEARCH FOR EASEMENTS, COVENANTS, ENCUMBRANCES, OR ANY OTHER FACTS WHICH AN ACCURATE TITLE SEARCH MAY DISCLOSE WAS PERFORMED.

ZANE ROBBINS, AR PLS #1853

U1. UTILITIES SHOWN ON THIS SURVEY ARE NOTED BY VISIBLE OBSERVATION ONLY. LOCATION OF UNDERGROUND UTILITIES SHOWN ON THIS SURVEY MUST BE CONSIDERED TO BE APPROXIMATE AS NO EXCAVATION HAS TAKEN PLACE AS OF THIS DATE TO DETERMINE THEIR EXACT LOCATION. OTHER UTILITIES, TO WHICH THE EXISTENCE AND LOCATION ARE UNKNOWN, MAY BE LOCATED ON OR NEAR THE SUBJECT PROPERTY.

UTILITY NOTES

CERTIFICATE OF SURVEY ACCURACY

I, ZANE ROBBINS, HEREBY CERTIFY THAT THIS REPLAT CORRECTLY REPRESENTS A BOUNDARY SURVEY MADE OR VERIFIED BY ME, THAT ALL SURVEYING REQUIREMENTS OF THE STATE OF ARKANSAS AND CITY OF BRYANT SUBDIVISION RULES AND REGULATIONS HAVE BEEN COMPLIED WITH AND FILED FOR RECORD AS REQUIRED.

DATE OF EXECUTION

EGISTERED PROFESSIONAL LAND

NO. 1853 ARKANSAS **CERTIFICATE OF OWNER**

WE, THE UNDERSIGNED, OWNERS OF THE REAL ESTATE SHOWN AND DESCRIBED HEREIN, DO HEREBY CERTIFY THAT WE HAVE LAID OFF, PLATTED AND SUBDIVIDED, AND DO HEREBY LAY OFF, PLAT AND SUBDIVIDE SAID REAL ESTATE IN ACCORDANCE WITH THIS PLAT.

DATE OF EXECUTION _____

SOURCE OF TITLE: INSTRUMENT No.

CERTIFICATE OF ENGINEERING ACCURACY

I, PHILLIP A. LEWIS, HEREBY CERTIFY THAT THIS REPLAT CORRECTLY REPRESENTS A PLAT MADE BY ME, AND THAT ENGINEERING REQUIREMENTS OF THE CITY OF BRYANT SUBDIVISION RULES AND REGULATIONS HAVE BEEN COMPLIED WITH.

DATE OF EXECUTION

REGISTERED PROFESSIONAL ENGINEER NO. 9540 ARKANSAS

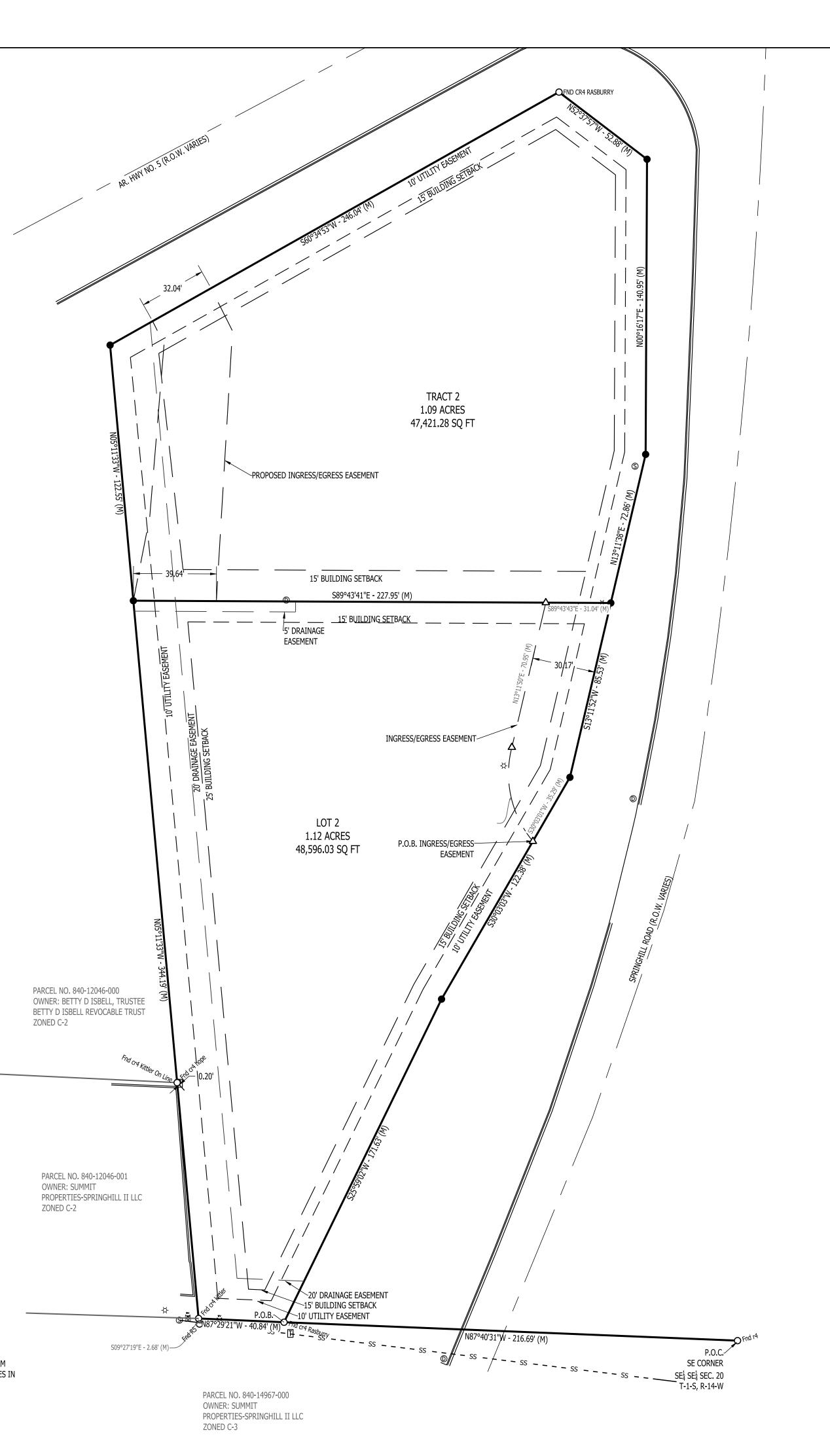
CERTIFICATE OF FINAL PLAT APPROVAL

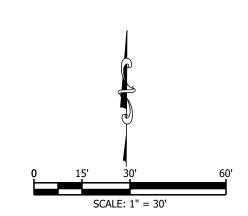
ALL REQUIREMENTS OF THE BRYANT SUBDIVISION RULES AND REGULATIONS RELATIVE TO THE PREPARATION AND SUBMITTAL TO A FINAL PLAT HAVE BEEN FULFILLED, APPROVAL OF THIS PLAT IS HEREBY GRANTED, SUBJECT TO FURTHER PROVISIONS OF SAID RULES AND REGULATIONS.

DATE OF EXECUTION

BRYANT BUILDING OFFICIAL

BY GRAPHIC PLOTTING ALONE, ACCORDING TO FEMA FIRM #05125C0360E, DATED JUNE 5, 2020, THIS PROPERTY LIES IN ZONE X, AREAS OF MINIMAL FLOOD HAZARD.





PROPERTY ADDRESS SPRINGHILL ROAD BRYANT, AR.

REVISIONS

SUBDIVISION

ROBBINS PROFESSIONAL LAND SERVICE

1 of 1





Vicinity Map

SCALE 1" = 500'

GENERAL SITE NOTES

- . TOTAL NEW DEVELOPMENT AREA = (+/-) 1.12 ACRES
- PROPERTY IS ZONED C-2 3. 43 PARKING SPACES PROVIDED INCLUDING 2 ADA ACCESSIBLE PARKING SPACES 4. ALL DIMENSIONS ARE TO THE BACK OF CURB AND/OR EDGE OF PAVEMENT
- DAMAGE TO PUBLIC AND PRIVATE PROPERTY DUE TO HAULING OPERATIONS OR OPERATIONS OF CONSTRUCTION RELATED EQUIPMENT FROM A CONSTRUCTION SITE SHALL BE REPAIRED BY THE THE RESPONSIBLE PARTY PRIOR TO THE ISSUANCE OF A CERTIFICATE OF OCCUPANCY.
- 6. REPAIR, REPLACE, OR EXTEND EXISTING DAMAGED OR MISSING CURB AND GUTTER, SIDEWALK OR RAMPS WITHIN THE PUBLIC RIGHT OF WAY.
- 7. ALL SIGNAGE, PAVEMENT MARKING AND PARKING LOT STRIPING SHALL CONFORM TO REQUIREMENTS GIVEN IN MANUAL OF UNIFORM TRAFFIC CONTROL DEVICES (MUTCD). MUTCD REQUIRES THAT PARKING SPACES BE MARKED IN WHITE.

PARKING CALCULATIONS

ZONING = C-2

REQUIREMENT = 1 SPACE PER 200 SQ. FT BUILDING AREA = 8,000 SQ. FT.

TOTAL REQUIRED SPACES = 40 TOTAL PROVIDED SPACES = 43

GENERAL CONSTRUCTION NOTES

- A. THE CONTRACTOR WILL BE HELD SOLELY RESPONSIBLE FOR DAMAGES OCCURRING TO ANY PROPERTY DURING THE CONSTRUCTION OF THIS PROJECT. SAID CONTRACTOR SHALL TAKE ALL NECESSARY PRECAUTIONS TO PREVENT PROPERTY DAMAGE.
- B. IN ACCORDANCE WITH GENERALLY ACCEPTED CONSTRUCTION PRACTICES, THE CONTRACTOR WILL SOLELY AND COMPLETELY BE RESPONSIBLE FOR CONDITIONS OF THE JOB SITE, INCLUDING SAFETY WORK. THIS REQUIREMENT WILL APPLY CONTINUOUSLY AND WILL NOT BE LIMITED TO NORMAL WORKING

ENGINEERING,

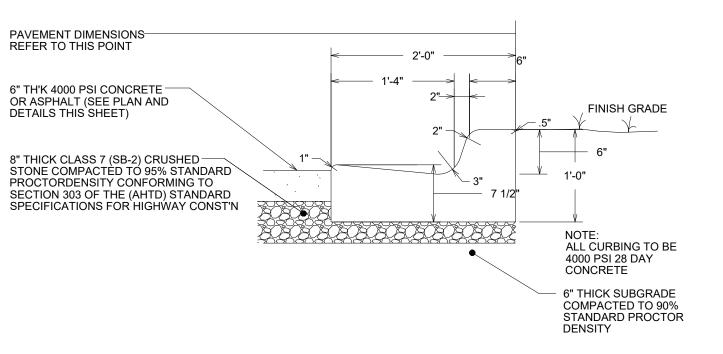
PHILLIP

REVISION:

- C. THE DUTY OF BRYANT UTILITIES TO CONDUCT CONSTRUCTION INSPECTION REVIEWS OF THE CONTRACTOR'S PERFORMANCE IS NOT AN INSPECTION OR REVIEW OF THE ADEQUACY OF THE CONTRACTOR'S SAFETY MEASURES IN, ON, OR NEAR THE CONSTRUCTION SITE.
- D. ALL WATER AND SEWER IMPROVEMENTS SHALL BE CONSTRUCTED IN ACCORDANCE WITH THE LATEST REVISION TO THE CITY OF BRYANT'S

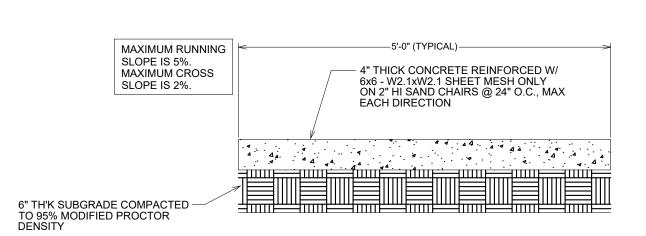
WATER AND WASTEWATER (SANITARY SEWER) STANDARD SPECIFICATIONS.

- E. THE CONTRACTOR IS SPECIFICALLY CAUTIONED THAT THE LOCATION AND/OR ELEVATION OF EXISTING UTILITIES AS SHOWN ON THESE PLANS IS BASED ON RECORDS OF THE VARIOUS UTILITY COMPANIES AND, WHERE POSSIBLE, MEASUREMENTS TAKEN IN THE FIELD. THE INFORMATION IS NOT TO BE RELIED ON AS BEING EXACT OR COMPLETE. THE CONTRACTOR MUST CALL THE APPROPRIATE UTILITY COMPANY AT LEAST 48 HOURS BEFORE ANY EXCAVATION TO REQUEST EXACT FIELD LOCATION OF ALL UTILITIES. IT SHALL BE THE RESPONSIBILITY OF THE CONTRACTOR TO LOCATE ALL EXISTING UTILITIES WHICH CONFLICT WITH PROPOSED IMPROVEMENTS SHOWN ON THE PLAN.
- CONTRACTOR IS TO REMOVE AND DISPOSE OF ALL DEBRIS, RUBBISH, AND OTHER MATERIALS RESULTING FROM PREVIOUS AND CURRENT DEMOLITION OPERATIONS. DISPOSAL WILL BE IN ACCORDANCE WITH ALL LOCAL, STATE AND/OR FEDERAL REGULATIONS GOVERNING SUCH OPERATIONS.
- PRIOR TO INSTALLATION OF ANY UTILITIES, THE CONTRACTOR IS TO EXCAVATE, VERIFY AND CALCULATE ALL CROSSINGS AND INFORM ANY AND ALL UTILITIES OF ANY CONFLICTS PRIOR TO CONSTRUCTION.
- H. CONSTRUCTION SHALL NOT START ON ANY WATER UTILITY TIE-INS UNTIL APPROVAL IS GIVEN BY BRYANT UTILITIES. SAID CONTRACTOR SHALL NOT OPERATE ANY VALVE, HYDRANT, OR WATER UTILITY APPURTENANCE NOR SHALL HE ATTACH TO OR TAP ANY WATER UTILITY MAIN WITHOUT APPROVAL. THE CONTRACTOR SHALL BEAR THE COST AND CONSEQUENCE OF ANY DISRUPTION OF UTILITY OPERATION CAUSED BY CONSTRUCTION.
- FIBER OPTIC CABLE ON AND/OR ADJACENT TO THIS SITE WERE NOT LOCATED BY THE SURVEY AND ARE NOT SHOWN. IT IS THE RESPONSIBILITY OF THE CONTRACTOR TO LOCATE ANY FIBER OPTIC CABLES ASSOCIATED WITH THIS SITE AND TAKE ALL NECESSARY AND REQUIRED PRECAUTIONS TO PROTECT ANY EXISTING FIBER OPTIC CABLES. CONTRACTORS SHALL COORDINATE ALL EFFORTS WITH OWNER OF FIBER OPTIC CABLES OR THEIR DESIGNATED REPRESENTATIVE.
- THE CONTRACTOR IS RESPONSIBLE FOR CONTACTING "ONECALL" SERVICE TO MARK ALL UTILITIES PRIOR TO ANY DEMOLITION, EARTHWORK, OR UTILITY WORK ON THIS SITE.



2'-0" CONCRETE CURB & GUTTER

NOT TO SCALE



CONCRETE WALK SECTION

NOT TO SCALE

NOTE:

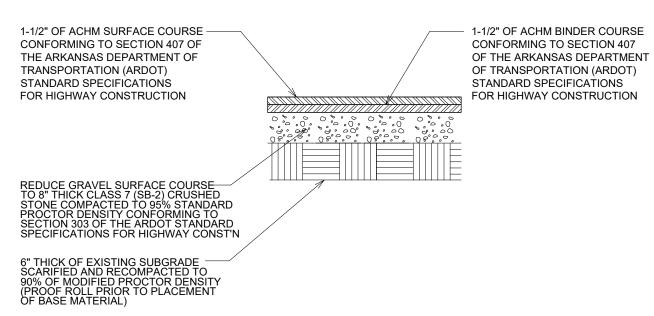
1. ALL SIDEWALK JOINTS TO BE STEEL TROWELED. ALL JOINT EDGES AND SHALL BE SPACED AT

5 FEET ON CENTER MAXIMUM IN ALL DIRECTIONS AND SHALL BE STEEL TROWELED ON A

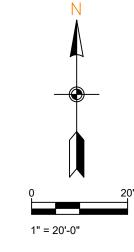
RADIUS NOT TO EXCEED ONE-HALF INCH.

2. CONTRACTOR RESPONSIBLE FOR ENSURING ADA COMPLIANT RUNNING & CROSS SLOPES.

SPOT GRADES SHOWN ON ENGINEERING PLANS SHOW BEST INTENT WITH AVAILABLE INFORMATION.



HMAC ASPHALT SURFACE COURSE MEDIUM DUTY

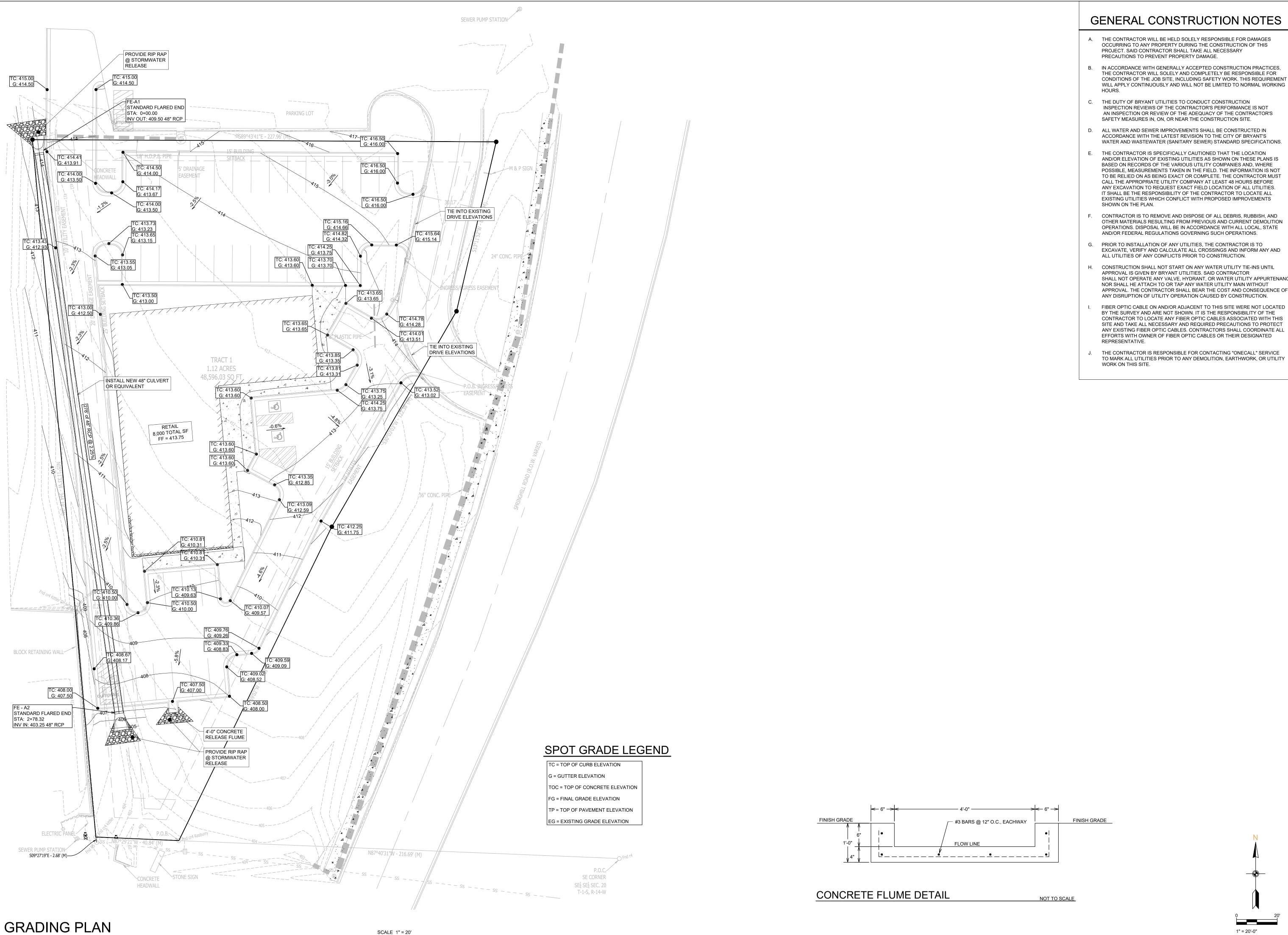


PROJECT NUMBER:

05-08-2024

SITE PLAN

HEET NUMBER:



GENERAL CONSTRUCTION NOTES

B. IN ACCORDANCE WITH GENERALLY ACCEPTED CONSTRUCTION PRACTICES, THE CONTRACTOR WILL SOLELY AND COMPLETELY BE RESPONSIBLE FOR CONDITIONS OF THE JOB SITE, INCLUDING SAFETY WORK. THIS REQUIREMENT WILL APPLY CONTINUOUSLY AND WILL NOT BE LIMITED TO NORMAL WORKING

ACCORDANCE WITH THE LATEST REVISION TO THE CITY OF BRYANT'S

AND/OR ELEVATION OF EXISTING UTILITIES AS SHOWN ON THESE PLANS IS BASED ON RECORDS OF THE VARIOUS UTILITY COMPANIES AND, WHERE POSSIBLE, MEASUREMENTS TAKEN IN THE FIELD. THE INFORMATION IS NOT TO BE RELIED ON AS BEING EXACT OR COMPLETE. THE CONTRACTOR MUST CALL THE APPROPRIATE UTILITY COMPANY AT LEAST 48 HOURS BEFORE ANY EXCAVATION TO REQUEST EXACT FIELD LOCATION OF ALL UTILITIES. IT SHALL BE THE RESPONSIBILITY OF THE CONTRACTOR TO LOCATE ALL EXISTING UTILITIES WHICH CONFLICT WITH PROPOSED IMPROVEMENTS

F. CONTRACTOR IS TO REMOVE AND DISPOSE OF ALL DEBRIS, RUBBISH, AND OTHER MATERIALS RESULTING FROM PREVIOUS AND CURRENT DEMOLITION OPERATIONS. DISPOSAL WILL BE IN ACCORDANCE WITH ALL LOCAL, STATE

EXCAVATE, VERIFY AND CALCULATE ALL CROSSINGS AND INFORM ANY AND

SHALL NOT OPERATE ANY VALVE, HYDRANT, OR WATER UTILITY APPURTENANCE NOR SHALL HE ATTACH TO OR TAP ANY WATER UTILITY MAIN WITHOUT APPROVAL. THE CONTRACTOR SHALL BEAR THE COST AND CONSEQUENCE OF ANY DISRUPTION OF UTILITY OPERATION CAUSED BY CONSTRUCTION.

BY THE SURVEY AND ARE NOT SHOWN. IT IS THE RESPONSIBILITY OF THE CONTRACTOR TO LOCATE ANY FIBER OPTIC CABLES ASSOCIATED WITH THIS SITE AND TAKE ALL NECESSARY AND REQUIRED PRECAUTIONS TO PROTECT ANY EXISTING FIBER OPTIC CABLES. CONTRACTORS SHALL COORDINATE ALL EFFORTS WITH OWNER OF FIBER OPTIC CABLES OR THEIR DESIGNATED

TO MARK ALL UTILITIES PRIOR TO ANY DEMOLITION, EARTHWORK, OR UTILITY

ENGINEERING,

PHILLIP

REVISION:

PROJECT NUMBER:

05-08-2024

GRADING

HEET NUMBER:

C1.2

PLAN












ENGINEERING DOCUMENTS FOR DETAILED GRADING AND DRAINAGE OF THIS AREA OF THE SITE WILL BE SUBMITTED BY ARKANSAS REGISTERED CIVIL ENGINEERS.



ARCHITECT OF RECOR ANDREW F. HICKS

ED COMMERCIAL DEVELOPMENT

EW PROPOSED COMMERCIAL

FOR SUMMERWOOD PARTNERS

-0789

HWY F AND SERINGHILL APEA

andrewhicks architect

NO. DATE

NO.

NO.

ISSUE DATE: 2/27/2024

O. O. SITE VIEWS- AERI


AC101





2 3D View-EXTERIOR FRONT-1





A NEW PROPOSED COMMERCIAL DEVELO

andrewhicks architect

ISSUE DATE:2/27/2024
REVISIONS
NO. DATE

NO.

NO.


NO.

NO.

AC102











2 3D VIEW-EXTERIOR REAR-2



ENGINEERING DOCUMENTS FOR DETAILED GRADING AND DRAINAGE OF THIS AREA OF THE SITE WILL BE SUBMITTED BY ARKANSAS REGISTERED CIVIL ENGINEERS.

ARCHITECT OF RECORD ANDREW F. HICKS

ISSUE DATE: 2/27/2024



May 09, 2024

Colton Leonard Community Development Community development Director cleonard@cityofbryant.com

RE: Springhill Retail

To whom it may concern,

Please accept this letter as our formal request for review and approval of the Springhill Retail development located just south of the Merchants & Farmers Bank property on Springhill Road.

We also are requesting the review and approval of a replat that creates two lots from the current single lot.

This letter accompanies a preliminary civil plan set, architectural renderings, and a replat of the existing lot.

If you have any questions, please give me a call. Sincerely, Phillip Lewis, P.E. 501-350-9840



City of Bryant, Arkansas Community Development 210 SW 3rd Street Bryant, AR 72022 501-943-0943

SIGN PERMIT APPLICATION

Applicants are advised to read the Sign Ordinance prior to completing and signing this form.

The Sign Ordinance is available at www.cityofbryant.com under the Planning and Community


Development tab.


Developme	ent tab.				
Date: 5/1/2024	Note: Electrical Permits may be Required, Please contact the Community Development Office for more information.				
Sign Co. or Sign Owner	Property Owner				
Name L. GOOP WCS Address 701 N. Rey rolds Rd City, State, Zip Boyou AR72022 Phone (501) 653-4444 Alternate Phone	Name Bart Furguson Address 205 progress Wayste City, State, Zip Bryant, AR 72022 Phone (501) 840-2282 Alternate Phone				
GENERAL INFORMATION					
Name of Business 205 Progress W	ay Ste. 100				
Name of Business 205 Progress We Address/Location of sign Practical We	llus Clinic				
Zoning Classification					
Please use following page to provide details on the signs requesting approval. Along with information provided on this application, a Site Plan showing placement of sign(s) and any existing sign(s) on the property is required to be submitted. Renderings of the sign(s) showing the correct dimensions is also required to be submitted with the application. A thirty-five dollar (\$35) per sign payment will be collected at the time of permit issuance. According to the Sign Ordinance a fee for and sign variance or special sign permit request shall be one hundred dollars (\$100). Additional documentation may be required by Sign Administrator.					
READ CAREFULLY BEFORE SIGNING					
and correct. I fully understand that the terms of the Sign Ordinansigns must fully comply with all terms of the Sign Ordinance regar	dless of approval. I further certify that the proposed sign is				

that no sign may be placed in public right of way. I understand that I must comply with all Building and Electrical Codes and that it is my responsibility to obtain all necessary permits.

Use table below to enter information regarding each sign for approval. Please use each letter to reference each sign rendering.

SIGN	Type (Façade, Pole, Monument, other)	(Façade, Pole, (Height, Length, Width) Monument, other)	Sqft (Measured in whole as rectangle)	Height of Sign (Measured from lot surface)		Column for Admin Certifying Approval
				Top of Sign	Bottom of Sign	
Α	self Containt	48"×86"	28	17	13	
В						
С						
E	-					
F						
G						





SIGN PERMIT APPLICATION

Applicants are advised to read the Sign Ordinance prior to completing and signing this form. The Sign Ordinance is available at www.cityofbryant.com under the Planning and Community Development tab.

Date: 5/1/2024		Note: Electrical Permits may be Required, Please contact the Community Development Office for more information.
Sign Co. or Sign Owner	Property Owner	
Name L. Graphics	Name Bart Fr	urguson
Name L. GARWICS Address 70/ N. Rynolds Rd City, State, Zip Squarl, AR72022	Address 3507 /	Market glace
City, State, Zip Squarl AR72022	City, State, Zip	
Phone (501) 653-4444	Phone	manuscriptor and the second se
Alternate Phone	Alternate Phone	
Name of Business EVI e Brooks Address/Location of sign 3507 Market		
Zoning Classification		
Please use following page to provide details on the provided on this application, a Site Plan showing plan property is required to be submitted. Renderings of required to be submitted with the application. At the collected at the time of permit issuance. According special sign permit request shall be one hundred do required by Sign Administrator.	acement of sign(s) and a f the sign(s) showing th irty-five dollar (\$35) per to the Sign Ordinance a	any existing sign(s) on the e correct dimensions is also sign payment will be fee for and sign variance or
READ CAREFULLY BEFORE SIGNING I	ace supersede the Sign Admir	histrator's approval and that all
signs must fully comply with all terms of the Sign Ordinance rega authorized by the owner of the property and that I am authorize		

that no sign may be placed in public right of way. I understand that I must comply with all Building and Electrical Codes and that it is my responsibility to obtain all necessary permits.

Use table below to enter information regarding each sign for approval. Please use each letter to reference each sign rendering.

SIGN	Type (Façade, Pole, Monument, other)	Dimensions (Height, Length, Width)	Sqft (Measured in whole as rectangle)	(Measured f	t of Sign rom lot surface)	Column for Admin Certifying Approval
				Top of Sign	Bottom of Sign	
Α	Wall mount Channel letter	124"×30"	28	16	13.5	
8						
С	A ANALY, AND THE PROPERTY AND ANALY AND ANALY AND PROPERTY AND ANALYSIS ANALYSIS AND ANALYSIS ANALYSIS AND ANALYSIS AND ANALYSIS AND ANALYSIS AND ANALYSIS AND AN					
E	Additional is notice to the second se					
F	and makes the second of the second processes of the second	and annual service, year, appropriate spr. An apply A. p. and public service and an Antherior Service annual annua		A SOLICATION PROPERTY AND ADMINISTRATION OF THE PARTY AND ADMI		
G						

20 feet

124 in

Evie Brooks





SIGN PERMIT APPLICATION

Applicants are advised to read the Sign Ordinance prior to completing and signing this form. The Sign Ordinance is available at www.cityofbryant.com under the Planning and Community Development tab.

04/30/24 Date:	Note: Electrical Permits may be Required, Please contact the Community Development Office for more information.					
Sign Co. or Sign Owner	Property Owner					
Name ARKANSAS SIGN & NEON	Name SPLASH CAR WASH					
Address 8525 DISTRIBUTION DR	Address 107 BRYANT AVE					
City, State TipTLE ROCK, AR 72209	City, State, Zip BRYANT AR					
501-562-3942 Phone	Phone					
Email Address_lora@arkansassign.com	Email Address <u>AMIDDLETON@MIDDLETONINC.COM</u>					
GENERAL INFORMATION SPLASH CAR WASH Name of Business						
Address/Location of sign 107 BRYANT AVE, BRYA	ANT AR					
Zoning Classification						

Please use following page to provide details on the signs requesting approval. Along with information provided on this application, a Site Plan showing placement of sign(s) and any existing sign(s) on the property is required to be submitted. Renderings of the sign(s) showing the correct dimensions is also required to be submitted with the application. A thirty-five dollar (\$35) per sign payment will be collected at the time of permit issuance. According to the Sign Ordinance a fee for and sign variance or special sign permit request shall be one hundred dollars (\$100). Additional documentation may be required by Sign Administrator.

and correct. I fully understand that the terms of the Sign Ordinance supersede the Sign Administrator's approval and that all signs must fully comply with all terms of the Sign Ordinance regardless of approval. I further certify that the proposed sign is authorized by the owner of the property and that I am authorized by the property owner to make this application. I understand

READ CAREFULLY BEFORE SIGNING

that no sign may be placed in public right of way. I understand that I must comply with all Building and Electrical Codes and that it is my responsibility to obtain all necessary permits.

Use table below to enter information regarding each sign for approval. Please use each letter to reference each sign rendering.

SIGN	Type (Façade, Pole, Monument, other)	Dimensions (Height, Length, Width)	Sqft (Measured in whole as rectangle)		t of Sign om lot surface)	Column for Admin Certifying Approval
				Top of Sign	Bottom of Sign	
А	WALL	48" X 131"	43.5	16'	12'	
В						
С		JOB (COST 4	850.00		
Е						
F						
G						



City of Bryant, Arkansas

Community Development 210 SW 3rd Street Bryant, AR 72022 501-943-0943

SIGN PERMIT APPLICATION

Applicants are advised to read the Sign Ordinance prior to completing and signing this form. The Sign Ordinance is available at savv.orgotheyan.com under the Planning and Community Development tab.

Date: 4-24-24

Note: Electrical Permits may be Required, Please contact the Community Development Office for more information.

Sign Co. or Sign Owner

Name SOUTHPAW DESIFIES

Address 406 HWY5 N

City, State, Zip BENTON 4R 72019

Phone 501-563-4725

Email Address south pow designs of yahoo.com

Property Owner

Name MIKE YAFAI

Address 319 BRYANT AUC

City, State, Zip BRYANT, AR

Phone 501-615-3327

Email Address EmpIRE WHOLESALE 3 BOD Egmail.com

GENERAL INFORMATION

Name of Business EMPIRE VAPE + TOBACKED

Address/Location of sign 319 BRYANT AVE BRYANT AR

Zoning Classification

Please use following page to provide details on the signs requesting approval. Along with information provided on this application, a Site Plan showing placement of sign(s) and any existing sign(s) on the property is required to be submitted. Renderings of the sign(s) showing the correct dimensions is also required to be submitted with the application. A thirty-five dollar (\$35) per sign payment will be collected at the time of permit issuance. According to the Sign Ordinance a fee for and sign variance or special sign permit request shall be one hundred dollars (\$100). Additional documentation may be required by Sign Administrator.

READ CAREFULLY BEFORE SIGNING

I do be described, do hereby certify that all information contained within this application is true and correct. I fully understand that the terms of the Sign Ordinance supersede the Sign Administrator's approval and that all signs must fully comply with all terms of the Sign Ordinance regardless of approval. I further certify that the proposed sign is authorized by the owner of the property and that I am authorized by the property owner to make this application. I understand

that no sign may be placed in public right of way. I understand that I must comply with all Building and Electrical Codes and that it is my responsibility to obtain all necessary permits.

Use table below to enter information regarding each sign for approval. Please use each letter to reference each sign rendering.

SIGN	Type (Façade, Pole, Monument, other)	Dimensions (Height, Length, Width)	Sqft (Measured in whole as rectangle)	Height (Measured fro	Column for Admin Certifying Approval	
				Top of Sign	Bottom of Sign	, , ,
Α	STOREFRONT	21 × 51	18 FT	113 "	20 H	
В						
С						
E						
F						
G						



Rendering

Project: Empire Vape- Bryant, AR

Description: Exterior channel and dimensional letters

Date:

Artwork Approved By:

		MOMS	
	2' × 9'	EMPIRE STIOLS	A
28'		DISCOL	
	10" X 10'	DISCOUNT TOBACCO	
		=	

Southpaw Designs. All rights reserved. Any unauthorized usage, duplication of or any reasonable likeness thereof shall be considered infringement *NOTICE: All designs, structural and installation engineering ideals and original artwork and applications thereof are the intellectual property of and proper legal recourse will be taken upon all parties involved in design, production, construction, installation and display in any form.

REDGERIDG

Signs of all Kinds
Designs
medynos

(201) 263-4725

Artwork Approved By:

Date:

southpawdesigns@yahoo.com

Description: Roadside sign concept Project: Empire Vape- Bryant



and proper legal recourse will be taken upon all parties involved in design, production, construction, installation and display in any form. Southpaw Designs. All rights reserved. Any unauthorized usage, duplication of or any reasonable likeness thereof shall be considered infringement *NOTICE: All designs, structural and installation engineering ideals and original artwork and applications thereof are the intellectual property of

*NOTICE: All designs, structural and installation engineering ideals and original artwork and applications thereof are the intellectual property of Southpaw Designs. All rights reserved. Any unauthorized usage, duplication of or any reasonable likeness thereof shall be considered infringement and proper legal recourse will be taken upon all parties involved in design, production, construction, installation and display in any form.



Project: Empire Vape- Bryant Description: Roadside sign concept

575 N. East St. Benton, AR. 72075 (501) 563-4725 southpawdesigns@yahoo.com

ebniX lls to engig

wingdynos

Date:

Artwork Approved By:

Rendering