

Bryant Development and Review Committee Meeting

Boswell Municipal Complex - City Hall Conference Room

210 SW 3rd Street

Date: April 28, 2022 - Time: 9:00 AM

Call to Order

Old Business

New Business

1. Medic Sleep Care - 3348 Main St - Sign Variance

Sign Studio - Requesting Recommendation for Sign Variance Approval

- <u>0543-APP-02.pdf</u>
- <u>0543-APP-01.pdf</u>

2. Andres Gardens PUD - Replat

Rasbury Surveying - Requesting Approval for Replat of Lots A and B

- <u>0547-APP-02.pdf</u>
- <u>0547-APP-01.pdf</u>

3. Hurricane Heights Lots 2-3 - Replat

Rasbury Surveying - Requesting Recommendation for Approval of Replat

• <u>0548-PLN-01.pdf</u>

4. 304 Reynolds Road - Parking Lot Addition

Hope Consulting - Requesting Approval for Site Plan

- 0533-CPLN-01.pdf
- <u>0533-PLN-03.pdf</u>

5. 3707 Mt. Carmel Road - Replat

Hope Consulting - Requesting Recomendation for Approval of Replat

• 0544-PLN-01.pdf

6. Cornerstone Montessori Christian Academy - Site Plan

Hope Consulting - Requesting Approval of Site Plan for Temporary Buildings

• <u>0545-PLN-01.pdf</u>

7. Midland Road Duplexes - Midland Farms Subdivision

Hope Consulting - Requesting Discussion

- <u>0546-PLN-02.pdf</u>
 <u>0546-PLN-01.pdf</u>

Staff Approved

Permit Report

Adjournments

City of Bryant 210 SW 3rd Street Bryant, AR 72022

Variance Request - Medic Sleep Care - 3348 Main Street #300

I am requesting a variance for sign code Section 3.06 Signs in Commercial C-2 Districts. The code states that one facade sign is allowed per business. This sign shall not exceed two square feet for each one linear foot of building facade fronting a public street, and is to be mounted on the building wall. For businesses on corner lots, side walls facing public streets may have one additional façade sign subject to the same restrictions noted in this paragraph.

There was a mixup in our office where a previous version of the sign design was exported for production that wasn't the sign that was permitted. The sign size that was installed was 60" x 186" which comes out to 77.5 square feet. According to the ordinance the maximum square footage would be 60 square feet.

If signage allowance was calculated from actual sign area covered, the total square footage would be 58.6. We are not asking the variance committee to change the ordinance, just the method used to calculate the square footage. If the City of Bryant doesn't count the square footage as 58.6, then we are formally requesting a variance for a larger sign. Either of these would save our client from having to purchase a new sign.

The signage that was installed is not out of place for that shopping center. The swoosh part of the logo is what is causing the square footage to be higher because of the rectangle method of calculation.

In closing, if we can draw rectangles around the logo and the actual text, the signage would be in the allowable square footage. We are asking for the city's consideration of this calculation or a variance for the larger sign.

Thank you for your time and consideration.

Matt Reese, COO Brandon Hoover, Art Director Sign Studio 204 Jane Place Lowell, AR 72745 479-250-4844



APPROVED:

Medic Sleep Care - Channel Letters

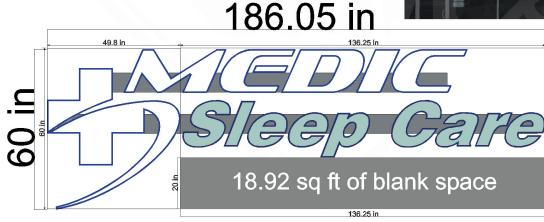
Job #: 369 Sales Rep:

DESIGNER: Brandon PROOF DATE: 4/7/2022

PLEASE CONFIRM ALL PROOF SPECS ARE ACCURATE. IT IS YOUR RESPONSIBILITY TO CHECK FOR ANY AND ALL ERRORS. WE ARE NOT RESPONSIBLE FOR ERRORS AFTER APPROVAL. ANY ADDITIONS OR CORRECTIONS AFTER PROOF APPROVAL WILL BE AT CUSTOMER'S EXPENSE.

Type: LED Channel Letters Size: 60" x 186.05" Material: aluminum, acrylic/lexan, LEDs, vinyl Color: full color Quantity: 1 Notes: Sq footage of signage using rectangle method = 77.5 Sq footage of actual signage area = 58.6 Allowable square footage = 60

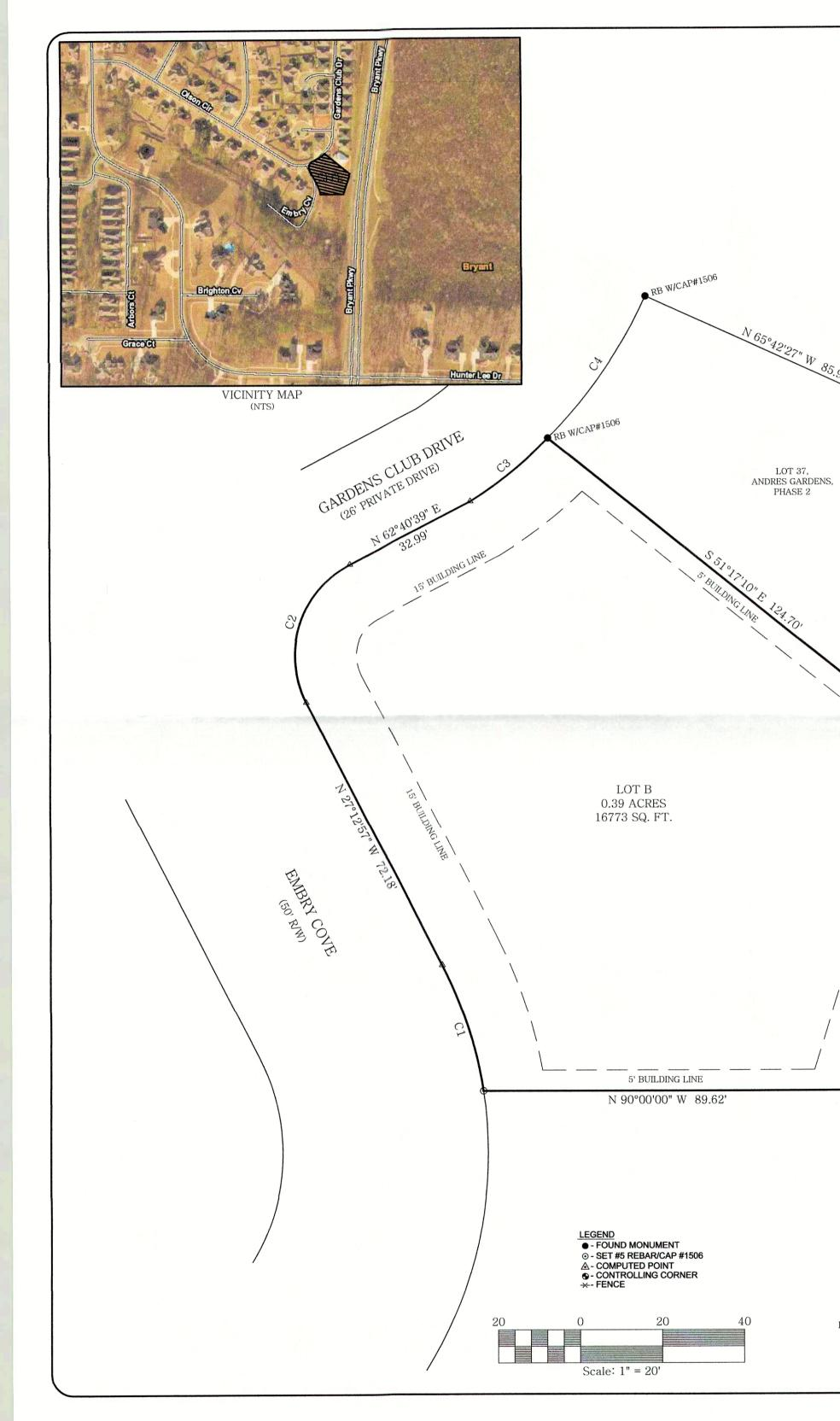




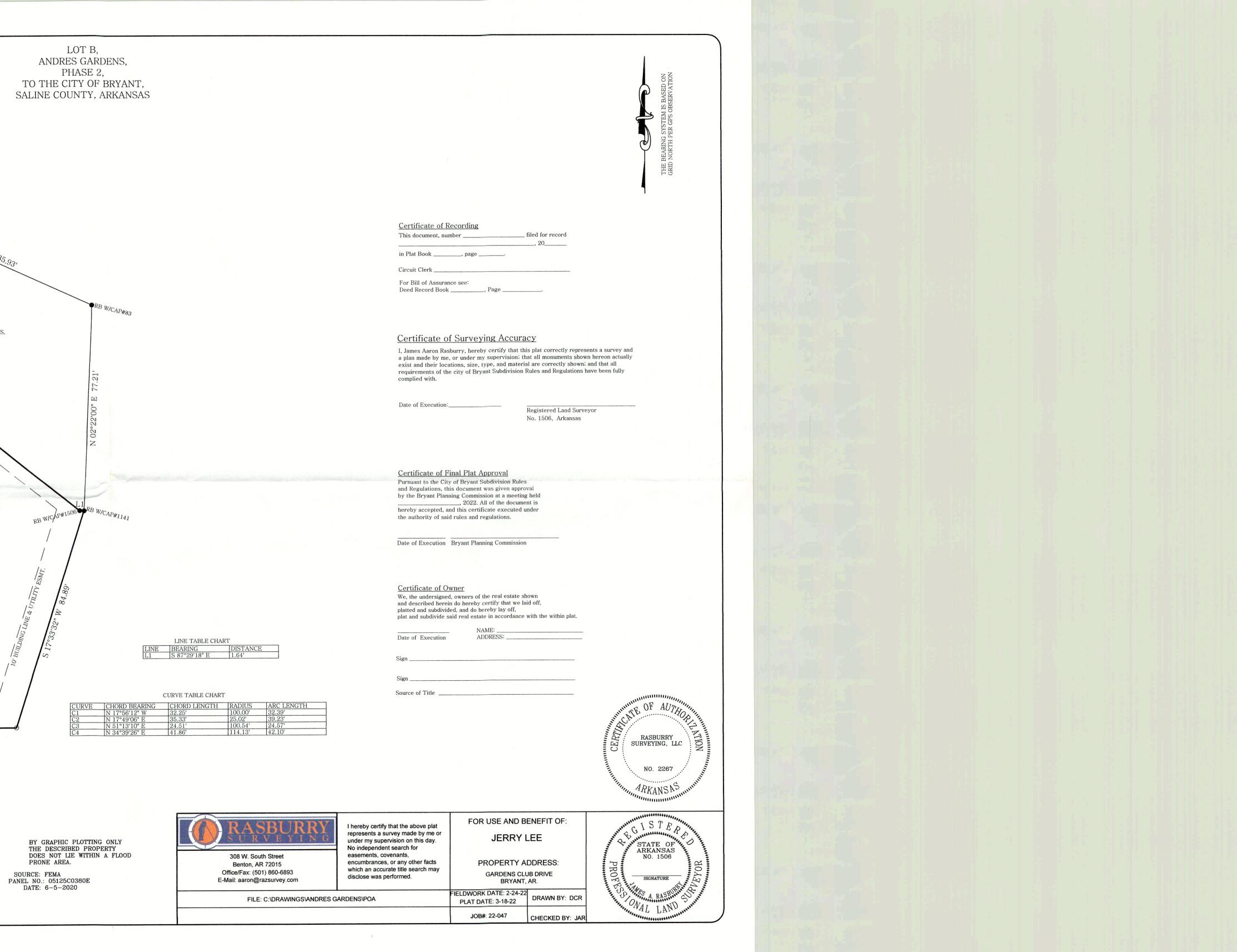






THIS DRAWING OR ANY COPY IS THE PROPERTY OF SIGN STUDIO UNLESS PURCHASED OR WRITTEN CONSENT FROM SIGN STUDIO

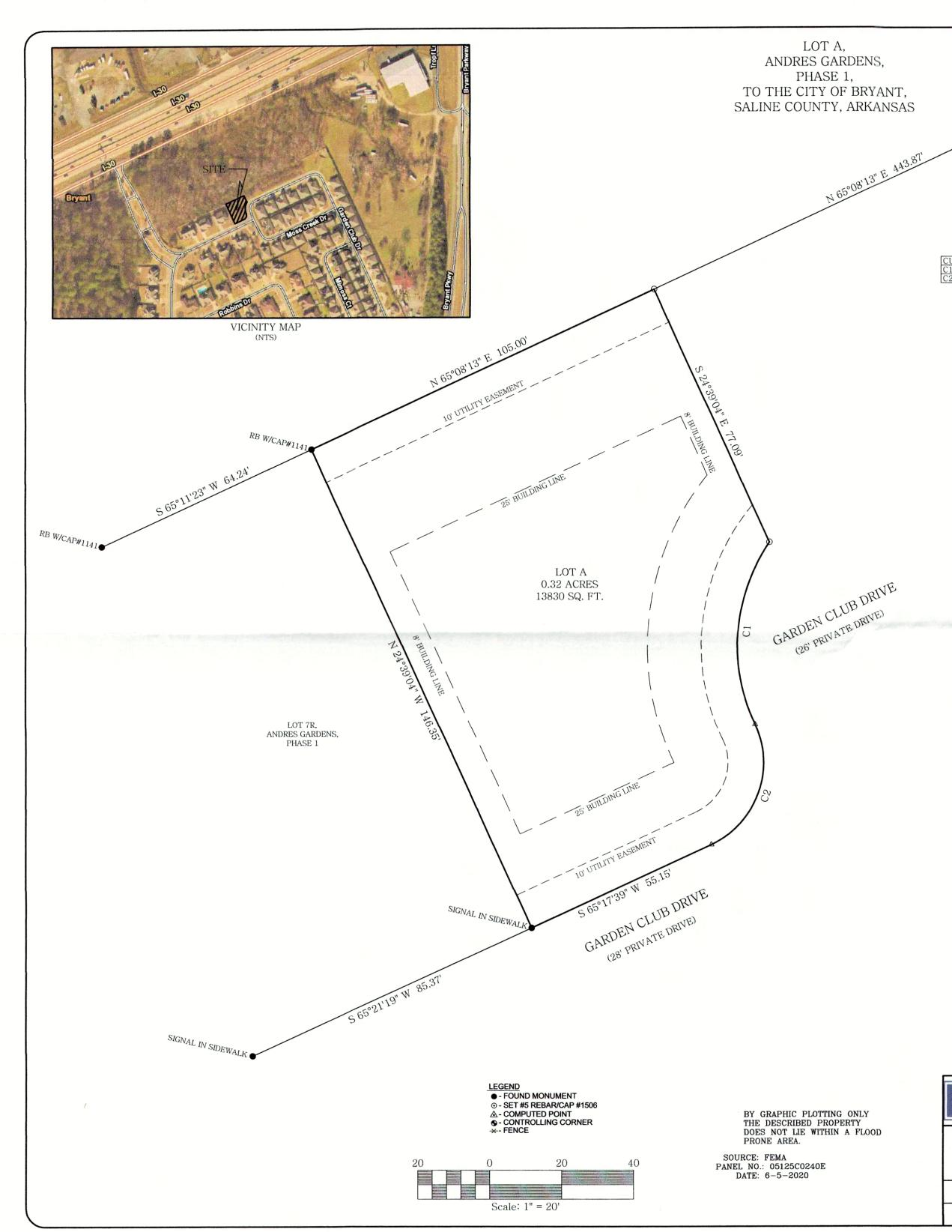


ANDRES GARDENS, PHASE 2, TO THE CITY OF BRYANT, SALINE COUNTY, ARKANSAS

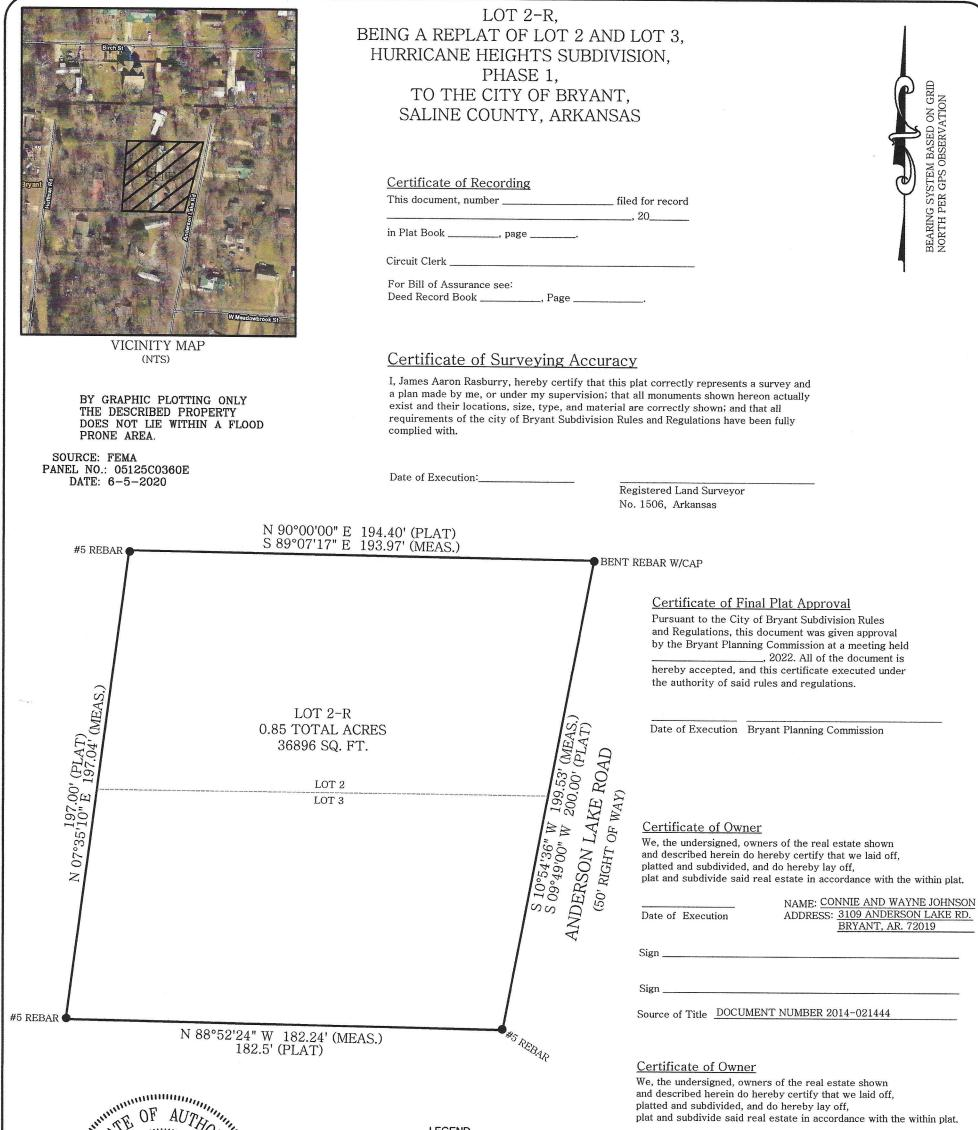








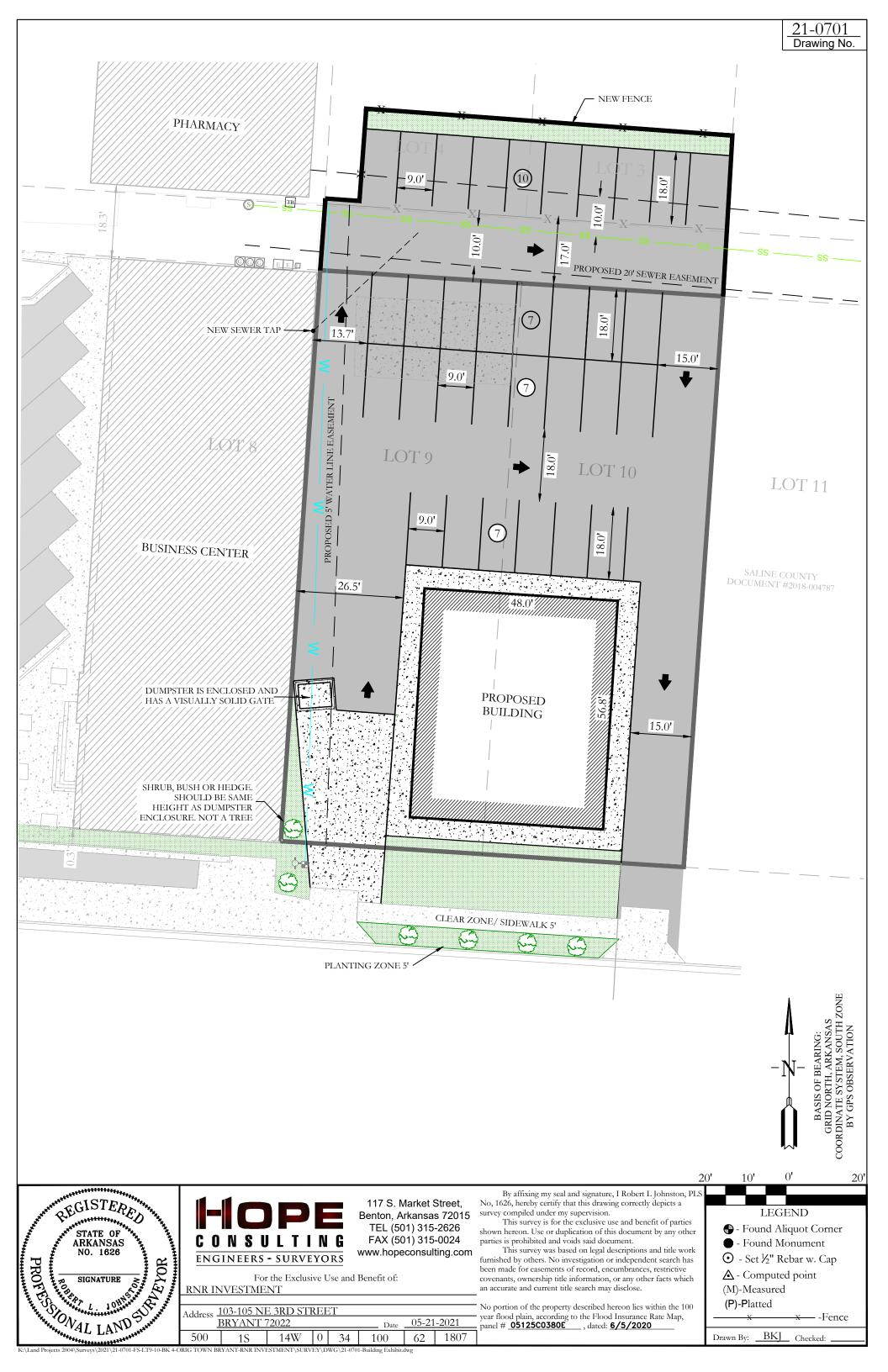
#4 REF	3AR			
C1 S 04°36'54" W 51.01' 50	ADIUS ARC LENGTH 0.50' 53.48' 4.93' 39.30'			THE BEARING SYSTEM IS BASED ON GRID NORTH PER GPS OBSERVATION
		imber fil , page ince see:	ed for record _, 20	
	I, James Aaron Ras a plan made by me exist and their loc	of Surveying Accurac sburry, hereby certify that this e, or under my supervision; that sations, size, type, and material he city of Bryant Subdivision Ru	plat correctly represen all monuments shown are correctly shown; a	hereon actually nd that all
	Pursuant to the Cit and Regulations, th by the Bryant Plan hereby accepted, a the authority of sai	Re	eld is	or
	and described here platted and subdivide plat and subdivide s Date of Execution Sign Sign	d, owners of the real estate show in do hereby certify that we laid ded, and do hereby lay off, said real estate in accordance wi NAME:	off, th the within plat.	RASBURRY SURVEYING, LLC NO. 2267
		FOR USE AND BEI		were the summer of the state
308 W. South Street Benton, AR 72015 Office/Fax: (501) 860-6893 E-Mail: aaron@razsurvey.com	I hereby certify that the above plat represents a survey made by me or under my supervision on this day. No independent search for easements, covenants, encumbrances, or any other facts which an accurate title search may disclose was performed.	JERRY LE PROPERTY ADI GARDENS CLUB BRYANT, AI FIELDWORK DATE: 2-24-22	DRESS: DRIVE	PROF BIGNATURE PROF BIGNATURE A. ENSPIREMENT A. ENSPIREME



BEARING SYSTEM BASED ON GRID NORTH PER GPS OBSERVATION

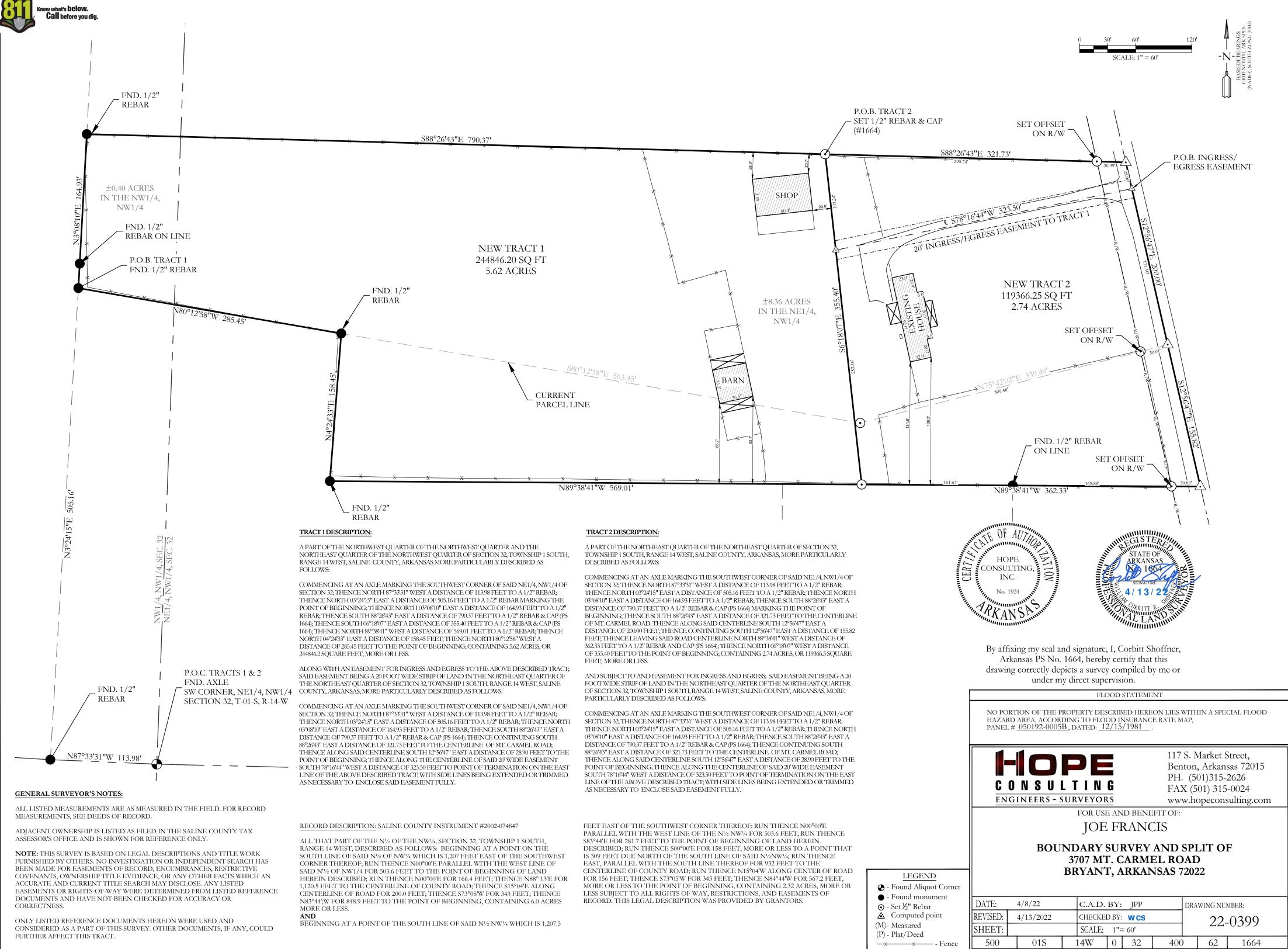
J

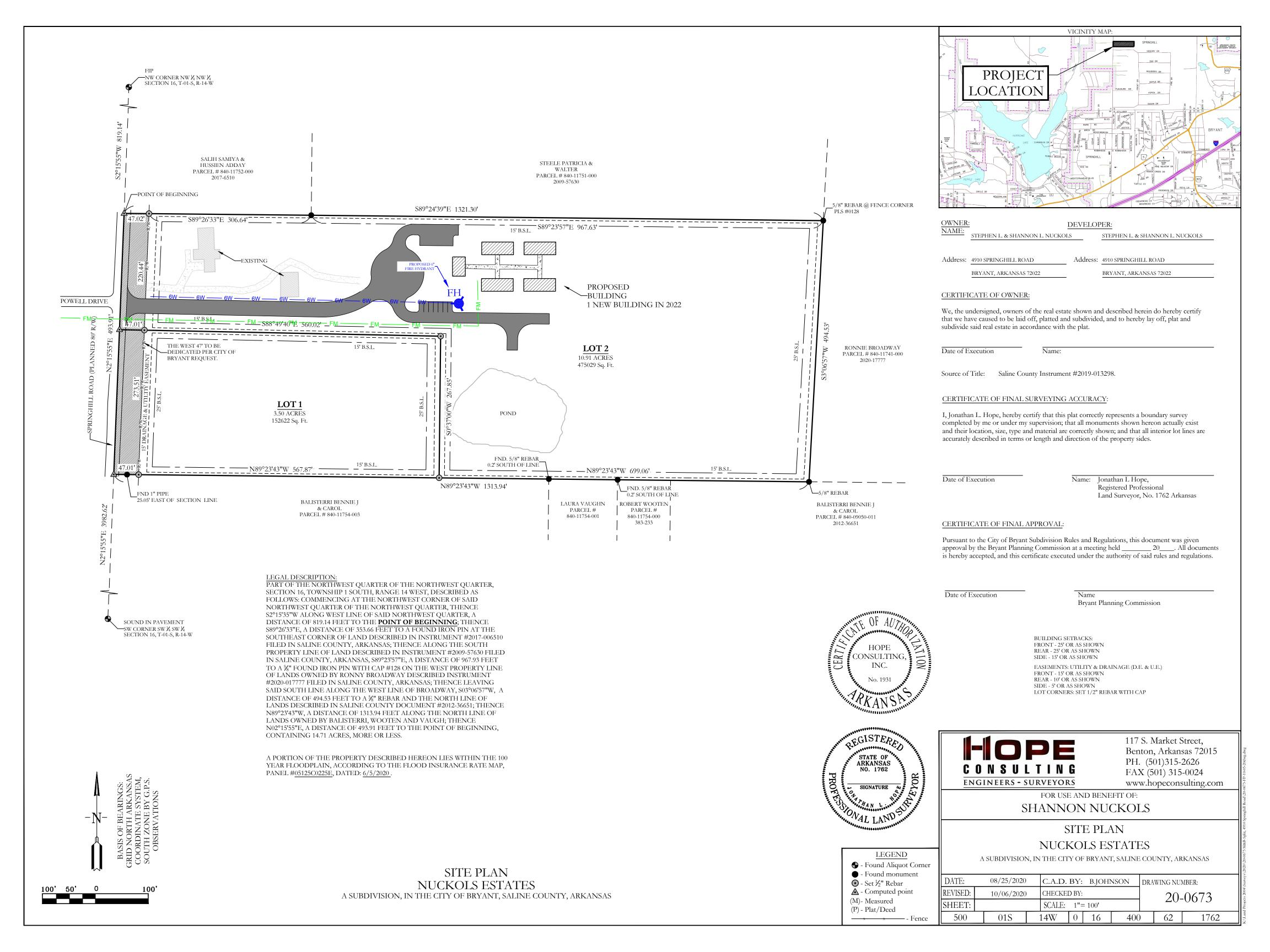
RASBURRY E SURVEYING, LLC	▲- COMPUT	EBAR/CAP #1506 ED POINT LLING CORNER	Date of Execution	NAME: CONNIE AND WAYNE JOHNSON ADDRESS: <u>3117 ANDERSON LAKE RD.</u> BRYANT, AR. 72019
NO. 2267	40 0 4 Scale: 1" = 40'	0 80	SignSource of Title _DOCUI	MENT NUMBER 2021-012065
308 W. South Street Benton, AR 72015 Office/Fax: (501) 860-6893 E-Mail: aaron@razsurvey.com	I hereby certify that the above plat represents a survey made by me or under my supervision on this day. No independent search for easements, covenants, encumbrances, or any other facts which an accurate title search may disclose was performed.	FOR USE AND B CONNIE JOH PROPERTY A 3109 & 3117 AP LAKE ROAD BRYA	INSON DDRESS: NDERSON	PROFESSIONATURE
FIELD WORK DATE: 2-20-22 PLAT DATE:3-10-22			DRAWN BY: DCR	A RASEURATION OF THE AREA THE AND A RASEURATION OF THE AND A RASEURATIO
FILE: C:\DRAWINGS\HURRICANEHEIGHTS	LOT 2 AND 3 REPLAT	JOB #: 22-037	CHECKED BY: JAR	The ALLAND





			BASIS OF BEARING: GRID NORTH, ARKANSAS COORDINATE SYSTEM, SOUTH ZONE BY GPS OBSERVATION
		2	0' 10' 0' 20'
PROT PROT	Image: Consulting consultation of the exclusive Use and Benefit of: 117 S. Market Street, Benton, Arkansas 72015 TEL (501) 315-2626 TEL (501) 315-2626 FAX (501) 315-0024 www.hopeconsulting.com For the Exclusive Use and Benefit of: RNR INVESTMENT Address 103-105 NE 3RD STREET BRYANT 72022 Date 05-21-2021 500 1S 14W 0 34 100 62 1807	By affixing my seal and signature, I Robert L Johnston, PLS No, 1626, hereby certify that this drawing correctly depicts a survey compiled under my supervision. This survey is for the exclusive use and benefit of parties shown hereon. Use or duplication of this document by any other parties is prohibited and voids said document. This survey was based on legal descriptions and title work furnished by others. No investigation or independent search has been made for easements of record, encumbrances, restrictive covenants, ownership title information, or any other facts which an accurate and current title search may disclose. No portion of the property described hereon lies within the 100 year flood plain, according to the Flood Insurance Rate Map, panel # <u>05125C0380E</u> , dated: <u>6/5/2020</u>	LEGEND ● - Found Aliquot Corner ● - Found Monument ● - Set ½" Rebar w. Cap ▲ - Computed point (M)-Measured (P)-Platted <u>x</u> - Fence Drawn By: <u>BKJ</u> Checked:

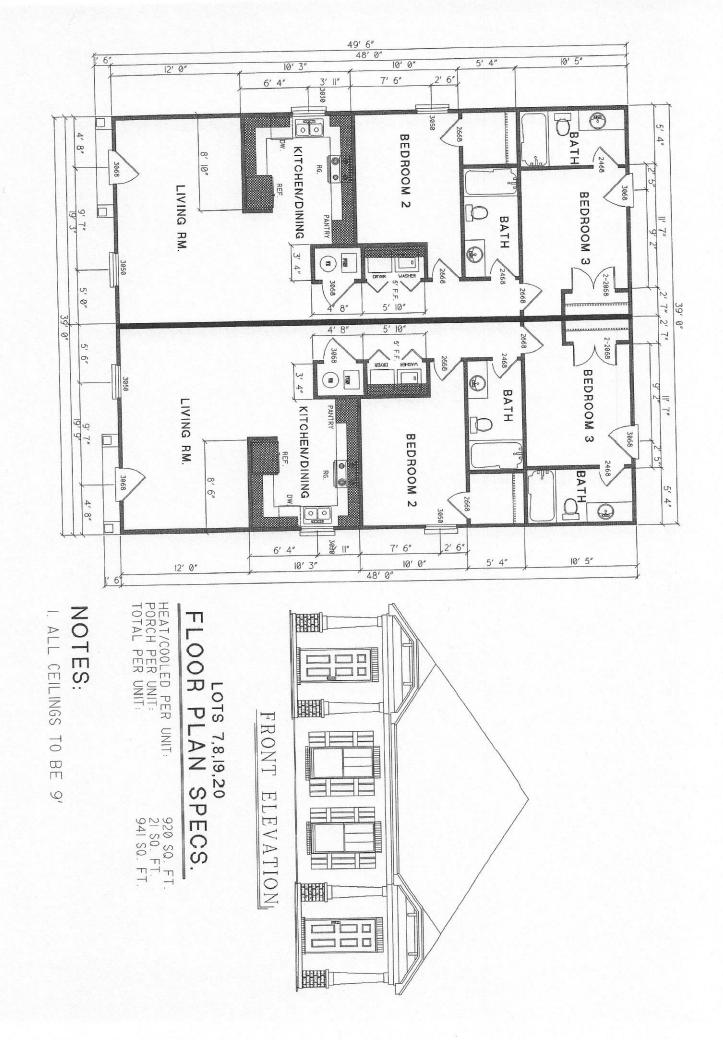


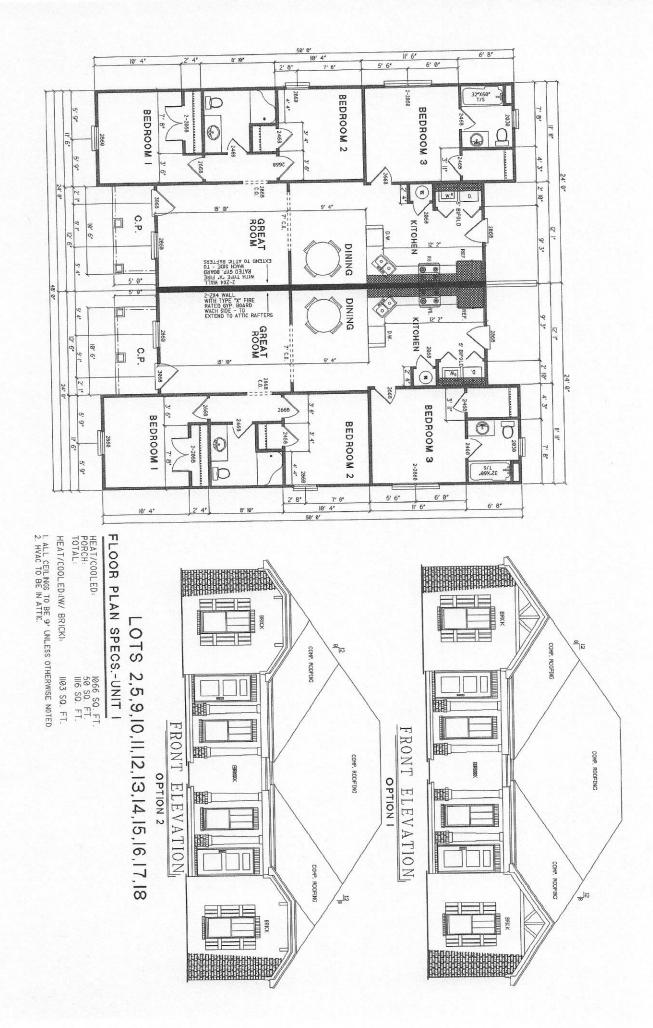


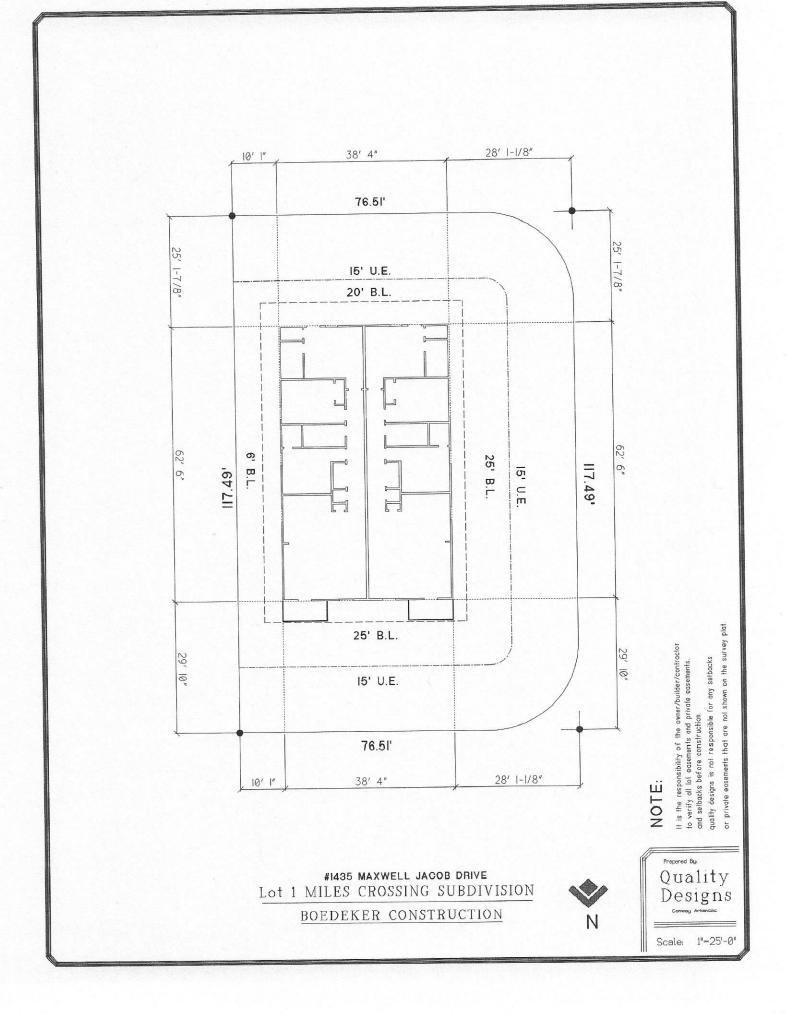


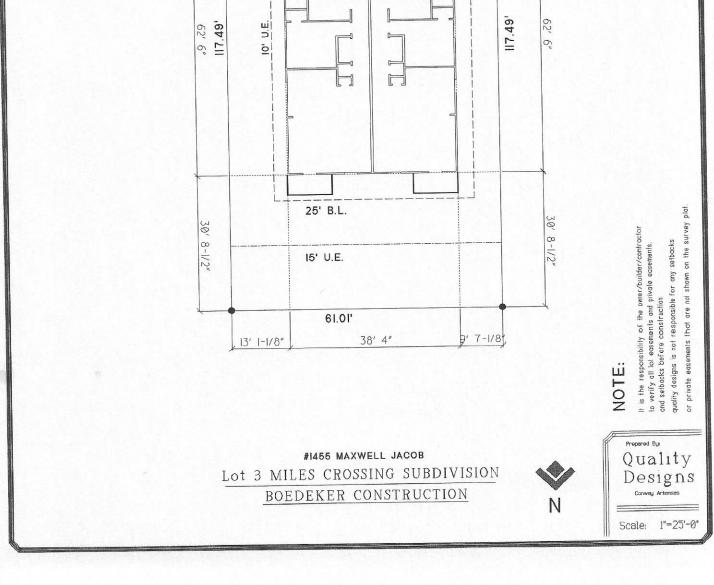


HEAT/COOLED PER UNIT W/BRICK: 1205 SQ. FT.









 13' 1-1/8"
 38' 4"
 9' 7-1/8"

 61.01'
 61.01'

 24' 3'
 15' U.E.

 20' B.L.
 38' 4"

 62' 6'
 10'

 10'
 10'

 10'
 10'

 10'
 10'

 10'
 10'

 10'
 10'

 10'
 10'

 10'
 10'

 10'
 10'

 10'
 10'

 10'
 10'

 10'
 10'

 10'
 10'

 10'
 10'

 10'
 10'

 10'
 10'

 10'
 10'

 10'
 10'

 10'
 10'

 10'
 10'

 10'
 10'

 10'
 10'

 10'
 10'

 10'
 10'

 10'
 10'

 10'
 10'

 10'
 10'

 10'
 10'

 10'
 10'

 10'
 10'

 10'
 10'

 10'
 10'

 10'
 10'

 10'
 10'

 10'
 10'

 10'
 10'

 10'

