

Bryant Development and Review Committee Meeting

Boswell Municipal Complex - City Hall Conference Room

210 SW 3rd Street

Date: 02-17-2022 - Time: 9:00 AM

Call to Order

Old Business

New Business

1. Church's Chicken - 1901 N. Reynolds Road

Kimmley Horn - Requesting Recommenation of Approval for Replat

- <u>0527-LTR-01.pdf</u>
- <u>0527-PLN-01.pdf</u>
- <u>0527-APP-01.pdf</u>

2. Crosspointe Park - Farmers Market

Ryan Ingold - Requesting Approval for Farmers Market at Park

- <u>0528-PLN-02.pdf</u>
- <u>0528-PLN-01.pdf</u>

Staff Approved

3. Casey's Marketing Company - Sign Permit

Condray Signs - Requesting Sign Permit Appoval - STAFF APPROVED

• <u>0525-APP-01.pdf</u>

Permit Report

Adjournments

Kimley »Horn

February 8, 2022

Planning Commission City of Bryant 210 SW 3rd Street Bryant, AR 72022

RE: Church's Chicken Replat – Letter to Planning Commission

To Whom it May Concern:

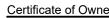
Kimley-Horn and Associates is submitting on behalf of Ampler Development to replat Lot 2 of the 10 Fitness Subdivision that will be located at 1901 N Reynolds Road. The replat is necessary to abandon an existing 20' sewer easement (B. 55, P. 16-18) for a portion of a sewer line that is no longer in place. The replat will also establish a proposed 20' utility easement on an eight-inch sanitary sewer that is currently in place, as well as, a 15' utility easement for a water line extension that will be utilized for domestic and irrigation services and public fire hydrant.

Please contact me at (210) 321-3433 or matthew.gatto@kimley-horn.com should you have any questions or concerns.

Sincerely,

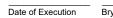
Matt Gatto, EIT. Project Manager

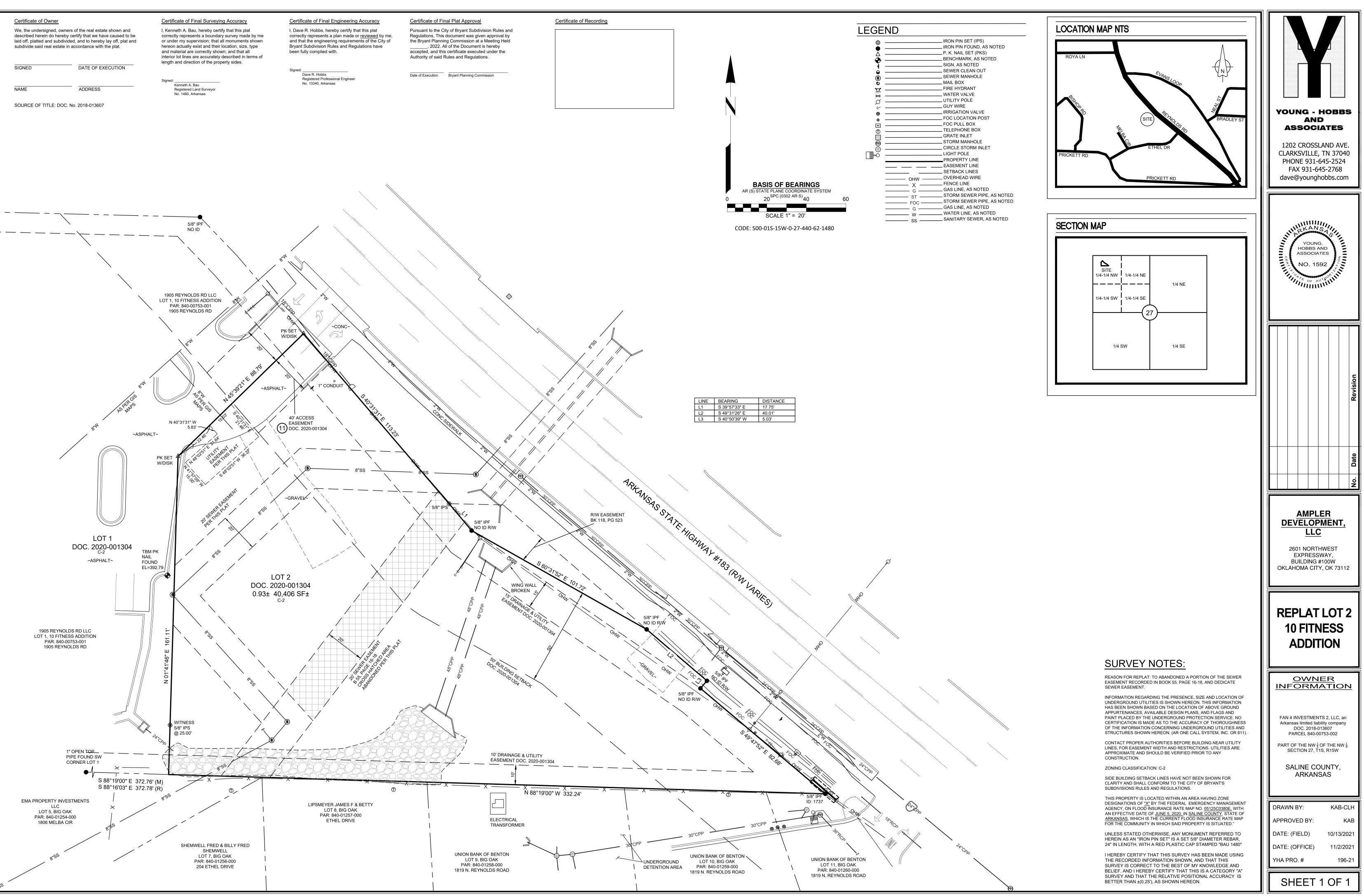
210 541 9166



We, the undersigned, owners of the real estate shown and

I, Dave R. Hobbs, hereby certify that this plat







Subdivision Replat Checklist

Approved by Bryant Planning Commission

Instructions

The attached checklist must be completed by the property owner and must be submitted along with the Plat Plan and other specified documentation for review and approval by the Planning Commission. The owner may not begin developing the property until the Replat plan is approved.

<u>No changes or alterations can be made to the approved Plat Plan</u> without Planning Commission approval.

Fees due to City of Bryant upon submission of Final Re-Plat application

• \$25.00 + \$1.00 per lot - for Plat review

Planning Commission requires that you furnish the City of Bryant with a copy of the amended recorded plat within one month of approval.

City of Bryant Subdivision Replat Checklist

Subdivision Name _

Contact Person Matt Gatto, EIT

Phone 210-321-3433

Mailing Address 601 NW Loop 410, STE 350, San Antonio, TX 78216

I. BASIC INFORMATION NEEDED ON THE PLAT

- ▲ 1. Name of Subdivision
- ▲ 2. Name and Address of owner of Record
- A 3. Date of Survey
- ▲ 4. Vicinity map locating streets, highways, section lines, railroad, schools, & parks within ½ mile
- S. New lot and block numbers
- ▲ 6. Lot area in square feet
- ▲ 7. Lot lines with appropriate dimensions
- ▲ 8. Building setback lines
- ▲ 9. Certificate of Surveying Accuracy
- 10. Certificate of Owner
- ▲ 11. Certificate of Final Plat Approval
- 12. Certificate of Recording
- ▲ 13. Show scale (not less than 1" = 100')
- ▲ 14. North Arrow
- 15. Show Title block
- ▲ 16. Layout of all proposed streets including traffic control devices (stop signs, speed limit, etc.)
- 17. Layout of all proposed sidewalk systems
- 18. Layout identifies any FEMA flood plain and flood way property within the 100-year flood elevation. (Provide Corp of Engineers 404 Permit if required)
- ▲ 19. Drainage easements for stormwater run-off and detention giving dimensions, locations, and purpose
- ▲ 20. Any proposed open space must be shown
- ▲ 21. Show the direction and flow of all water courses entering the tract
- ▲ 22. Show the direction and flow of all water courses leaving the tract

III. FINAL PLAT ATTACHMENTS

(APPLICATION WILL NOT BE ACCEPTED UNTIL ALL ATTACHMENT REQUIREMENTS ARE MET)

- ▲ 23. Letter to Planning Commission stating your request
- ▲ 24. Completed Checklist
- ▲ 25. 20 copies of current lot Plan (folded)
- ▲ 26. 20 copies of Final replat Plan (folded) that includes vicinity map (minimum size 17" X 34" paper)
- ▲ 27. Check for \$25.00 + \$1.00 per lot for final Subdivision Replat fee

I HAVE COMPLIED WITH THE REQUIREMENTS LISTED ABOVE AND HAVE CHECKED ALL OF THE BOXES ON THE CHECKLIST WHICH APPLY TO THIS PROJECT SUBMITTAL.

Owner Signature H. B.J.

Engineer Signature

on behalf of Chris Rogers, PE

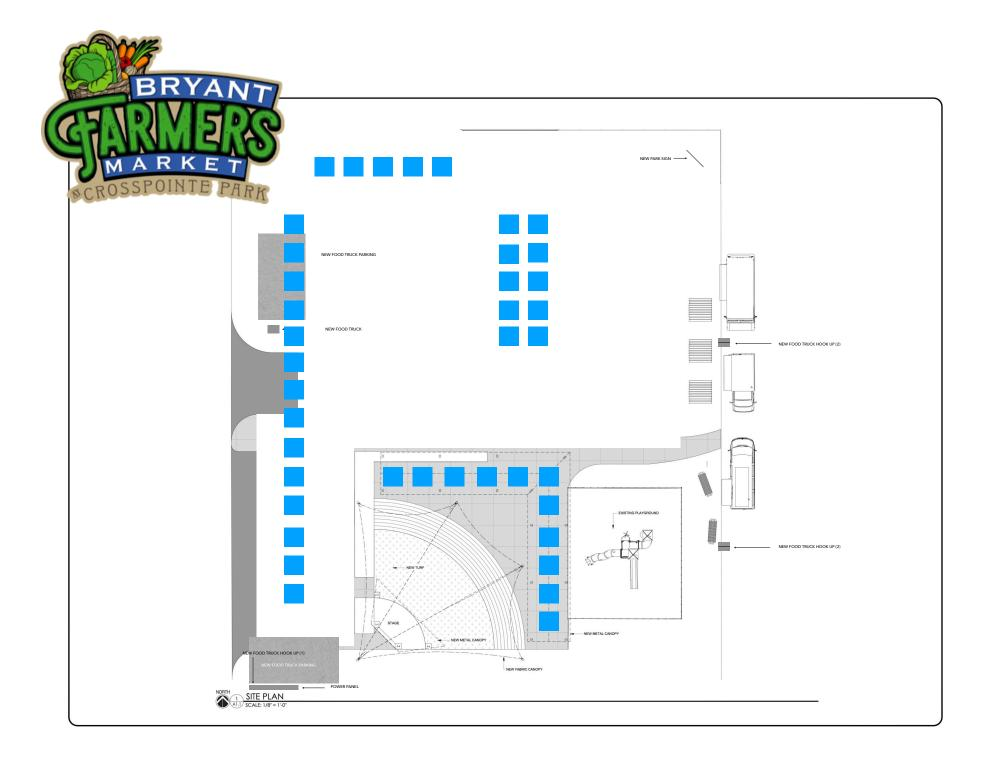
PROPOSED PATH

RESTROOMS

PROPOSED PORCH

NEW AWNING

NW THIRD ST





City of Bryant, Arkansas Community Development 210 SW 3rd Street Bryant, AR 72022 501-943-0943

APPROVED 1 Sign, All Others are Existing Cabinet Face Changes. CX 2/10/2022

SIGN PERMIT APPLICATION

Applicants are advised to read the Sign Ordinance prior to completing and signing this form. The Sign Ordinance is available at <u>www.citvofbryant.com</u> under the Planning and Community Development tab.

Date: 01 28 2022		Note: Electrical Permits may be Required, Please contact the Community Development Office for more information.
Sign Co. or Sign Owner	Property Owner	
Name CONDIVAL SIANS	Name Casey's Ma	urketing Co
Address 1107 E. Haveling	Address ISE Con	venience. Blud
City, State, Zip <u>Pine Bluff AP</u> 11601	City, State, Zip Anke	NY, 1A 50021
Phone 810-534-5210	Phone 515 - 965	
Email Address Emma a Condivary Signs: com	Email Address	. <u>clark@casey</u> 5.com
GENERAL INFORMATION		
Name of Business		
Address/Location of sign 2301 D. Rein	nolds Rd	
Zoning Classification		

Please use following page to provide details on the signs requesting approval. Along with information provided on this application, a **Site Plan showing placement of sign(s) and any existing sign(s) on the property is <u>required</u> to be submitted. Renderings of the sign(s) showing the correct dimensions is also** <u>required</u> to be submitted with the application. A thirty-five dollar (\$35) per sign payment will be collected at the time of permit issuance. According to the Sign Ordinance a fee for and sign variance or special sign permit request shall be one hundred dollars (\$100). Additional documentation may be required by Sign Administrator.

READ CAREFULLY BEFORE SIGNING

I ACC Structure do hereby certify that all information contained within this application is true and correct. I fully understand that the terms of the Sign Ordinance supersede the Sign Administrator's approval and that all signs must fully comply with all terms of the Sign Ordinance regardless of approval. I further certify that the proposed sign is authorized by the owner of the property and that I am authorized by the property owner to make this application. I understand

that no sign may be placed in public right of way. I understand that I must comply with all Building and Electrical Codes and that it is my responsibility to obtain all necessary permits.

	SIGN	Type (Façade, Pole, Monument, other)	Dimensions (Height, Length, Width)	Sqft (Measured in whole as rectangle)	Height of Sign (Measured from lot surface)		Column for Admin Certifying Approval
3					Top of Sign	Bottom of Sign	
	A	Wall	4-10'x 12'	58	208"	145"	CZ 2/10/2
00 A	В	road	5-10"x8'-1"	47			Face Change
ico B	C,	road	3-10"x 8-1"	31			Face Change
A QJA	E۱	road	5-10"x8-1"	47			Face Change
100B	F	nocid	3-10"x8-1"	31			Face Change
	G	pole	3'-1"x16'-1"	18.7			Face Change Face Change

-0

PC

-0

-20

Use table below to enter information regarding each sign for approval. Please use each letter to reference each sign rendering.

(G) Thuck entrance = face replacements (G) Thuck entrance = face replacements (H) Auto Exit = face replacements (I) High rise face replacements (J) face replacements (K) face replacements that no sign may be placed in public right of way. I understand that I must comply with all Building and Electrical Codes and that it is my responsibility to obtain all necessary permits.

Use table below to enter information regarding each sign for approval. Please use each letter to reference each sign rendering.

SIGN	Type (Façade, Pole, Monument, other)	Dimensions (Height, Length, Width)	Sqft (Measured in whole as rectangle)	Height of Sign (Measured from lot surface)		Column for Admin Certifying Approval
				Top of Sign	Bottom of Sign	
HE	pole	1'-10'x2'-10"	5			Face Change
1	highrise	8-3"x 27'	223	71'	63'	Face Chang
5	highige	6x6"	36	60	54	Face Change
C Nº	highne	ioxio	36	60	54	Face Change
	canopy	24"×6'2"	12	23'	19'	Face Change
1 ¢	canopy	24" X 74"	12	23'	19'	Face Change Face Change
Ý	canopy	24" × 74"	12	23'	19'	Face Change





