

Bryant Planning Commission Meeting

Boswell Municipal Complex - City Hall Court Room

210 SW 3rd Street

YouTube: https://www.youtube.com/c/bryantarkansas

Date: May 08, 2023 - **Time:** 6:00 PM

Call to Order

Approval of Minutes

1. Planning Commission Meeting Minutes 4/10/2023

Announcements

Director's Report

DRC Report

2. 2415 Raymar Road - Rezoning from R-2 to C-1

Rita Elder - Requesting Approval for Rezoning from R-2 to C-1 - NO RECOMMENDATION

3. Bryant Schools Admin - 1 Lot Subdivision

Minton Engineering - Requesting Approval for Commercial Subdivision Plat - RECOMMENDED APPROVAL

4. Cypress Valley Phase 2 - Modification from Code

 $Hope\ Consulting\ -\ Requesting\ Approval\ for\ Modification\ from\ Code\ on\ Sidewalk\ Placement\ within\ ROW\ -\ NO\ RECOMMENDATION$

5. Farr Subdivision - Johnswood Road

Hope Consulting - Requesting Plat Approval for Two Lot Subdivision - RECOMMENDED APPROVAL

6. 23478 I-30 - Custom Advertising - Alternative Signage Plan

 $Custom\ Advertising\ -\ Requesting\ Approval\ for\ Alternative\ Signage\ Plan\ -\ RECOMMENDED\ APPROVAL$

Public Hearing

7. 2415 Raymar Road - Rezoning from R-2 to C-1

Rita Elder - Requesting Approval for Rezoning from R-2 to C-1

- · 0719-PLT-01.pdf
- 0719-PROP-01.pdf
- 0719-APP-01.pdf
- 0719-MAP-01.pdf

Old Business

New Business

8. Bryant Schools Admin - 1 Lot Subdivision

Minton Engineering - Requesting Approval for Commercial Subdivision Plat

· 0676-PLT-01.pdf

9. Cypress Valley Phase 2 - Modification from Code

Hope Consulting - Requesting Approval for Modification from Code on Sidewalk Placement within ROW

- <u>0658-WVR-01.pdf</u>
- 0658-PLN-03.pdf

10. Farr Subdivision - Johnswood Road

Hope Consulting - Requesting Plat Approval for Two Lot Subdivision

• 0715-PLN-02.pdf

11. 23478 I-30 - Custom Advertising - Alternative Signage Plan

Custom Advertising - Requesting Approval for Alternative Signage Plan

- <u>0710-APP-02.pdf</u>
- 0710-APP-01.pdf

12. Coral Ridge Subdivision Lots 19-20 - Replat

Hope Consulting - Requesting Replat for lots 19-20

Adjournments

RAYMAR ROAD 330.54 P.O.B. #1-N89 10 04 E 157.90 N89 10 04 E 495 P.O.B. #2 NE CORNER 172.64 NE1/4 NE1/4. Nail in Road. Fnd. #4 Rebar SEC. 23, Fnd. R.R. Spike T-1-S. R-14-W. TRACT 2 TRACT 1 75.6 Dwelling NO N89 *10 '03 E 157.86 P.O.B. #3 TRACT 3 P.O.B. #4 157.85 \bigcirc N89 *10 '03 E 172.64' N89 '10'04"E Dwelling 80 TRACT \Box S shed 157.80 S89 '10'03"W \triangleleft TRACT \triangleleft N88 *39 49 E P.O.B. #6 140.00 TRACT 6 190.07 Fnd. 2" Pipe 588 *39 '49 "W m S88 '39 ' 49 " W End. #4 Rebar South Line NE 1/4, NE 1/4, Sec.23 1"=100 GRAPHIC SCALE

ORIGINAL DESCRIPTION TRACT 1

ALL THAT PART OF THE NORTHEAST QUARTER OF THE NORTHEAST QUARTER OF SECTION 23, TOWNSHIP 1 SOUTH, RANGE 14 WEST, SALINE COUNTY, ARKANSAS MORE FULLY DESCRIBED AS FOLLOWS:

COMMENCING AT THE NORTHEAST CORNER OF THE SAID NE1/4 NE1/4, AND RUN SOUTH 89 10 04" WEST, ALONG THE NORTH LINE THEREOF, FOR A DISTANCE OF 825.54 FEET, TO THE POINT OF BEGINNING PROPER:

THENCE NORTH 89 10 04" EAST, ALONG THE SAID NORTH LINE, FOR A DISTANCE OF 172.64 FEET, TO THE NORTHWEST CORNER OF THE PROPERTY DESCRIBED IN SALINE COUNTY MISC. BOOK 66 ON PAGE 87; THENCE SOUTH 00 00 055" WEST, ALONG THE WEST LINE THEREOF, FOR A DISTANCE OF 379.66 FEET; THENCE SOUTH 89 10 04" WEST, LEAVING THE SAID WEST LINE, FOR A DISTANCE OF 172.64 FEET, TO A POINT ON THE EAST LINE OF THE MEADOWLAKE PHASE 1 SUBDIVISION; THENCE NORTH 00 00 55" EAST, ALONG THE SAID EAST LINE OF THE SUBDIVISION, FOR A DISTANCE OF 379.66 FEET, TO THE POINT OF BEGINNING, CONTAINING 1.5 ACRES, MORE OR LESS.

LEGAL DESCRIPTION, MISC. BOOK 235, PAGE 421 TRACT 2

ALL THAT PART OF THE NORTHEAST QUARTER OF THE NORTHEAST QUARTER OF SECTION 23, TOWNSHIP 1 SOUTH, RANGE 14 WEST, SALINE COUNTY, ARKANSAS MORE FULLY DESCRIBED AS FOLLOWS:
BEGINNING AT A POINT ON THE NORTH LINE OF THE SAID NE1/4 NE1/4, THAT IS 495.0 FEET WEST OF THE NE CORNER THEREOF; THENCE SOUTH 275.6 FEET; THENCE WEST 157.9 FEET; THENCE NORTH 275.6 FEET TO A POINT ON THE NORTH LINE; THENCE EAST ALONG SAID NORTH LINE, 157.9 FEET TO THE POINT OF BEGINNING, CONTAINING 1.0 ACRES, MORE OR LESS.

ORIGINAL DESCRIPTION TRACT 3

ALL THAT PART OF THE NORTHEAST QUARTER OF THE NORTHEAST QUARTER
OF SECTION 23, TOWNSHIP 1 SOUTH, RANGE 14 WEST, SALINE COUNTY,
ARKANSAS MORE FULLY DESCRIBED AS FOLLOWS:
COMMENCING AT THE NORTHEAST CORNER OF THE SAID NE1/4 NE1/4, AND RUN
SOUTH 89 10 04" WEST, ALONG THE NORTH LINE THEREOF, FOR A DISTANCE OF
495.0 FEET. TO THE NORTHEAST CORNER OF THE PROPERTY DESCRIBED IN SALINE
COUNTY DEED BOOK 235 ON PAGE 421; THENCE SOUTH 00 0128" WEST, ALONG
THE EAST LINE THEREOF, FOR A DISTANCE OF 275.6 FEET, TO THE SOUTHEAST
CORNER OF THE PROPERTY DESCRIBED IN SALINE COUNTY MISC. BOOK 66 ON PAGE
87. AND BEING THE POINT OF BEGINNING PROPER;
THENCE SOUTH 00 01128" WEST, CONTINUING ALONG THE SAID EAST LINE,
OF THE PROPERTY DESCRIBED IN SALINE COUNTY DEED BOOK 235 ON PAGE 421,
FOR A DISTANCE OF 50.00 FEET; THENCE SOUTH 89 10 03" WEST, LEAVING THE
SAID EAST LINE, FOR A DISTANCE OF 157.85 FEET; THENCE NORTH 00 00 55"
EAST, FOR A DISTANCE OF 50.00 FEET, TO THE SOUTHWEST CORNER OF THE PROPERTY
DESCRIBED IN MISC. BOOK 66 ON PAGE 87; THENCE NORTH 89 10 03" EAST,
ALONG THE SOUTH LINE THEREOF, FOR A DISTANCE OF 157.86 FEET, TO THE POINT OF
BEGINNING, CONTAINING 0.18 ACRES, MORE OR LESS.

ORIGINAL DESCRIPTION TRACT 4

ALL THAT PART OF THE NORTHEAST QUARTER OF THE NORTHEAST QUARTER OF SECTION 23. TOWNSHIP 1 SOUTH, RANGE 14 WEST, SALINE COUNTY, ARKANSAS MORE FULLY DESCRIBED AS FOLLOWS:

COMMENCING AT THE NORTHEAST CORNER OF THE SAID NE1/4 NE1/4, AND RUN SOUTH 89°10'04" WEST, ALONG THE NORTH LINE THEREOF, FOR A DISTANCE OF 495.0 FEET, TO THE NORTHEAST CORNER OF THE PROPERTY DESCRIBED IN SALINE COUNTY DEED BOOK 295 ON PAGE 421; THENCE SOUTH 00°01'28" WEST, ALONG THE EAST LINE THEREOF, FOR A DISTANCE OF 325.6 FEET, TO THE POINT OF BEGINNING PROPER;

THENCE SOUTH 00°01'28" WEST, CONTINUING ALONG THE SAID EAST LINE, FOR A DISTANCE OF 276.00 FEET; THENCE SOUTH 89°10'03" WEST, LEAVING THE SAID EAST LINE, FOR A DISTANCE OF 157.80 FEET; THENCE NORTH 00°00'55" EAST, FOR A DISTANCE OF 157.85 FEET, TO THE POINT OF BEGINNING, CONTAINING 1.0 ACRES, MORE OR LESS.

ORIGINAL DESCRIPTION TRACT 5


ALL THAT PART OF THE NORTHEAST QUARTER OF THE NORTHEAST QUARTER
OF SECTION 23, TOWNSHIP 1 SOUTH, RANGE 14 WEST, SALINE COUNTY,
ARKANSAS MORE FULLY DESCRIBED AS FOLLOWS:
COMMENCING AT THE NORTHEAST CORNER OF THE SAID NE1/4 NE1/4, AND RUN
SOUTH 89 10 04 "WEST, ALONG THE NORTH LINE THEREOF, FOR A DISTANCE OF
495.0 FEET, TO THE NORTHEAST CORNER OF THE PROPERTY DESCRIBED IN SALINE
COUNTY DEED BOOK 235 ON PAGE 421; THENCE SOUTH 00 01 28 "WEST, ALONG
THE EAST LINE THEREOF, FOR A DISTANCE OF 601.6 FEET. TO THE POINT OF
BEGINNING PROPER:
THENCE SOUTH 00 01 28 "WEST, CONTINUING ALONG THE SAID EAST LINE,
FOR A DISTANCE OF 510.71 FEET; THENCE SOUTH 88 39 49 "WEST, LEAVING
THE SAID EAST LINE, FOR A DISTANCE OF 140.00 FEET; THENCE SOUTH 00 01 28 "WEST, FOR A DISTANCE OF 155.60 FEET, TO A POINT ON THE SOUTH LINE OF THE
PROPERTY DESCRIBED IN DEED BOOK 235 ON PAGE 421; THENCE SOUTH 8 399 49 "WEST, ALONG THE SAID SOUTH LINE, FOR A DISTANCE OF 190.07 FEET, TO THE
SOUTHWEST CORNER THEREOF; THENCE NORTH 00 00 55 EAST, ALONG THE WEST
LINE OF THE SAID PROPERTY DESCRIBED IN DEED BOOK 235 ON PAGE 421, FOR A
DISTANCE OF 891.14 FEET; THENCE NORTH 89 10 04 EAST, LEAVING THE SAID
WEST LINE, FOR A DISTANCE OF 172.64 FEET; THENCE SOUTH 00 00 55 WEST,
FOR A DISTANCE OF 276.00 FEET; THENCE NORTH 89 10 03 EAST, FOR A
DISTANCE OF 157.80 FEET, TO THE POINT OF BEGINNING, CONTAINING 3.09 ACRES,
MORE OR LESS.

ORIGINAL DESCRIPTION TRACT 6

ALL THAT PART OF THE NORTHEAST QUARTER OF THE NORTHEAST QUARTER OF SECTION 23, TOWNSHIP 1 SOUTH, RANGE 14 WEST, SALINE COUNTY, ARKANSAS MORE FULLY DESCRIBED AS FOLLOWS:

COMMENCING AT THE NORTHEAST CORNER OF THE SAID NE1/4 NE1/4. AND RUN SOUTH 89 '10' 04" WEST, ALONG THE NORTH LINE THEREOF, FOR A DISTANCE OF 495.0 FEET, TO THE NORTHEAST CORNER OF THE PROPERTY DESCRIBED IN SALINE COUNTY DEED BOOK 235 ON PAGE 421; THENCE SOUTH 00 '01'28" WEST, ALONG THE EAST LINE THEREOF, FOR A DISTANCE OF 1112.31 FEET, TO THE POINT OF BEGINNING PROPER;

THENCE SOUTH 00 '01'28" WEST, CONTINUING ALONG THE SAID EAST LINE, FOR A DISTANCE OF 155.60 FEET, TO THE SOUTHEAST CORNER OF THE SAID PEOPERTY DESCRIBED IN DEED BOOK 235 ON PAGE 421; THENCE SOUTH 88 '39' 49" WEST, ALONG THE SOUTH LINE THEREOF, FOR A DISTANCE OF 140.00 FEET; THENCE NORTH 00 '01'28" EAST, FOR A DISTANCE OF 155.60 FEET; THENCE NORTH 88 '39' 49" EAST, FOR A DISTANCE OF 155.60 FEET; THENCE NORTH 88 '39' 49" EAST, FOR A DISTANCE OF 155.60 FEET; THENCE NORTH 88 '39' 49" EAST, FOR A DISTANCE OF 155.60 FEET; THENCE NORTH 88 '39' 49" EAST, FOR A DISTANCE OF 155.60 FEET; THENCE NORTH 88 '39' 49" EAST, FOR A DISTANCE OF 155.60 FEET, TO THE POINT OF BEGINNING, CONTAINING 0.5 ACRES, MORE OR LESS.



THE BEARING SYSTEM IS BASED ON THE NORTH LINE OF THE NE1/4 NE1/4 AS DEFINED BY THIS SURVEY AND THE UNDECLINATED MAGNETIC COMPASS.

EGISTERE STATE OF ARKANSAS NO 1199 SIGNATURE TO SIGNATURE S

LEGEND

- OVERHEAD ELEC. LINE

O = SET RB W/CAP #1199.

A = CALC. PT., NO MONUMENT SET.

FENCE LINE · FOUND MONUMENT AS SHOWN.

I HEREBY CERTIFY THAT THE ABOVE PROPERTY DOES NOT LIE WITHIN THE 100 YEAR FLOOD PRONE AREA. SOURCE: FEMA MAP PANEL NO.

050191 0180 B. DATED: 11/17/82

FOR THE USE AND BENEFIT OF JOHN CHARLES MITCHELL REG. PROF. LAND SURVEYOR Fred A. Elders 1100 MILITARY ROAD SUBJECT PROPERTY ADDRESS: BENTON, ARKANSAS 72015 2501 Raymar Road PHONE (501) 776-2114 Alexander, Arkansas

200

100

(501) 776-1792

FAX

11/02/99 99-285 JOB NO 1"=100 SCALE 1S14W23-110 FILE BOUND./DIV TYPE

THIS IS TO CERTIFY THAT THE ABOVE PLAT REPRESENTS A SURVEY MADE BY ME OR UNDER
MY SUPERVISION AND THAT ALL CORNER MARKERS
HAVE BEEN SET IN ACCORDANCE WITH MONUMENTS
FOUND AND ACCEPTED IN THE AREA AND THAT THIS
PLAT CONFORMS TO THAT SURVEY. NO INDEPENDANT
SEARCH OR INVESTIGATION WAS MADE BY THE SURVEYOR REGARDING EASEMENTS, COVENANTS, ENCUMBRANCES, OR ANY OTHER FACTS WHICH AN ACCURATE TITLE SEARCH MAY DISCLOSE.

300

2415 Raymar Rd, Bryant, AR 72022 – More specifically described as followed.

Legal Description: MISC. BOOK 235, PAGE 421

TRACT 2


ALL THAT PART OF THE NORTHEAST QUARTER OF THE NORTHEAST QUARTER OF SECTION 23, TOWNSHIP 1 SOUTH, RANGE 14 WEST, SALINE COUNTY, ARKANSAS MORE FULLY DESCRIBED AS FOLLOWS:

BEGINNING AT A POINT ON THE NORTH LINE OF THE SAID NE 1/4 NE ¼, THAT IS 495.0 FEET WEST OF THE NE CORNER THEREOF; THENCE SOUTH 275.6 FEET; THENCE WEST 157.9 FEET; THENCE NORTH 275.6 FEET TO THE POINT OF BEGINNING, CONTAINING 1.0 ACRES, MORE OR LESS.

List of Owners within 300ft of Property

- Lillith Jones 840-05806-000, 3508 Meadowlake DR, Bryant, AR 72022
- Freddie D Gardner 840-05804-000, 3600 Meadowlake DR, Bryant, AR 72022
- Gunner Lee and Carmen Griffin 840-05801-000, 3612 Meadowlake DR, Bryant, AR 72022
- James Blake Holland 840-05802-000, 2608 Meadowlake DR, Bryant, AR 72022
- David M and Margueritte Christina Guarno 840-05803-000, 3604 Meadowlake DR, Bryant, AR 72022
- John B Sanchez 840-05805-000, 3512 Meadowlake DR, Bryant, AR 72022
- Judy A Davidson 840-05807-000, 3504 Meadowlake DR, Bryant, AR 72022
- Theresa Ann Keener 840-05885-210, 3609 Lacross Drive, Bryant, AR 72022
- Donna C Watkins 840-05885-214, 3513 Lacross Drive, Bryant, AR 72022
- Melissa L Crowley 840-05885-215, 3509 Lacross Drive, Bryant, AR 72022
- Jose Juarez-Guiterrez 840-05885-212, 3601 Lacross DR, Bryant, AR 72022
- Amber M Hill 840-05885-204, 3506 Lacross DR, Bryant, AR 72022
- Robin Wilson 840-05885-205, 3510 Lacross DR, Bryant, AR 72022

- James Jr and Toshiko Sibert 840-05885-208, 3612 Lacross DR, Bryant, AR 72022
- Brittany N Jackson 840-05885-226, 3604 Lacross DR, Bryant, AR 72022
- Carol A and John L Shelton 840-05885-207, 3518 Lacross DR, Bryant, AR 72022
- Nolan Robinson 840-05885-209, 3613 Lacross DR, Bryant, AR 72022
- Gerald F Perrier 840-05885-216 3505 Lacross DR, Bryant, AR 72022
- Joe W. and Karen C. Leopard 840-05885-206, 3514 Lacross DR, Bryant, AR 72022
- Esther R. Jones 840-05885-213, Property Address: 3517 Lacross DR, Bryant, AR 72022; Mailing Address: 3505 Meadowlake DR, Bryant, AR 72022,
- Venkata Sridhar and Uttharadevi Challa 840-05885-211, Property Address: 3605 Lacross DR, Bryant, AR, 72022; Mailing Address: 10121 Longbranch DR, McKinney, TX 75071
- The Spin-Off Inc. 840-11678-000, Mailing Address: 2311 Biscayne DR, STE 120, Little Rock, AR
 72227
- Bryant Crossing Development Inc. 840-02990-003, 2311 Biscayne DR, STE 120, Little Rock, AR
 72227
- Stag Industrial Holdings LLC 840-02990-001, Physical Address: Bryant Crossing Dr; Mailing Address: C/O Stag Bryant, One Federal ST. 23rd Floor, Boston, MA 02110
- Courtney Rockwell 840-05885-184, 3511 Longmeadow DR, Bryant, AR 72022
- Henri and Hillary Heaberlin 840-05885-183, 3515 Longmeadow DR, Bryant, AR 72022
- Peter H. and Margaret M. Thompson 840-05885-181, 3611 Longmeadow DR, Bryant, AR 72022
- Brandon Kalz 840-05885-182, 3519 Longmeadow DR, Bryant, AR 72022
- Michael Todd and Connie Sue Elder 840-13094-002, 2407 Raymar RD, Bryant, AR 72022
- Michael T and Connie S Elder 840-13094-000, Property Address: 2401 Raymar RD; Mailing Address: 2407 Raymar RD, Bryant, AR 72022



Rezoning Application

Applicants are advised to read the Amendments section of Bryant Zoning Code prior to completing and signing this form. The Zoning Code is available at www.cityofbryant.com under the Planning and Community Development tab.

Date: 4/11/23					
Applicant or Designee:	Property Owner (If different from Applicant):				
Name MARK Elder	Name				
Address 2419 RAYMAR Rd	Address 2501 RAYMAR Rd				
Phone 501-219.6337	Phone				
	Email Address				
Property Information: CIKAN 5.45 Fra	Email Address				
Address 2501 RAGIMAR R	√				
Parcel Number					
Existing Zoning Classification					
Requested Zoning Classification					
Legal Description (If Acreage or Metes and Bounds description, please attach in a legible typed format) ACRE HUMREHOUSE 40 K 60 CONCRETE Black					
Application Submission Checklist:					
 Letter stating request of zoning change from (Current Zoning) to (Requested Zoning) and to be placed on the Planning Commission Agenda 					
☐ Completed Rezoning Application					
 Rezoning Application Fee (\$40 fee for lot and black descriptions or \$125 for acreage or metes and bound descriptions) 					
☐ If someone other than the owner.	will be handling the zoning process, we will require				



Property Description

Part of the South ½ of the Northwest ¼ of Section 27, Township 1 South, Range 14 West, Saline County, Arkansas being more particularly described as follows;

Commencing at the Northwest corner of the Southeast 1/4 of the Northwest 1/4 of Section 27; thence South 02°43'12" East along the West line of said Southeast ¼ of the Northwest ¼, a distance of 261.21' feet the Point of Beginning; thence South 88°24'32" East, a distance of 417.88 feet to a point on the Westerly right-of-Way line of North Reynolds Road (Arkansas State Highway 183); thence along said Right-of-Way along a curve to the right having a radius of 1535.98 feet, an arc length of 272.34 and a chord which bears South 21°06'13" East 271.99 feet; thence North 88°52'06" West, a distance of 528.04 feet; thence South 02°22'14" West, a distance of 472.40 feet; thence North 88°54'55" West, a distance of 493.39 feet to the Southeast corner of Lot 2, Woodland Acres, Subdivision; thence North 01°11'43" East along the East line of said Lot 2, a distance of 137.86 feet to the Northeast corner of said Lot 2 being on the Southerly Right-of-Way line of Sheffield Drive (60' R/W); thence North 86°57'18" West along said Southerly Right-of-Way, a distance of 13.14 feet; thence North 88°40'59" West along said Southerly Right-of-Way a distance of 113.21 feet to a point on the Westerly Right-of-Way line of Woodland Drive, (60' R/W); thence North 02°11'37" East along said Right-of-Way, a distance of 59.96 feet to a point on the Northerly Right of Way line of Sheffield Drive being the Southwest corner of Lot 4, Woodland Acres, Subdivision; thence South 87°42'06" East along said Northerly Right-of-Way line, a distance of 112.94 feet to the Southeast corner of Lot 4, Woodland Acres, Subdivision; thence North 02°18'26" East along the Easterly line of said Lot 2, a distance of 145.02 feet; thence South 88°31'54" East, a distance of 370.33 feet; thence North 02°09'04" East, a distance of 350.23 feet; thence South 88°23'52" East, a distance of 142.70 feet; thence North 02°16'51" East, a distance of 39.70 feet to the Point of Beginning containing 7.985 acres, more or

CERTIFICATE OF SURVEYING ACCURACY:



I, ERIC HOLLOWAY, HEREBY CERTIFY THAT THIS PLAT CORRECTLY REPRESENTS A SURVEY AND ALL MONUMENTS SHOWN HEREON ACTUALLY EXIST AND THEIR LOCATION, SIZE, TYPE AND MATERIAL ARE CORRECTLY SHOWN.

MICHAEL JOHNSTON, REGISTERED LAND SURVEYOR NO. 1348 ARKANSAS

CERTIFICATE OF ENGINEERING ACCURACY:



I, JOSH MINTON, HEREBY CERTIFY THAT THIS PLAT CORRECTLY REPRESENTS A PLAT MADE BY ME, OR UNDER MY SUPERVISION. AND THAT ENGINEERING REQUIREMENTS OF THE CITY OF BRYANT SUBDIVISION RULES AND REGULATION HAVE BEEN COMPLIED WITH.

JOSH MINTON, REGISTERED PE NO. 12742 ARKANSAS

FOUND 3/8" REBAR —

FOUND 5/8" REBAR/CAP

NO2°11'37"E

SUB

112.94

113.21

SUB

CERTIFICATE OF FINAL PLAT APPROVAL:

PURSUANT TO THE CITY OF BRYANT SUBDIVISION RULES AND REGULATIONS. AND ALL OF THE CONDITIONS OF APPROVAL HAVING BEEN COMPLETED, THIS DOCUMENT IS HEREBY ACCEPTED, THIS CERTIFICATE IS HEREBY EXECUTED UNDER THE AUTHORITY OF SAID RULES AND REGULATIONS.

BRYANT PLANNING

CERTIFICATE OF OWNERS:

WE, THE UNDERSIGNED, OWNERS OF THE REAL ESTATE SHOWN AND DESCRIBED HEREIN, DO HEREBY CERTIFY THAT WE HAVE LAID OFF, PLATTED, AND SUBDIVIDED, AND DO HEREBY LAY OFF, PLAT AND SUBDIVIDE AND REAL ESTATE IN ACCORDANCE WITH THIS PLAT.

DATE OF EXECUTION BRYANT PUBLIC SCHOOLS

SOURCE OF TITLE: D.R.

INSTRUMENT NO. POINT OF ┌ BEGINNING SALINE COUNTY LIBRARY FOUND REBAR FOUND 5/8" REBAR FOUND 5/8" REBAR/CAP -S88°24'32"E 417.88' N88°49'37" W 81.70 FOUND REBAR 12B 49.82 _ N02°16'51"E 39.70' FOUND REBAR S88°23'52"E 142.70' ► FOUND REBAR/CAP 1573 *ASPHALT* CURVE DATA: RAD= 1535.98' ARC = 272.34' $CH \ L= \ 271.99'$ FOUND REBAR/CAP 1573 N88°52'06"W 528.04' → FOUND 3/4" PIPE FOUND 5/8" REBAR -FOUND 5/8" REBAR FOUND 5/8" REBAR — S88°31'54"E 370.33' SET REBAR 10' WATERLINE EASEMENT CL 10' WATERLINE LOT 4 WOODLAND - EASEMENT BK 123, PG 482 ACRESCL 20' SANITARY SEWER S87°42′06″E EASEMENT ENDS AT NORTH R/W OF SHEFFIELD DR. (OVERLAPS 10' WATERLINE EASEMENT) BK 123, PG 504 ► FOUND 5/8" REBAR FOUND REBAR CON MONUMENT SHEFFIELDDR (60' R/W)→ FOUND REBAR/CAP 13.14 N88°40'59" W CL 16.9' **∼** PERMANENT *EASEMENT* WOODLAND ACRES FOUND 5/8" REBAR N88°54'55" W 493.39' ► FOUND REBAR/CAP 1573

FOUND CPS NW COR

SEC 27

SE 1/4 NW 1/4

T-1-S, R-14-W



DATE: APRIL 4, 2023 PROJECT NO: 23001 DRAWN BY: REVISION:



April 28, 2023

Colton Leonard City of Bryant 210 Southwest Third St., Bryant, AR 72022

RE: Cypress Valley Phase 2

Dear Colton:

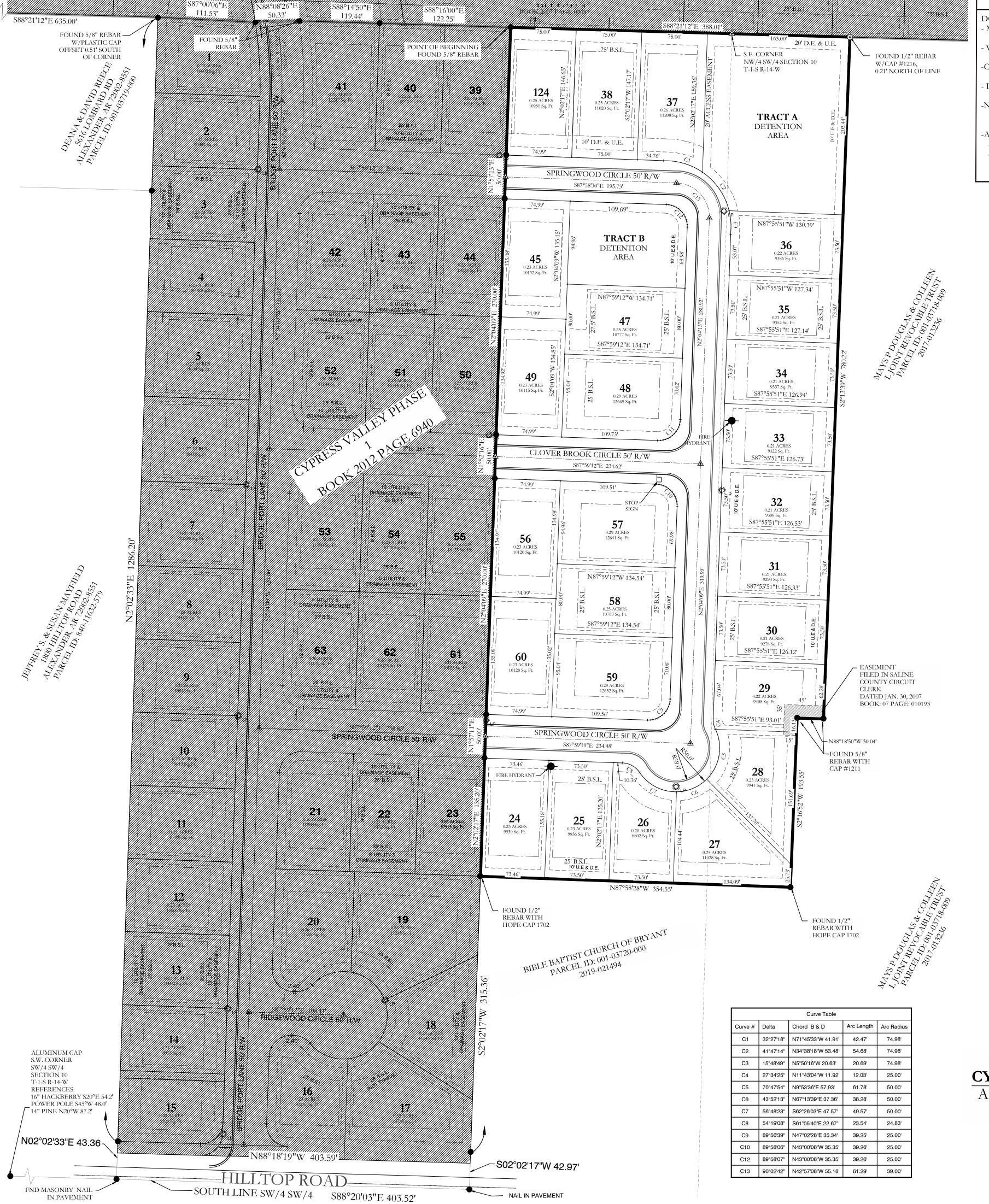
On behalf of the property owner, Hope Consulting is requesting the review and approval of this waiver. Phase 1 of Cypress Valley was built in 2011. The three streets that connect into Phase 2 all have sidewalks at the back of curb on both sides of the street. That is 6 connections to the sidewalk at the back of curb. The topography in phase 2 is especially difficult which would make the sidewalks being placed 11 feet off the curb very challenging. We propose to continue with the same sidewalk location as the subdivision was originally designed.

Thank you for your time and consideration.

Please feel free to contact me with any questions or concerns or if I can be of any further assistance.

Sincerely,

Jonathan Hope



FOUND 1/2" REBAR

- S88°21'12"E 25.00'

W/CAP #128

– POINT OF COMMENCEMENT

1/2" REBAR N78°51'49"E 14.43'

4.1' EAST OF PAVEMENT EDGE

FND 1/2" REBAR W/CAP

NW/4 SW/4 SECTION 10

POWER POLE S65°E 18.0'

S.W. CORNER

T-1-S R-14-W

REFERENCES:

NOTES

DOCUMENTS USED IN THE PREPARATION OF THIS SURVEY:

- MAGNOLIA VILLAGE PHASE 1 FINAL PLAT FILED ON FEB. 27, 2007, SALINE COUNTY

CIRCUIT CLERK, BOOK 07, PAGE 20887
- WARRANTY DEED, BOOK 10 PAGE 059270 FILED FOR RECORD ON JULY 10, 2010 SALINE

-CYPRESS VALLEY PHASE 1 FINAL PLAT FILED ON JANUARY 31, 2012, SALINE COUNTY CIRCUIT CLERK, BOOK 2012, PAGE 6940

DELTON BROWN SURVEY SIGNED ON JANUARY 23, 2004, FILED FOR RECORD ON MARCH 5, 2004, SALINE COUNTY CIRCUIT CLERK, BOOK 04, PAGE 18723
 NO OTHER DOCUMENTS WERE PROVIDED FOR, NOR ARE REFERENCED ON THIS

-AREAS AS SURVEYED -IN SW/4 SW/4 5.72 ACRES -IN SE/4 SW/4 2.78 ACRES

TYPICAL STREET CROSS SECTION

11'

14'

1.5" ACHM SURFACE COURSE

1.5" ACHM SURFACE COURSE

COMPACTED TO 98% MODIFIED PROCTOR

SUBGRADE COMPACTED TO 95% MODIFIED PROCTOR

SUBGRADE COMPACTED TO 95% MODIFIED PROCTOR

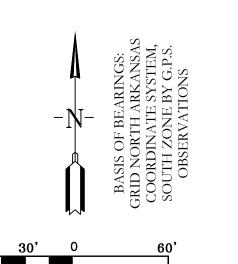
UNDERCUT 2' DEPTH WHERE DIRECTED

PART OF THE SE/4 SW/4 OF SECTION 10, TOWNSHIP 1 SOUTH, RANGE 14 WEST, IN SALINE COUNTY, ARKANSAS, MORE PARTICULARLY DESCRIBED AS FOLLOWS: COMMENCING AT THE SOUTHWEST CORNER OF THE NW/4 SW/4 OF SECTION 10, A FOUND 1/2" REBAR; THENCE S88°21'12"E 25.00 TO THE SOUTHWEST CORNER OF PHASE 1, MAGNOLIA VILLAGE, A FOUND 1/2" REBAR; THENCE AT PLATTED BEARING OF S88°21'12"E ALONG THE SOUTH BOUNDARY OF MAGNOLIA VILLAGE SUBDIVISION 635.00 FEET; THENCE S87°00'06"E 111.53 FEET TO A FOUND 5/8" REBAR; THENCE N88°08'26"E 50.33 FEET TO A FOUND 5/8" REBAR; THENCE S88°14'50"E 119.44 FEET TO A FOUND 5/8" REBAR; THENCE S88°16'00"E 122.25 FEET TO THE **POINT OF BEGINNING**, A FOUND 5/8" REBAR; THENCE S88°21'12"E 388.01 FEET ALONG SOUTH LINE OF MAGNOLIA VILLAGE PHASE 1 TO A SET 1/2" REBAR AND CAP; THENCE LEAVING THE SOUTH LINE OF MAGNOLIA VILLAGE PHASE 1 S2°13'39"W 780.22 FEET TO A FOUND 5/8" REBAR WITH CAP #1211, THENCE N88°18'50"W 30.04 FEET TO A FOUND #5 REBAR WITH CAP #1211, THENCE S02°16'52"W 193.55 FEET TO A FOUND #5 REBAR WITH CAP #1702, THENCE N87°58'28"W 354.55 FEET TO THE EAST BOUNDARY OF CYPRESS VALLEY PHASE 1; THENCE N02°02'17"E 135.20 FEET ALONG THE EAST BOUNDARY OF CYPRESS VALLEY PHASE 1; CONTINUING ALONG SAID BOUNDARY N01°57′11″E 50.00 FEET; N02°04'09"E 270.00 FEET; N01°52'16"E 50.00 FEET; N02°04'09"E 270.00 FEET; N01°57'13"E 50.00 FEET; N02°02'17"E 146.17 FEET TO THE SOUTH LINE OF MAGNOLIA VILLAGE PHASE 1, A FOUND #4 REBAR WITH HOPE CAP #1702 AND THE POINT OF BEGINNING. CONTAINING AN AREA OF 8.5 ACRES.

NOTE:

1. TRACT A & TRACT B WILL BE UTILIZED AS A DETENTION BASIN, DRAINAGE AND UTILITY EASEMENTS MAINTAINED BY THE PROPERTY OWNERS ASSOCIATION.









FINAL PLAT

CYPRESS VALLEY SUBDIVISION PHASE 2

A SUBDIVISION IN THE CITY OF BRYANT,

SALINE COUNTY, ARKANSAS

(P) - Plat/Deed



VICINITY MAP:

Name: Kennedy Development, LLC
Address: 1229 Hot Springs Hwy

OWNER

MAPLE DR

LOCATION

Name: Kennedy Development, LLC
Address: 1229 Hot Springs Hwy

Benton, AR 72089

CERTIFICATE OF OWNER:

Benton, AR 72089

We, the undersigned, owners of the real estate shown and described herein do hereby certify that we have laid off, platted and subdivided, and do hereby lay off, plat and subdivide said real estate in accordance with the within plat.

Date of Execution Name:

Source of Title: 2021-010792

CERTIFICATE OF SURVEYING ACCURACY:

I, Jonathan L. Hope, hereby certify that this plat correctly represents a survey and a plan made by me or under my supervision; that all monuments shown hereon actually exist and their location, size, type and material are correctly shown; and that all interior lot lines have been adjusted to "as built conditions" and are accurately described on the plat and identified on the ground in terms of length and direction of the property side as required in accord with the City of Bryant Subdivision Regulation Ordinance.

Date of Execution

Jonathan L. Hope Registered Professional Land Surveyor No. 1762 Arkansas

CERTIFICATE OF FINAL ENGINEERING ACCURACY

I, Kazi Islam, hereby certify that this plat correctly represents a plat made by me, and that the engineering requirements of the City of Bryant Subdivision Rules and Regulations have been followed.

Date of Execution

Kazi Islam Registered Professional Engineer, No. 20876

CERTIFICATE OF FINAL APPROVAL

Pursuant to the City of Bryant Subdivision Rules and Regulations, this document was given approval by the Bryant Planning Commission at a meeting held _______, 20 _____. All of the document is hereby accepted, and this certificate executed under the authority of said rules and regulations.

Date of Execution

CONING: PROPOSED R-2

Rick Jordan, Bryant Planning Commission

PROPERTY SPECIFICATIONS:

OWNER: KENNEDY DEVELOPMENT LLC
1229 HOT SPRINGS HWY
BENTON, AR 72015

DEVELOPER/: KENNEDY DEVELOPMENT LLC

DEVELOPER/: KENNEDY DEVELOPMENT LLC
SUBDIVIDER 1229 HOT SPRINGS HWY
BENTON, AR 72015

ENGINEERS: HOPE CONSULTING INC.
129 N. MAIN STREET

129 N. MAIN STREET'
BENTON, AR 72015

NAME OF SUBDIVISION: CYPRESS VALLEY PHASE 2

SOURCE OF TITLE: DEED BOOK 2021, PAGE 10792

UTILITY & DRAINAGE EASEMENTS FRONT-10' OR AS SHOWN REAR - 5' OR AS SHOWN SIDE - 5' OR AS SHOWN

SOURCE OF WATER: CITY OF BRYANT

SOURCE OF SEWER: CITY OF BRYANT SOURCE OF ELECTRIC: ENTERGY

SOURCE OF GAS: CENTERPOINT

BUILDING SETBACKS:

By affixing my seal and signature, I Jonathan L. Hope, Arkansas PLS No, 1762, hereby certify that this drawing correctly depicts a survey compiled by me or under my direct supervision.

NOTE: This survey was based on legal descriptions and title work furnished by others and does not represent a title search.

No portion of the property described hereon lies within the 100 year floodplain, according to the Flood Insurance Rate Map, panel # _05125C0240E ___, Dated: 06/05/2020 ____.



129 N. Main Street, Benton, Arkansas 72015 PH. (501)315-2626 FAX (501) 315-0024 www.hopeconsulting.com

FOR USE AND BENEFIT OF:
KENNEDY DEVELOPMENT, LLC

FINAL PLAT

CYPRESS VALLEY SUBDIVISION PHASE 2
A SUBDIVISION IN THE CITY OF BRYANT, SALINE COUNTY, ARKANSAS

PROPERTY SPECIFIC NOTES:

ANTHONY FARR, BOBBIE FARR, AND KRISTIE FARR PHYSICAL ADDRESS 2009 JOHNSWOOD ROAD, BRYANT, ARKANSAS 72022 COUNTY PARCEL TAX ID: 840-13190-001; 840-13193-00

GENERAL SURVEY DISCLAIMERS:

ALL DIMENSIONS LISTED ARE AS MEASURED BY THIS SURVEYOR UNLESS OTHERWISE NOTED. FOR RECORD DIMENSIONS SEE DOCUMENTS OF RECORD

OWNERSHIP INFORMATION, IF SHOWN, IS DISPLAYED AS PUBLISHED BY THE LOCAL COUNTY TAX ASSESSOR AND IS LISTED FOR REFERENCE ONLY. NO STATEMENTS OF OWNERSHIP, RIGHTS, OR INTERESTS ARE MADE

SW CORNER NW ¼ SE ¼ SECTION 23, T-1-S, R-14-W

CERTIFICATE OF OWNER:

Source of Tile:

We, the undersigned, owners of the real estate shown and described herein do hereby certify that we have caused to be laid off, platted and subdivided, and to hereby lay off, plat and subdivide said real estate in accordance with the plat.

Date of Execution ___

DOCUMENT #2010-64297

Date of Execution

CERTIFICATE OF FINAL PLAT APPROVAL:

hereby executed under the authority of said rules and regulations.

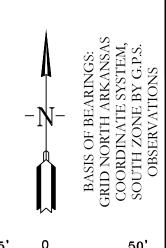
Pursuant to the Saline County Subdivision Rules and Regulations, and all of the conditions

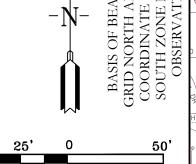
of approval having been completed, this document is hereby accepted. This certificate is

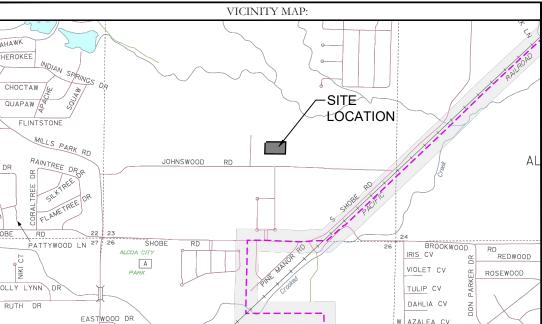
Bryant Planning Commissioner

TAX ID# 840-13189-000 1907 JOHNSWOOD BRYANT, ARKANSAS S3° 15' 06"W 45.87'-N86° 53' 22"W 359.59' FOUND ¾" REBAR√ N86° 54' 34"W 299.73' FOUND ½" REBAR 270.95 FOUND %" REBAR-FND. ½" REBAR (PS 1807 S88°27'28"E 85 00' 85.00' FND. ½" REBAR (PS 1807) 25' BUILDING LIN 0.41 AC 25' BUILDING LINE FND. ½" REBAR 10.06' 10' U.E. (PS 1807) 74.00' 10' U.E. ∽FND.½" REBAR ∽FND. ½" REBAR P.O.B. P.O.B. LOT 1 LOT 2 FOUND ½" REBAR ON APPARENT R/W FOUND ½" REBAR ON APPARENT R/W FOUND ½" REBAR ON APPARENT R/W S86°43'52"E 501.89' JOHNSWOOD ROAD FOUND 1"X2" IRON ROD

(APPARENT 50' R/W







PARENT TRACT RECORD DESCRIPTION: SALINE COUNTY DEED BOOK 2010, PAGE 64297

ALL THAT PART OF THE W1/2 OF THE NW1/4 SE1/4, SECTION 23, TOWNSHIP 1 SOUTH, RANGE 14 WEST, SALINE COUNTY, ARKANSAS, MORE FULLY DESCRIBE AS FOLLOWS: ,BEGINNING AT A POINT THAT IS 367.3 FEET EAST AND 209 FEET NORTH OF THE SOUTHWEST CORNER OF SAID W 1/4 NW1/4 SE 1/4 AND RUN THENCE WEST 85 FEET; THENCE NORTH 210 FEET; THENCE EAST 85 FEET; THENCE SOUTH 210 FEET TO THE POINT OF BEGINNING

ALL THAT PART OF THE WEST HALF OF THE NORTHWEST QUARTER OF SOUTHEAST QUARTER, SECTION 23, TOWNSHIP 1 SOUTH, RANGE 14 WEST, SALINE COUNTY, ARKANSAS, MORE FULLY DESCRIBED AS FOLLOWS:

BEGINNING AT A POINT THAT IS 367.3 FEET EAST AND 209 FEET NORTH OF THE SOUTHWEST CORNER OF SAID WEST HALF OF NORTHWEST QUARTER OF SOUTHEAST QUARTER AND RUN THENCE EAST 210 FEET; THENCE NORTH 210 FEET; THENCE WEST 210 FEET; THENCE SOUTH 210 FEET TO THE POINT OF BEGINNING.

ALSO AN EASEMENT FOR ROAD PURPOSES OVER AND ACROSS THE FOLLOWING DESCRIBED PROPERTY, TO-WIT: A PART OF THE WEST ONE-FOURTH OF THE NORTHWEST QUARTER OF THE SOUTHEAST QUARTER, SECTION 23, TOWNSHIP 1 SOUTH, RANGE 14 WEST, SALINE COUNTY, ARKANSAS, DESCRIBED AS FOLLOWS: BEGINNING AT A POINT ON THE SOUTH LINE OF SAID WEST HALF OF NORTHWEST QUARTER OF SOUTHEAST QUARTER THAT IS 293.3 FEET EAST OF THE SOUTHWEST CORNER THEREOF; RUN THENCE NORTH 209 FEET; THENCE EAST 74 FEET; THENCE NORTH 25 FEET; THENCE WEST 99 FEET; THENCE SOUTH 234 FEET TO SOUTH LINE THEREOF; THENCE EAST 25 FEET TO THE POINT OF BEGINNING.

AS SURVEYED DESCRIPTIONS

A PART OF THE WEST 1/2, NORTHWEST 1/4, SOUTHEAST 1/4 OF SECTION 23, TOWNSHIP 1 SOUTH, RANGE 14 WEST, SALINE COUNTY, ARKANSAS, MORE PARTICULARLY DESCRIBED AS

COMMENCING AT A 1X2 IRON AT THE SOUTHWEST CORNER OF SAID NW1/4, SE1/4 OF SECTION 23; THENCE S86°43'52"E A DISTANCE OF 501.89 FEET TO A POINT; THENCE N01°31'44"E A DISTANCE OF 204.65 FEET TO A 1/2" REBAR; THENCE N88°27'28"W A DISTANCE OF 10.06 FEET TO A 1/2" REBAR & CAP (PS 1664) AND THE POINT OF BEGINNING; THENCE N 88°27'28" W A DISTANCE OF 125.00 FEET TO A 1/2" REBAR & CAP (PS 1664); THENCE N 01°31'08" E A DISTANCE OF 210.00 FEET TO A 1/2" REBAR & CAP (PS 1665); THENCE S 88°27'28" E A DISTANCE OF 125.00 FEET TO A 1/2" REBAR & CAP (PS 1664); THENCE S 01°31'08" W A DISTANCE OF 210.00 FEET TO THE POINT OF BEGINNING; CONTAINING 26,250.00 SQUARE FEET, OR 0.603 ACRES, MORE OR LESS.

A PART OF THE WEST 1/2, NORTHWEST 1/4, SOUTHEAST 1/4 OF SECTION 23, TOWNSHIP 1 SOUTH, RANGE 14 WEST, SALINE COUNTY, ARKANSAS, MORE PARTICULARLY DESCRIBED AS

COMMENCING AT A 1x2 IRON AT THE SOUTHWEST CORNER OF SAID NW1/4, SE1/4 OF SECTION 23; THENCE S86°43'52"E A DISTANCE OF 501.89 FEET TO A POINT; THENCE N01°31'44"E A DISTANCE OF 204.65 FEET TO A 1/2" REBAR; THENCE N88°27'28"W A DISTANCE OF 10.06 FEET TO A 1/2" REBAR & CAP (PS 1664) AND THE POINT OF BEGINNING; THENCE N 01°31'08" E A DISTANCE OF 210.00 FEET TO A POINT; THENCE S 88°27'28" E A DISTANCE OF 85.00 FEET TO A FND. 1/2" REBAR (PS 1807); THENCE S 01°31'08" W A DISTANCE OF 210.00 FEET TO A FND. 1/2" REBAR (PS 1807); THENCE N 88°27'28" W A DISTANCE OF 85.00 FEET TO THE POINT OF BEGINNING; CONTAINING 17,850.00 SQUARE FEET, OR 0.410 ACRES, MORE OR LESS.

By affixing my seal and signature, I Corbitt Shoffner, Arkansas PLS No, 1664, hereby certify that this drawing correctly depicts a survey compiled by me or under my direct supervision. NOTE: This survey was based on legal descriptions and title work

furnished by others and does not represent a title search.

No portion of the property described hereon lies within the 100 year floodplain, according to the Flood Insurance Rate Map, panel # 05125C0380D , Dated: 6/19/2012



117 S. Market Street, Benton, Arkansas 72015 PH. (501)315-2626 FAX (501) 315-0024 www.hopeconsulting.com

FOR USE AND BENEFIT OF: BOBBIE FARR

FARR SUBDIVISION A SUBDIVISION TO THE CITY OF BRYANT, SALINE COUNTY, ARKANSAS.

DATE:	04/05/2023	C.A.D.	BY:	JPA	YNE	DRA	WING NUN	MBER:	
REVISED:		CHECKE	CHECKED BY:				23-0320 (17-049)		
SHEET:		SCALE:	SCALE: 1"=50'				J-002(J (17-0 -3)	
500	01S	14W	0	23	240)	62	1807	



▲ - Computed point Found monument • Set ½" Rebar

(M)- Measured

(P) - Plat/Deed

ORIGINAL SIGNATURE ON FILE

HOPE

CONSULTING, INC.

RKANS

City of Bryant

In reference to our sign located at 23478 I-30. The sign there now is 10'x40' We are asking the city to allow us a variance to be 10'x30' 300 sq ft. It is our position the allowed 200 sq ft is simply to small for a effective highway sign. We are competing with the signs around us that are much larger than that. The sign located at Ashley next door is 400' sq ft.

We also have a side street running along the side of our property and would ask that square footage be figured with both frontage road and side road in mind.

Thank you,

Jimmy Parker

Custom Advertising Of Arkansas



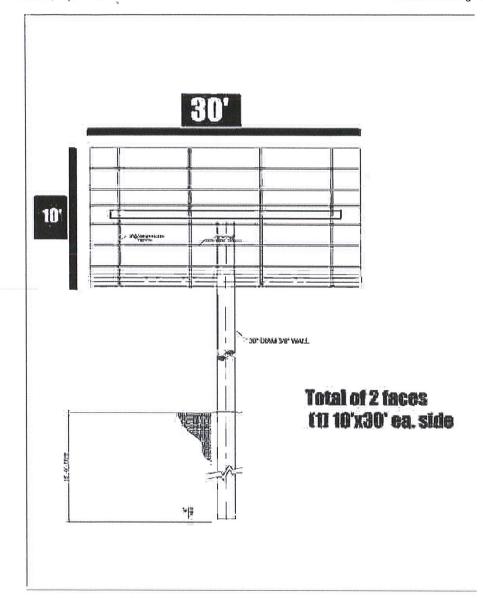
SIGN PERMIT APPLICATION

Applicants are advised to read the Sign Ordinance prior to completing and signing this form.

The Sign Ordinance is available at www.cityofbryant.com under the Planning and Community

Development tab.

Developing	siit tab.
Date: 3/26/23	Note: Electrical Permits may be Required, Please contact the Community Development Office for more information.
Sign Co. or Sign Owner	Property Owner
Name CUSTOM Advertising Address 23138 7-30 City, State, Zip Bryant. AR 72022	Name Billy Smith Address 23478 7-30 City, State, Zip Bryant AR 72022
Phone 501. 847-1000	Phone 501 847-1000
Email Address 5: mmy tacker 650 gmail.com	Email Address BK Smith B ATT. Ne
GENERAL INFORMATION	
Name of Business CUS Tom Advectisi	19
Address/Location of sign 23478 ∓ 30	
Zoning Classification <u>C3</u>	
Please use following page to provide details on the provided on this application, a Site Plan showing pla property is required to be submitted. Renderings of required to be submitted with the application. A thi collected at the time of permit issuance. According to special sign permit request shall be one hundred dol required by Sign Administrator.	cement of sign(s) and any existing sign(s) on the the sign(s) showing the correct dimensions is also rty-five dollar (\$35) per sign payment will be to the Sign Ordinance a fee for and sign variance or
READ CAREFULLY BEFORE SIGNING , do hereby certify and correct. I folly understand that the terms of the Sign Ordinance regar authorized by the owner of the property and that I am authorized	dless of approval. I further certify that the proposed sign is



23478 I-30

Request to Make Sign Compliant