

## **Bryant Board of Zoning Adjustment Meeting**

Boswell Municipal Complex - City Hall Court Room

210 SW 3rd Street

YouTube: <a href="https://www.youtube.com/c/bryantarkansas">https://www.youtube.com/c/bryantarkansas</a>

Date: February 13, 2023 - Time: 6:00 PM

#### Call to Order

### **Approval of Minutes**

- 1. BZA Meeting Minutes 01/09/2023
  - Bryant Board of Zoning and Adjustment Meeting 01-09-2023.pdf

#### **Announcements**

#### **Old Business**

#### **New Business**

2. Coral Ridge - Lot 18 - Setback Variance

Hope Consulting - Requesting Approval for Variance to reduce rear setback to 20ft

- · 0648-APP-01.pdf
- 0648-APP-03.pdf
- 3. Coral Ridge Lot 24 Setback Variance

Hope Consulting - Requesting Approval for Variance to reduce rear setback to 10ft

- 0648-APP-04.pdf
- <u>0648-APP-02.pdf</u>

## Adjournments



#### **Bryant Board of Zoning and Adjustment Meeting Minutes**

Monday, January 9<sup>th</sup>, 2023 6:00 p.m. Boswell Municipal Complex-City Hall Courtroom

#### **Agenda**

#### **CALL TO ORDER**

- Chairman Rick Johnson calls the meeting to order.
- Commissioners Present: Burgess, Edwards, Arey, Johnson, Hooten, Statton
- Commissioners Absent: Penfield

#### **APPROVAL OF MINUTES**

Motion to approve minutes for Bryant Board of Zoning and Adjustment Meeting on October 11, 2021 made by Commissioner Statton and Seconded by Commissioner Arey. Voice Vote. 6 yays and 0 nays. Penfield Absent

#### **PUBLIC HEARING**

#### 1. 2501 Daisy Cove – Variance on Rear Setback

Scott Lucas – Requesting Approval for Variance on rear setback for lot

After Brief discussion on the variance requested. The following spoke in regards to the variance.

Brady Ring - 2502 Daisy Cove - For Variance, believes it will look good and help home values.

Chairman Johnson called for a roll call vote to approve. 6 yays, 0 nays. Penfield absent.

#### **ADJOURNMENT**

Commissioner Bu	urgess made motion to adjourn,	Seconded by Commissioner	Edwards.	Voice Vote,	6 yays,	0 nays
Penfield Absent.	Meeting was adjourned.					

 Chairman Rick Johnson	Date
 Secretary Tracy Picanco	Date



December 21, 2022

City of Bryant Board of Zoning Adjustments 210 Southwest Third St., Bryant, AR 72022

Dear Board Members,

We would like to request a variance for Lot 18, Coral Ridge Subdivision in Bryant, on behalf of the owner Oltman's Development, Inc. We would like to request that the front setback be reduced to 12' and the rear setback be reduce to 20'.

Thank you for your consideration in this matter.

Sincerely.

Jonathan Hope



# **Variance Application**

Applicants are advised to read the Board of Adjustment and Variances section of Bryant Zoning Code prior to completing and signing this form. The Zoning Code is available at <a href="https://www.citvofbryant.com">www.citvofbryant.com</a> under the Planning and Community Development tab.

Date: 12 21 22	
Applicant or Designee:	Project Location:
Name JONATHAN HOPE	Property Address LOT 18 CORAL RIDGE DE
Address 129 N. MAIN ST., BENTON	BRYANT, AR.
Phone 501-315-2626	Parcel Number LOT 18
Email Address: TONATHAN @ HOPE CONSC	Zoning Classification R-Z
Property Owner (If different from Applicant):	
Name OLTMAN'S DEVELOPM	ENT, INC.
Phone	•
Address 1930 N. REYNOLDS RI	D. UNIT IP, BRMANT
Email Address TEREMIAH, OLTMA	, .
Additional Information:	
Legal Description (Attach description if necessary	)
LOT 18, CORAL RID	GE, ASUBDIVISION IN THE
	SALINE COUNTY, ARKANSAS
,	
Description of Variance Request (Attach any nece	essary drawings or images)
REDUCTION OF FRE	ONT SETBACK TO 12' AND
THE REAR SETBAC	K TO ZO'
Proposed Use of Property R-2	

## **Application Checklist**

#### **Requirements for Submission**

Letter Stating Request and outlining the variance that is requested
Completed Variance Application
Submit Variance Application Fee (\$40.00 for Lot and Block Description, \$125.00 for Metes and Bounds descriptions)
Submit Copy of completed Public Notice
Publication: Public Notice shall be published at least one (1) time fifteen (15) days prio to the public hearing at which the variance will be heard. Once published please provide a proof of publication to the Community Development office.
Posting of Property: The city shall provide a sign to post on the property involved for the fifteen (15) consecutive days leading up to Public hearing. One (1) sign is required for every two hundred (200) feet of street frontage.
<ul> <li>Submit eight (8) Copies of the Site Plan showing:</li> <li>Specific area(s) on site requesting Variance</li> <li>Location, Size of buildings and use of land or improvements</li> <li>Location and arrangement of driveways and parking. Ingress/Egress</li> <li>Existing topography and proposed grading</li> <li>Proposed and existing landscaping</li> <li>Scale, North Arrow, Vicinity Map</li> </ul>

Once the application has been filed, the material will be reviewed to make sure all the required information is provided. The applicant will be notified if additional information is required. The application will be placed on the agenda for application acceptance.

Note: that this is not an exhaustive guideline regarding the Board of Adjustment. Additional information is available in the Bryant Zoning Ordinance.

## **NOTICE OF PUBLIC HEARING**

A public hearing will be held on Monday,	at 6:00 P.M.
at the Bryant City Office Complex, 210 Southwest 3 <sup>rd</sup> Street, City of Bryant, S	Saline
County, for the purpose of public comment on a variance request at the site	of
	(address).
A legal description of this property can be obtained by contacting the Bryant	t Department
of Community Development.	

Rick Johnson Chairman Board of Zoning Adjustment City of Bryant

This notice is to be run in the legal notices section of the Saline Courier no less than 15 days prior to the public hearing.



22-LOT18RE Drawing No.

- Measured

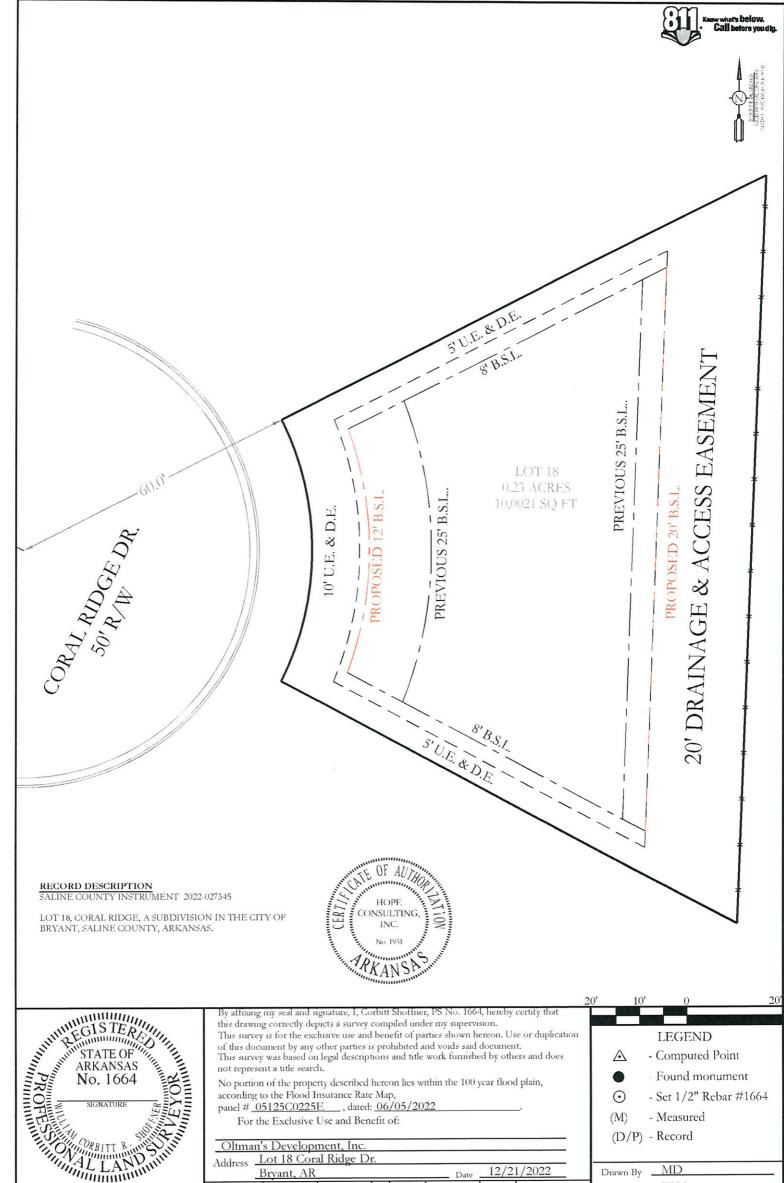
MD

WCS

(D/P) - Record

(M)

Drawn By



ORIGINAL SIGNATURE ON FILE

For the Exclusive Use and Benefit of:

Date

62

1664

130

Oltman's Development, Inc. Lot 18 Coral Ridge Dr

Bryant, AR

01S



22-LOT18RE Drawing No.

- Measured

MD

WCS

(D/P) - Record

(M)

Drawn By

Checked By .

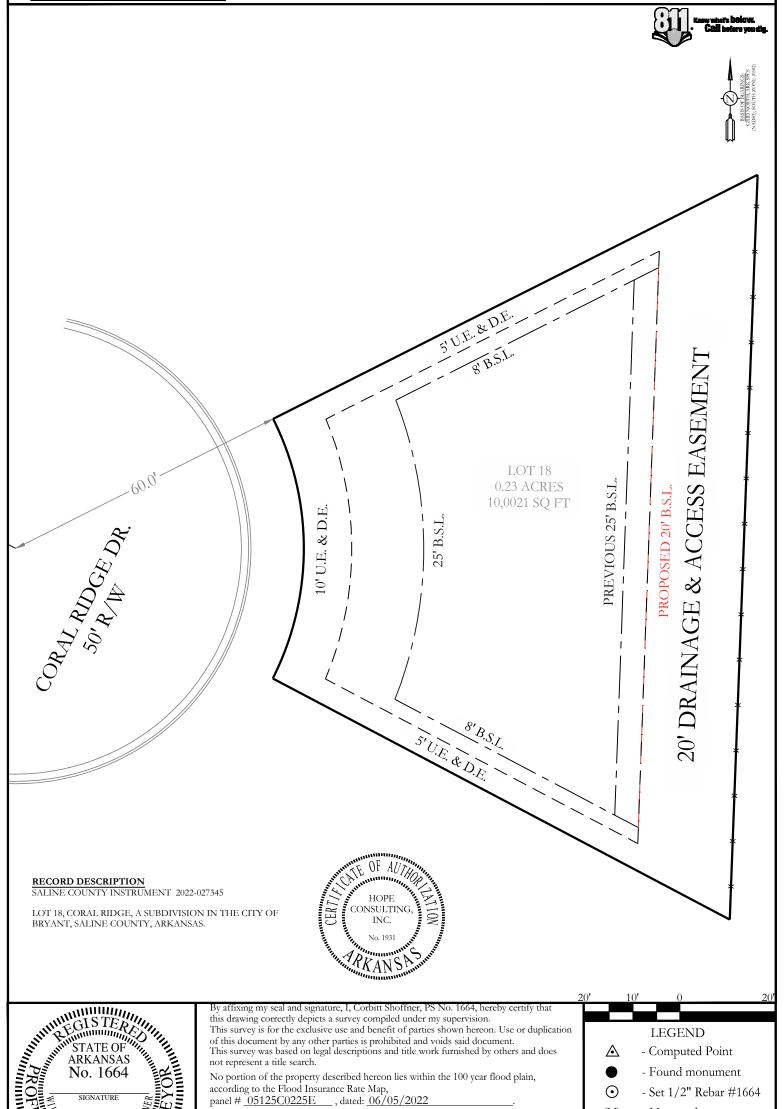
12/21/2022

1664

62

Date

130



Address

For the Exclusive Use and Benefit of:

14W

0

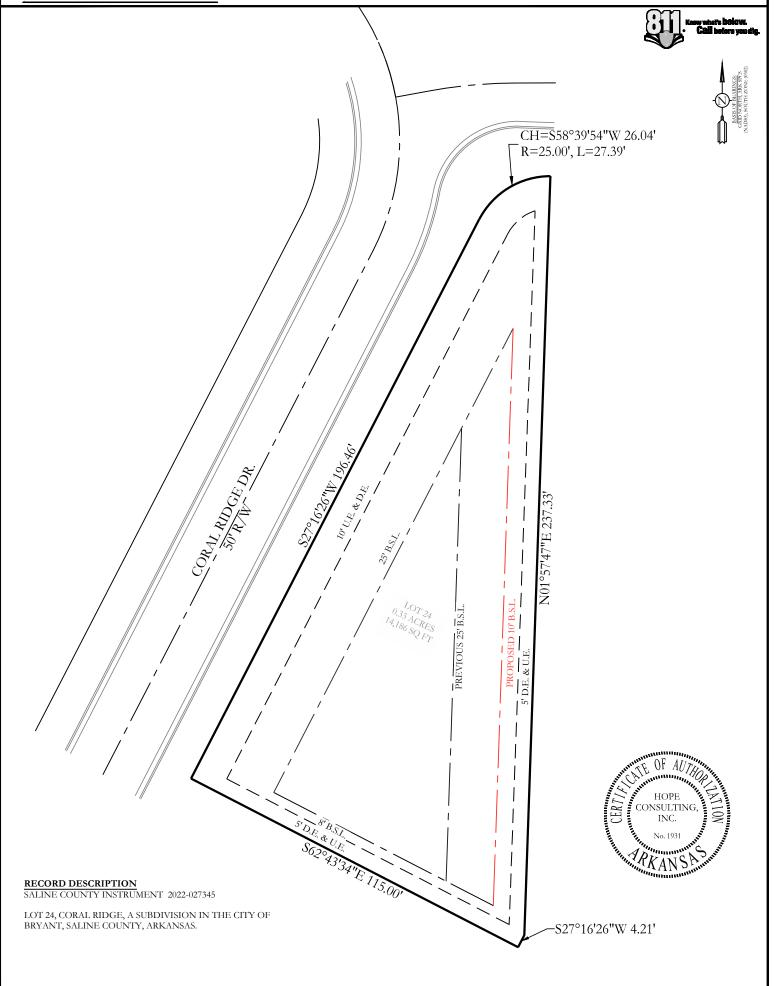
Oltman's Development, Inc. Lot 18 Coral Ridge Dr


Bryant, AR

01S



22-LOT24RE Drawing No.





By affixing my seal and signature, I, Corbitt Shoffner, PS No. 1664, hereby certify that this drawing correctly depicts a survey compiled under my supervision. This survey is for the exclusive use and benefit of parties shown hereon. Use or duplication of this document by any other parties is prohibited and voids said document. This survey was based on legal descriptions and title work furnished by others and does not represent a title search.

No portion of the property described hereon lies within the 100 year flood plain, according to the Flood Insurance Rate Map, panel #  $\underline{05125C0225E}$  , dated:  $\underline{06/05/2022}$ 

For the Exclusive Use and Benefit of:

Oltman	's Develop	nent, Inc	•			
Address =	Lot 24 Cora	al Ridge I	Or.			
114412000	Bryant, AR			D	ate 12/2	1/2022
500	01S	14W	0 07	130	62	1664

L	ЕC	žΕ	N	U	

- Computed Point

- Found monument

• - Set 1/2" Rebar #1664

- Measured (M)

(D/P) - Record

Drawn By MD WCS Checked By .



December 21, 2022

City of Bryant Board of Zoning Adjustments 210 Southwest Third St., Bryant, AR 72022

Dear Board Members,

We would like to request a variance for Lot 24, Coral Ridge Subdivision in Bryant, on behalf of the owner Oltman's Development, Inc. We would like to request that the front setback be reduced to 15' and the rear setback be reduce to 10'.

Thank you for your consideration in this matter.

Jonathan Hope

Sincerely,



# **Variance Application**

Applicants are advised to read the Board of Adjustment and Variances section of Bryant Zoning Code prior to completing and signing this form. The Zoning Code is available at <a href="https://www.cityofbryant.com">www.cityofbryant.com</a> under the Planning and Community Development tab.

Date: 12/21/22	
Applicant or Designee:	Project Location:
Name JONATHAN HOPE  Address 129 N. MAIN, BENTON  Phone 501-315-2626  Email Address: TONATHAN@ HOPE CON SUL	Property Address LOT 24 CORAL RIDGE DR  BRYANT, AR,  Parcel Number LOT 24  TJONING Classification R-2
Property Owner (If different from Applicant)	:
PhoneAddress 1930 N. REYNOLDS RD Email Address JEREMIAH, OLTMAN.	· UNIT. IP, BOWAUT
Additional Information:	
	DGE, A SURDIVISION IN THE INE COUNTY, ARKANSAS
Description of Variance Request (Attach any nece REPUCTION OF THE THE REAR SETBALK	FRONT SETBACK TO 15' AND
Proposed Use of Property $R-Z$	

## **NOTICE OF PUBLIC HEARING**

A public hearing will be held on Mond	lay,	at 6:00 P.M.
at the Bryant City Office Complex, 21	0 Southwest 3 <sup>-c</sup> Street, City of Bryant,	Saline
County, for the purpose of public com	nment on a variance request at the site	e of
		(address).
A legal description of this property ca	n be obtained by contacting the Bryar	nt Department
of Community Development.		
	Rick Johnson Chairman Board of Zoning Adjustmen City of Bryant	ŧt

This notice is to be run in the legal notices section of the Saline Courier no less than 15 days prior to the public hearing.

## **Application Checklist**

#### Requirements for Submission

	Letter Stating Request and outlining the variance that is requested
	Completed Variance Application
	Submit Variance Application Fee (\$40.00 for Lot and Block Description, \$125.00 for Metes and Bounds descriptions)
Ц	Submit Copy of completed Public Notice
	Publication: Public Notice shall be published at least one (1) time fifteen (15) days prior to the public hearing at which the variance will be heard. Once published please provide a proof of publication to the Community Development office.
	Posting of Property: The city shall provide a sign to post on the property involved for the fifteen (15) consecutive days leading up to Public hearing. One (1) sign is required for every two hundred (200) feet of street frontage.
U	<ul> <li>Submit eight (8) Copies of the Site Plan showing:</li> <li>Specific area(s) on site requesting Variance</li> <li>Location, Size of buildings and use of land or improvements</li> <li>Location and arrangement of driveways and parking. Ingress/Egress</li> <li>Existing topography and proposed grading</li> <li>Proposed and existing landscaping</li> </ul>

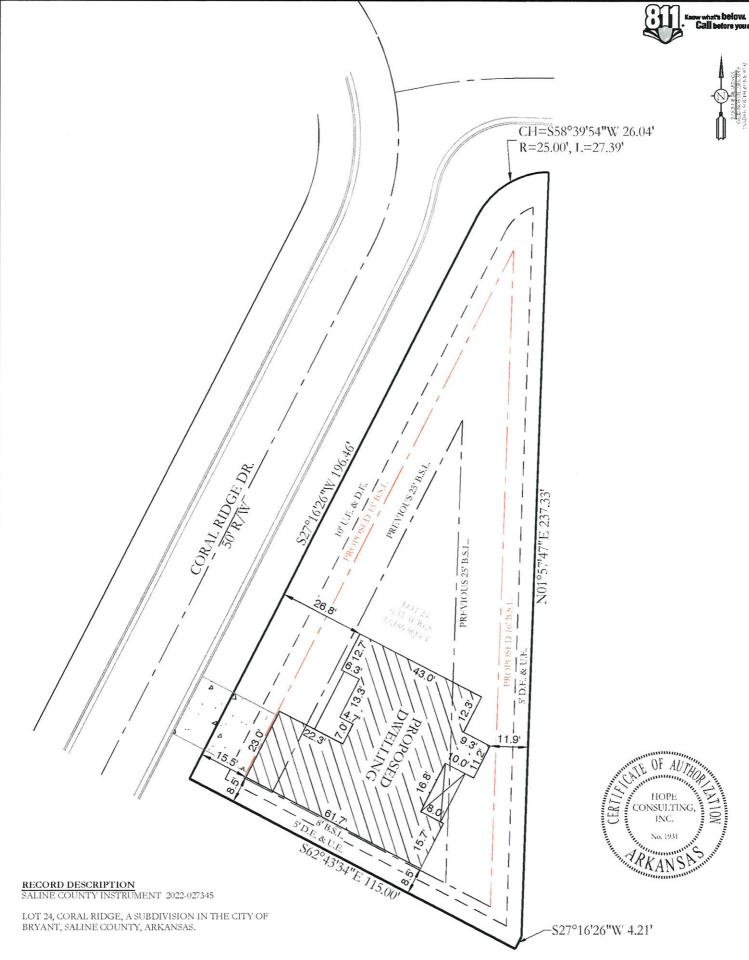
Once the application has been filed, the material will be reviewed to make sure all the required information is provided. The applicant will be notified if additional information is required. The application will be placed on the agenda for application acceptance.


• Scale, North Arrow, Vicinity Map

Note: that this is not an exhaustive guideline regarding the Board of Adjustment. Additional information is available in the Bryant Zoning Ordinance.



22-LOT24RE Drawing No.





By affixing my seal and signature, I, Corbitt Shoffner, PS No. 1664, hereby certify that this drawing correctly depicts a survey compiled under my supervision. This survey is for the exclusive use and benefit of parties shown hereon. Use or duplication of this document by any other parties is prohibited and voids said document. This survey was based on legal descriptions and title work furnished by others and does not represent a title search.

No portion of the property described hereon lies within the 100 year flood plain, according to the Flood Insurance Rate Map, panel # 05125C0225E , dated: 06/05/2022

For the Exclusive Use and Benefit of:

Oltman	's Develop	ment, Inc.					
Address -	Lot 24 Cor Bryant, AR	al Ridge I				12/21	1/2022
500	01S	14W/	Tol	07	Date	62	1664

**LEGEND** 

- Computed Point  $\triangle$ 

Found monument

 $\odot$ - Set 1/2" Rebar #1664

- Measured (M) (D/P) - Record

MD Drawn By \_ WCS Checked By